NOTICE!!

These documents have been scanned!

Do not place un-scanned documents beneath this notice!

Do not remove this notice from this file!

GPO Jacket No. 560-102 Print Order 61540 Rise Business Services, LLC Job=AZ15 7/9/2019



Box Number= AZ15151



Claim Begin-End: AMC448626-AMC448712

1 Initial Receipt



United States Department of the Interior Bureau of Land Management

Receipt

DIV OF LANDS, MINRLS & ENERGY ONE N CENTRAL AVE PHOENIX, AZ 85004 -4427 Phone: 602-417-9200

No:

4066356

Transaction #: 4178082
Date of Transaction: 01/16/2018

CUSTOMER:

GOLDEN KEYS EXPLORATION LLC
PO BOX 1243
COTTONWOOD,AZ 86326-1243 US

JAN 19 2018

LINE #	QTY	DESCRIPTION	REMARKS	UNIT PRICE	TOTAL
1	87.00	LOCATABLE MINERALS / MINING CLAIMS-NEW,UNADJUD, ONE OR MORE AUTH NOS / NEW MINING CLAIMS MAINTENANCE FEE CASES: AMC448626/\$155.00, AMC448627/\$155.00, AMC448628/\$155.00, AMC448631/\$155.00, AMC448630/\$155.00, AMC448631/\$155.00, AMC448632/\$155.00, AMC448633/\$155.00, AMC448633/\$155.00, AMC448634/\$155.00, AMC448637/\$155.00, AMC448636/\$155.00, AMC448637/\$155.00, AMC448638/\$155.00, AMC448639/\$155.00, AMC448640/\$155.00, AMC448641/\$155.00, AMC448642/\$155.00, AMC448643/\$155.00, AMC448644/\$155.00, AMC448647/\$155.00, AMC448648/\$155.00, AMC448649/\$155.00, AMC448648/\$155.00, AMC448651/\$155.00, AMC448650/\$155.00, AMC448651/\$155.00, AMC448654/\$155.00, AMC448657/\$155.00, AMC448656/\$155.00, AMC448657/\$155.00, AMC448666/\$155.00, AMC448667/\$155.00, AMC448668/\$155.00, AMC448667/\$155.00, AMC448666/\$155.00, AMC448667/\$155.00, AMC448666/\$155.00, AMC448667/\$155.00, AMC448677/\$155.00, AMC448677/\$155.00, AMC448677/\$155.00, AMC448677/\$155.00, AMC448677/\$155.00, AMC448677/\$155.00, AMC448677/\$155.00, AMC448678/\$155.00, AMC448677/\$155.00, AMC448677/\$155.00, AMC448678/\$155.00, AMC448677/\$155.00, AMC448678/\$155.00, AMC448677/\$155.00, AMC448678/\$155.00, AMC448677/\$155.00, AMC448678/\$155.00, AMC448677/\$155.00, AMC448678/\$155.00, AMC448679/\$155.00, AMC448678/\$155.00, AMC448679/\$155.00, AMC448678/\$155.00, AMC448679/\$155.00, AMC448678/\$155.00, AMC448679/\$155.00, AMC448679/\$155.00, AMC448678/\$155.00, AMC448679/\$155.00, AMC448680/\$155.00, AMC448681/\$155.00, AMC448680/\$155.00, AMC448681/\$155.00, AMC448680/\$155.00, AMC448681/\$155.00, AMC448680/\$155.00, AMC448681/\$155.00, AMC448680/\$155.00, AMC448681/\$155.00, AMC448680/\$155.00, AMC448681/\$155.00, AMC448680/\$155.			13485.00

	AMC448682/\$155.00, AMC448683/\$155.00,			
	AMC448684/\$155.00, AMC448685/\$155.00, AMC448686/\$155.00, AMC448687/\$155.00,			
	AMC448688/\$155.00, AMC448689/\$155.00,			
	AMC448690/\$155.00, AMC448691/\$155.00,	21		
	AMC448692/\$155.00, AMC448693/\$155.00,			3
	AMC448694/\$155.00, AMC448695/\$155.00,			
	AMC448696/\$155.00, AMC448697/\$155.00,			0
	AMC448698/\$155.00, AMC448699/\$155.00,			
	AMC448700/\$155.00, AMC448701/\$155.00,			
	AMC448702/\$155.00, AMC448703/\$155.00,			
	AMC448704/\$155.00, AMC448705/\$155.00,			
	AMC448706/\$155.00, AMC448707/\$155.00,			
	AMC448708/\$155.00, AMC448709/\$155.00,			-
	AMC448710/\$155.00, AMC448711/\$155.00,			
-	AMC448712/\$155.00			
	LOCATABLE MINERALS / MINING CLAIMS-			
	NEW,UNADJUD, ONE OR MORE AUTH NOS /			
	NEW MINING CLAIMS LOCATION FEE			
	CASES: AMC448626/\$37.00, AMC448627/\$37.00,			
	AMC448628/\$37.00, AMC448629/\$37.00,			
	AMC448630/\$37.00, AMC448631/\$37.00,			
	AMC448632/\$37.00, AMC448633/\$37.00,			
	AMC448634/\$37.00, AMC448635/\$37.00,			
	AMC448636/\$37.00, AMC448637/\$37.00,			
	AMC448638/\$37.00, AMC448639/\$37.00,			
	AMC448640/\$37.00, AMC448641/\$37.00, AMC448642/\$37.00, AMC448643/\$37.00,			
	AMC448644/\$37.00, AMC448645/\$37.00,			A .
	AMC448646/\$37.00, AMC448647/\$37.00,			
	AMC448648/\$37.00, AMC448649/\$37.00,			
	AMC448650/\$37.00, AMC448651/\$37.00,			
2	87.00 AMC448652/\$37.00, AMC448653/\$37.00,		- n/a -	3219.00
2	AMC448654/\$37.00, AMC448655/\$37.00,		- 11/a -	3217.00
	AMC448656/\$37.00, AMC448657/\$37.00,			
	AMC448658/\$37.00, AMC448659/\$37.00,			
	AMC448660/\$37.00, AMC448661/\$37.00,	,	2	
	AMC448662/\$37.00, AMC448663/\$37.00,			
	AMC448664/\$37.00, AMC448665/\$37.00,			
	AMC448666/\$37.00, AMC448667/\$37.00,			
	AMC448668/\$37.00, AMC448669/\$37.00,			
	AMC448670/\$37.00, AMC448671/\$37.00,			
	AMC448672/\$37.00, AMC448673/\$37.00,			
	AMC448674/\$37.00, AMC448675/\$37.00,			
	AMC448676/\$37.00, AMC448677/\$37.00,			1 - 12
	AMC448678/\$37.00, AMC448679/\$37.00,			
	AMC448680/\$37.00, AMC448681/\$37.00,			
	AMC448682/\$37.00, AMC448683/\$37.00, AMC448684/\$37.00, AMC448685/\$37.00,			
	AMC448686/\$37.00, AMC448687/\$37.00,			
.11	$\parallel \mu $	II	П	II J

	AMC448688/\$37.00, AMC448689/\$37.00, AMC448690/\$37.00, AMC448691/\$37.00, AMC448692/\$37.00, AMC448693/\$37.00, AMC448694/\$37.00, AMC448695/\$37.00, AMC448696/\$37.00, AMC448697/\$37.00, AMC448698/\$37.00, AMC448699/\$37.00, AMC448700/\$37.00, AMC448701/\$37.00, AMC448702/\$37.00, AMC448703/\$37.00, AMC448704/\$37.00, AMC448705/\$37.00, AMC448706/\$37.00, AMC448707/\$37.00, AMC448708/\$37.00, AMC448709/\$37.00, AMC448710/\$37.00, AMC448711/\$37.00, AMC448710/\$37.00, AMC448711/\$37.00, AMC448712/\$37.00		
3 87.00	LOCATABLE MINERALS / MINING CLAIMS-NEW, UNADJUD, ONE OR MORE AUTH NOS / NEW MINING CLAIM PROCESSING FEE CASES: AMC448626/\$20.00, AMC448627/\$20.00, AMC448628/\$20.00, AMC448631/\$20.00, AMC448630/\$20.00, AMC448631/\$20.00, AMC448632/\$20.00, AMC448633/\$20.00, AMC448636/\$20.00, AMC448637/\$20.00, AMC448636/\$20.00, AMC448637/\$20.00, AMC448638/\$20.00, AMC448639/\$20.00, AMC448640/\$20.00, AMC448641/\$20.00, AMC448641/\$20.00, AMC448644/\$20.00, AMC448645/\$20.00, AMC448645/\$20.00, AMC448648/\$20.00, AMC448647/\$20.00, AMC448648/\$20.00, AMC448649/\$20.00, AMC448649/\$20.00, AMC448648/\$20.00, AMC448651/\$20.00, AMC448650/\$20.00, AMC448651/\$20.00, AMC448650/\$20.00, AMC448657/\$20.00, AMC448659/\$20.00, AMC448659/\$20.00, AMC448661/\$20.00, AMC448660/\$20.00, AMC448661/\$20.00, AMC448666/\$20.00, AMC448667/\$20.00, AMC448668/\$20.00, AMC448667/\$20.00, AMC448671/\$20.00, AMC448678/\$20.00, AMC448677/\$20.00, AMC448678/\$20.00, AMC448679/\$20.00, AMC448678/\$20.00, AMC448679/\$20.00, AMC448687/\$20.00, AMC448678/\$20.00, AMC448678/\$20.00, AMC448678/\$20.00, AMC448687/\$20.00, AMC448687/\$20.00, AMC448687/\$20.00, AMC448688/\$20.00, AMC448687/\$20.00, AMC448689/\$20.00, AMC448688/\$20.00, AMC448689/\$20.00, AMC448688/\$20.00, AMC448689/\$20.00, AMC448688/\$20.00, AMC448689/\$20.00, AMC448688/\$20.00, AMC448689/\$20.00, AMC448688/\$20.00, AMC448689/\$20.00, AMC448699/\$20.00, AMC448699/\$20.00, AMC448699/\$20.00, AMC448699/\$20.00, AMC448699/\$20.00, AMC448699	- n/a -	1740.00

	TOTAL:	\$18,44	
 AMC448712/\$20.00			
AMC448710/\$20.00, AMC448711/\$20.00,		v.	
AMC448708/\$20.00, AMC448709/\$20.00,			
AMC448706/\$20.00, AMC448707/\$20.00,			
AMC448704/\$20.00, AMC448705/\$20.00,			
AMC448702/\$20.00, AMC448703/\$20.00,		· .	
AMC448700/\$20.00, AMC448701/\$20.00,			
AMC448698/\$20.00, AMC448699/\$20.00,			
AMC448696/\$20.00, AMC448697/\$20.00,			
AMC448694/\$20.00, AMC448695/\$20.00,			

PAYMENT INFORMATION						
1	AMOUNT:	18444.00	POSTMARKED:	N/A		
	TYPE:	CHECK	RECEIVED:	01/16/2018		
	CHECK NO:	: 320				
	NAME:	MCKAY MINERAL EXPLORATION				
		1338 E 5875 S				
		SOUTH OGDEN UT 84405 US				

REMARKS	

This receipt was generated by the automated BLM Collections and Billing System and is a paper representation of a portion of the official electronic record contained therein.

NOTICE!!

These documents have been scanned!

Do not place un-scanned documents beneath this notice!

Do not remove this notice from this file!

GPO Jacket No. 560-102 Print Order 61540 Rise Business Services, LLC Job=AZ15 7/9/2019



Box Number = AZ15151



Claim Begin-End: AMC448626-AMC448712

2 Correspondence



NO DOCUMENTS FOUND

NO DOCUMENTS FOUND NO DOCUMENTS FOUND

NOTICE!!

These documents have been scanned!

Do not place un-scanned documents beneath this notice!

Do not remove this notice from this file!

GPO Jacket No. 560-102 Print Order 61540 Rise Business Services, LLC Job=AZ15 7/9/2019



Box Number= AZ15151



Claim Begin-End: AMC448626-AMC448712

3 Transfers

NO DOCUMENTS FOUND

NO DOCUMENTS FOUND NO DOCUMENTS FOUND

NOTICE!!

These documents have been scanned!

Do not place un-scanned documents beneath this notice!

Do not remove this notice from this file!

GPO Jacket No. 560-102 Print Order 61540 Rise Business Services, LLC Job=AZ15 7/9/2019



Box Number = AZ15151



Claim Begin-End: AMC448626-AMC448712

4 Annual Filings



Quarles & Brady LLP

One South Church Avenue **Suite 1700** Tucson, Arizona 85701-1621 520.770.8700 Fax 520.623.2418 www.quarles.com

Attorneys at Law in Chicago Indianapolis Madison Milwaukee Naples Phoenix Scottsdale Tampa Tucson Washington, D.C.

Writer's Direct Dial: 520-770-8708 E-Mail: tiffany.morris@guarles.com

August 6, 2018

VIA OVERNIGHT COURIER

Bureau of Land Management Arizona State Office Attention: Information Access Center One North Central Avenue, Suite 800 Phoenix, Arizona 85004-4427

PHOENIX. ARIZONA

RE: Payment of Claim Maintenance Fees for Golden Keys Exploration, LLC

Dear Ladies and Gentlemen:

Delivered herewith is a check in the amount of \$32,240 as payment of the claim maintenance fees pursuant to 30 U.S.C. § 28f(a), as adjusted by 30 U.S.C. § 28j(c) and implemented by notice in the 74 Federal Register 30959-62 (June 29, 2009) and as amended by the Consolidated Appropriations Act 2012, Pub. L. No. 112-74, 125 Stat 786 (2011). The owners are paying a maintenance fee of \$155.00 per claim for the assessment year beginning September 1, 2018. Also enclosed is a copy of the Certification of Payment of Maintenance Fee in Lieu of Affidavit of Annual Assessment Work to be recorded with the Mohave County Recorder's Office.

Please return a date-stamped copy of this letter and the affidavit along with the receipt for payment to this office.

Thank you for your assistance and please feel free to contact me with any questions or concerns.

Sincerely,

Tiffany N. Morris Legal Specialist

Enclosures OB\165636.00003\52865547.1

4333345

When Recorded Mail To:

Marian C. LaLonde, Esq. QUARLES & BRADY, LLP 1 S. Church Avenue, Suite 1700 Tucson, Arizona 85701

CAPTION HEADING: Certification of Payment of Maintenance Fee In Lieu of Affidavit of Annual Assessment Work

BLM AZ STATE OFFICE

CERTIFICATION OF PAYMENT OF MAINTENANCE FEE IN LIEU OF AFFIDAVIT OF ANNUAL ASSESSMENT WORK

STATE OF ARIZONA)) ss.
County of Pima	
Marian C. LaLonde,	being first duly sworn, deposes and says that:
company, the owner of the u"Claims"), the location notice	ent for Golden Keys Exploration LLC, an Arizona limited liability unpatented mining claims situated in Mohave County, Arizona (the ces of which are of record in said county, and in the records of the Bureau of Land Management under the file numbers indicated in the
implemented by notice in 74 Consolidated Appropriations paid a maintenance fee of \$	the 30 U.S.C. § 28f(a), as adjusted by 30 U.S.C. § 28j(c) and a Federal Register 30959-62 (June 29, 2009) and as amended by the Act 2012, Pub. L. No. 112-74, 125 Stat. 786 (2011), the owner has \$155.00 per claim for the assessment year beginning September 1, lieu of an affidavit of performance of annual assessment work or
3. The name and prepared are Golden Keys E. NOT AN ADDRESS CHAN	d address of the owners of <u>all</u> claims for which this Certificate is xploration LLC, P.O. Box 1243, Cottonwood, AZ 86326. THIS IS GE.
4. The Claims ar therein.	re held and claimed by the owner for the valuable mineral contained
DATED this Uth de	ay of August, 2018.
	Marian C. LaLonde
Sworn and subscribe LaLonde, Agent for Golden F	d to before me this 10 day of August, 2018, by Marian C. Keys Exploration LLC.
	Notary Public PHOENIX, ARIZO RECEIVED RECEIVED

QB\165636.00003\52849271.1



AUG 1 4 2010

73

Golden Keys Exploration LLC Unpatented Mining Claims

The following unpatented lode and placer mining claims are located and recorded in Mohave County, Arizona in Sections 22, 23, 25, 26, 27, 34, 35 and 36, Township 14 North, Range 11 West, of the G&SR Meridian:

BLM Serial Number	Claim Name	Location Date	County Records Number	Recording Date
AMC440325	GK 1	10/05/2016	2016047738	10/21/2016
AMC440326	GK 2	10/05/2016	2016047739	10/21/2016
AMC440327	GK 3	10/05/2016	2016047740	10/21/2016
AMC440328	GK 4	10/05/2016	2016047741	10/21/2016
AMC440329	GK 5	10/05/2016	2016047742	10/21/2016
AMC440330	GK 6	10/05/2016	2016047743	10/21/2016
AMC440331	GK 7	10/05/2016	2016047744	10/21/2016
AMC440332	GK 8	10/05/2016	2016047745	10/21/2016
AMC440333	GK 9	10/05/2016	2016047746	10/21/2016
AMC440334	GK 10	10/05/2016	2016047747	10/21/2016
AMC440335	GK 11	10/05/2016	2016047748	10/21/2016
AMC440336	GK 12	10/05/2016	2016047749	10/21/2016
AMC440337	GK 13	10/05/2016	2016047750	10/21/2016
AMC440338	GK 14	10/05/2016	2016047751	10/21/2016
/AMC440339	/GK 15	10/05/2016	2016047752	10/21/2016
AMC440340	GK 16	10/05/2016	2016047753	10/21/2016
AMC440341	GK 17	10/05/2016	2016047754	10/21/2016
AMC440342	GK 18	10/05/2016	2016047755	10/21/2016
AMC440343	GK 19	10/05/2016	2016047756	10/21/2016
AMC440344	GK 20	10/05/2016	2016047757	10/21/2016
AMC440345	GK 21	10/05/2016	2016047758	10/21/2016
AMC440346	GK 22.	10/05/2016	2016047759	10/21/2016
AMC440347	GK 23	10/06/2016	2016047760	10/21/2016
AMC440348	GK 24	10/06/2016	2016047761	10/21/2016
AMC440349	GK 25	10/06/2016	2016047762	子 10 1/2016
AMC440350	GK 26	10/06/2016	2016047763	m 10=21/2016,
AMC440351	GK 27	10/06/2016	2016047764	10/21/2016
AMC440352	GK 28	10/06/2016		D 10721/2016
AMC440353	GK 29	10/06/2016	2016047766	10/21/2016
AMC440354 4	GK 30	10/06/2016	2016047767	9 10/21/2016 > 10/21/2016

BLM Serial Number	Claim Name	Location Date	County Records Number	Recording Date
AMC440355	GK 31	10/06/2016	2016047768	10/21/2016
AMC440356	GK 32	10/06/2016	2016047769	10/21/2016
AMC440357	GK 33	10/06/2016	2016047770	10/21/2016
AMC440358	GK 34	10/04/2016	2016047771	10/21/2016
AMC443321	GK 35	04/01/2017	2017015536	04/01/2017
	Amended	01/08/2018	2018000844	01/08/2018
AMC443320	GK 36	04/01/2017	2017015540	04/01/2017
	Amended	01/08/2018	2018000845	01/08/2018
AMC443319	GK 37	04/01/2017	2017015541	04/01/2017
	Amended	01/08/2018	2018000846	01/08/2018
AMC443318	GK 38	04/01/2017	2017015537	04/01/2017
	Amended	01/08/2018	2018000847	01/08/2018
AMC443317	GK 39	04/01/2017	2017015538	04/01/2017
	Amended	01/08/2018	2018000848	01/08/2018
AMC443316	GK·40	04/01/2017	2017015539	04/01/2017
	Amended	01/08/2018	2018000849	01/08/2018
AMC443315	GK 41	04/01/2017	2017015542	04/01/2017
	Amended	01/08/2018	2018000850	01/08/2018
AMC443314	GK 42	04/01/2017	2017015543	04/01/2017
	Amended	01/08/2018	2018000851	01/08/2018
AMC440365	OSM 1	10/04/2016	2016047731	10/21/2016
AMC440366	OSMP 1 ¹	10/04/2016	2016047730	10/21/2016
AMC445846	GK 43	09/18/2017	2017045199	09/20/2017
AMC445847	GK 44	09/19/2017	2017045200	09/20/2017
AMC445848	GK 45	09/19/2017	2017045201	09/20/2017
AMC445849	GK 46	09/19/2017	2017045202	09/20/2017
AMC445850	GK 47	09/19/2017	2017045203	09/20/2017
AMC445851	GK 48	09/19/2017	2017045204	09/20/2017
AMC445852	GK 49	09/19/2017	2017045205	09/20/2017
AMC445853	GK 50	09/19/2017	2017045206	09/20/2017
AMC445854	GK 51	09/19/2017	2017045207	09/20/2017
AMC445855	GK 52	09/19/2017	2017045208	⊋9/2€2017
AMC445856	GK 53	09/19/2017	2017045209	A9/20/2017
AMC445857	GK 54	09/19/2017	2017045210	209/2072017
AMC445858	GK 55	09/19/2017	2017045211	×99/2 67 20172

Placer mining claim

4

QB\165636.00003\52849271.1

BLM Serial Number	Claim Name	Location Date	County Records Number	Recording Date
AMC445859	GK 56	09/19/2017	2017045212	09/20/2017
AMC445860	GK 57	09/19/2017	2017045213	09/20/2017
AMC445861	GK 58	09/19/2017	2017045214	09/20/2017
AMC445862	GK 59	09/19/2017	2017045215	09/20/2017
AMC445863	GK 60	09/19/2017	2017045216	09/20/2017
AMC445864	GK 61	09/19/2017	2017045217	09/20/2017
AMC445865	GK 62	09/19/2017	2017045218	09/20/2017
AMC445866	GK 63	09/18/2017	2017045219	09/20/2017
AMC445867	GK 64	09/18/2017	2017045220	09/20/2017
AMC445868	GK 65	09/18/2017	2017045221	09/20/2017
AMC445869	GK 66	09/18/2017	2017045222	09/20/2017
AMC445870	GK 67	09/18/2017	2017045223	09/20/2017
AMC445871	GK: 68	09/18/2017	2017045224	09/20/2017
	Amended	05/21/2018	2018025844	05/22/2018
AMC445872	GK 69	09/18/2017	2017045225	09/20/2017
	Amended	05/21/2018	2018025845	05/22/2018
AMC445873	GK:70	09/18/2017	2017045226	09/20/2017
	Amended	05/21/2018	2018025846	05/22/2018
AMC445874	GK 71	09/18/2017	2017045227	09/20/2017
	Amended	05/21/2018	2018025847	05/22/2018
AMC445875	GK.72	09/18/2017	2017045228	09/20/2017
	Amended	05/21/2018	2018025848	05/22/2018
AMC445876	GK 73	09/18/2017	2017045229	09/20/2017
	Amended	05/21/2018	2018025849	05/22/2018
AMC445877	GK 74	09/18/2017	2017045230	09/20/2017
	Amended	05/21/2018	2018025850	05/22/2018
AMC445878	GK 75	09/18/2017	2017045231	09/20/2017
	Amended	05/21/2018	2018025851	05/22/2018
AMC445879	GK 76	09/18/2017	2017045232	09/20/2017
	Amended	05/21/2018	2018025852	05/22/2018
AMC445880	GK 77	09/18/2017	2017045233	-09/20/20172
	Amended	05/21/2018	2018025853	₫05/2 27 201 8
AMC445881	GK 78	09/19/2017	2017045234	至9/2652017日
	Amended	05/21/2018	2018025854	205/2월20185日
AMC445882	GK 79	09/19/2017	2017045235	≥09/2 0/ 2017 ←
QB\165636.00003\528	49271.1	AUG 14	201	PEFICE 2: 55

201 AUG 14 2008 EV: SC


BLM Serial Number	Claim Name	Location Date	County Records Number	Recording Date
	Amended	05/21/2018	2018025855	05/22/2018
AMC448626	GK 80	01/05/2018	2018000853	01/08/2018
AMC448627	GK 8·1	01/05/2018	2018000854	01/08/2018
AMC448628	GK 82	01/04/2018	2018000855	01/08/2018
AMC448629	GK 83	01/04/2018	2018000856	01/08/2018
AMC448630	GK 84	01/04/2018	2018000857	01/08/2018
AMC448631	GK 85	01/04/2018	2018000858	01/08/2018
AMC448632	GK 86	01/04/2018	2018000859	01/08/2018
AMC448633	GK 87	01/04/2018	2018000860	01/08/2018
AMC448634	GK-88	01/04/2018	2018000861	01/08/2018
AMC448635	GK 89	01/04/2018	2018000862	01/08/2018
AMC448636	GK 90	01/04/2018	2018000863	01/08/2018
AMC448637	GK 91	01/04/2018	2018000864	01/08/2018
AMC448638	GK 92	01/04/2018	2018000865	01/08/2018
AMC448639	GK,93	01/04/2018	2018000866	01/08/2018
AMC448640	GK-94	01/04/2018	2018000867	01/08/2018
AMC448641	GK 95	01/04/2018	2018000868	01/08/2018
AMC448642	GK 96	01/04/2018	2018000869	01/08/2018
AMC448643	GK 97	01/04/2018	2018000870	01/08/2018
AMC448644	GK 98	01/04/2018	2018000871	01/08/2018
AMC448645	GK 99	01/04/2018	2018000872	01/08/2018
AMC448646	GK 100	01/04/2018	2018000873	01/08/2018
AMC448647	GK 101	01/04/2018	2018000874	01/08/2018
AMC448648	TGK: 102	01/04/2018	2018000875	01/08/2018
AMC448649	GK 103	01/04/2018	2018000876	01/08/2018
AMC448650	GK 104	01/04/2018	2018000877	01/08/2018
AMC448651	GK 105	01/04/2018	2018000878	01/08/2018
_AMC448667	-GK 121	01/05/2018	2018000894	01/08/2018
AMC448668	GK 122	01/05/2018	2018000895	01/08/2018
AMC448669	GK 123	01/05/2018	2018000896	01/08/2018
AMC448670	GK 124	01/05/2018	2018000897	01/08/2018
-AMC448671	GK 125	01/05/2018	2018000898	_01/04/201零
AMC448683	GK 137	01/03/2018	2018000910	201/08/201
AMC448684 4	GK 138	01/03/2018	2018000911	三01/66/2018召
AMC450169	GK 167	03/25/2018	2018015582	03/26/2018 H

QB\165636.00003\52849271.1

6AU3 14 2003

P 2: 55

BLM Serial Number	Claim Name	Location Date	County Records Number	Recording Date
AMC450170	GK 168	03/25/2018	2018015583	03/30/2018
AMC450171	GK 169	03/25/2018	2018015584	03/30/2018
AMC450172	VGK 170	03/25/2018	2018015585	03/30/2018
AMC450173	GK 171	03/25/2018	2018015586	03/30/2018
AMC450174	GK 172	03/25/2018	2018015587	03/30/2018
AMC450175	GK 173	03/25/2018	2018015588	03/30/2018
AMC450176	GK 174	03/25/2018	2018015589	03/30/2018
AMC450177	GK 175	03/25/2018	2018015590	03/30/2018
AMC450178	GK 176	03/25/2018	2018015591	03/30/2018
AMC450179	GK 177	03/27/2018	2018015592	03/30/2018
AMC450180	,GK 178	03/27/2018	2018015593	03/30/2018
AMC450181	GK 179	03/27/2018	2018015594	03/30/2018
AMC450182	GK 180	03/27/2018	2018015595	03/30/2018
AMC450183	GK 181	03/27/2017	2018015596	03/30/2018
AMC450184	GK 182	03/27/2018	2018015597	03/30/2018
AMC450185	GK 183	03/27/2018	2018015598	03/30/2018
AMC450186	GK 184	03/27/2018	2018015599	03/30/2018
AMC450187	GK 185	03/27/2018	2018015600	03/30/2018
AMC450188	GK 186	03/27/2018	2018015601	03/30/2018
AMC450189	GK 187	03/26/2018	2018015602	03/30/2018
AMC450190	GK 188	03/26/2018	2018015603	03/30/2018
AMC450191	GK 189	03/26/2018	2018015604	03/30/2018
AMC450192	GK 190	03/26/2018	2018015605	03/30/2018
AMC450193	GK 191	03/26/2018	2018015606	03/30/2018
AMC450194	GK 192	03/26/2018	2018015607	03/30/2018
AMC450195	GK 193	03/26/2018	2018015608	03/30/2018
AMC450196	GK 194	03/26/2018	2018015609	03/30/2018
AMC450197	GK 195	03/26/2018	2018015610	03/30/2018
AMC450198	GK 196	03/26/2018	2018015611	03/30/2018
AMC450199 >	GK 197	03/26/2018	2018015612	03/30/2018
AMC450200	GK 198	03/26/2018	2018015613	- 03/30/2018
AMC450201	GK 199	03/26/2018	2018015614	등 03/ 第 /20₽8
AMC450202	GK 200	03/26/2018	2018015615	03/第/20182



RCEIVED STATE OFFICE 8-8 P 2:55 The following unpatented lode and placer mining claims are located and recorded in Mohave County, Arizona in Sections 30, 31 and 32, Township 14 North, Range 10 West, of the G&SR Meridian:


BLM Serial Number	Claim Name	Location Date	County Records Number	Recording Date
AMC448652	GK 106	01/06/2018	2018000879	01/08/2018
AMC448653	GK 107	01/06/2018	2018000880	01/08/2018
AMC448654	GK 108	01/06/2018	2018000881	01/08/2018
AMC448655	GK 109	01/06/2018	2018000882	01/08/2018
AMC448656	GK 110	01/06/2018	2018000883	01/08/2018
AMC448657	GK 111	01/06/2018	2018000884	01/08/2018
AMC448658	GK 112	01/06/2018	2018000885	01/08/2018
AMC448659	GK 113	01/05/2018	2018000886	01/08/2018
AMC448660	GK 114	01/05/2018	2018000887	01/08/2018
AMC448661	GK 115	01/05/2018	2018000888	01/08/2018
AMC448662	GK 116	01/05/2018	2018000889	01/08/2018
AMC448663	GK 117	01/05/2018	2018000890	01/08/2018
AMC448664	GK 118	01/05/2018	2018000891	01/08/2018
AMC448665	GK 119	01/05/2018	2018000892	01/08/2018
AMC448666 🎝	GK 120	01/05/2018	2018000893	01/08/2018
AMC448672	rGK 126	01/05/2018	2018000899	01/08/2018
AMC448673	GK 127	01/05/2018	2018000900	01/08/2018
AMC448674	GK 128	01/05/2018	2018000901	01/08/2018
AMC448675	GK 129	01/05/2018	2018000902	01/08/2018
AMC448676	GK 130	01/05/2018	2018000903	01/08/2018
AMC448677	GK 131	01/05/2018	2018000904	01/08/2018
AMC448678	GK 132	01/05/2018	2018000905	01/08/2018
AMC448679	GK 133	01/05/2018	2018000906	01/08/2018
AMC448680	GK 134	01/05/2018	2018000907	01/08/2018
AMC448681	GK 135	01/05/2018	2018000908	01/08/2018
AMC448682	GK 136	01/05/2018	2018000909	01/08/2018
AMC448685	GK 139	01/03/2018	2018000912	01/08/2018
AMC448686	GK 140	01/03/2018	2018000913	01/08/2018
AMC448687	GK 141	01/03/2018	2018000914	_01/08/201&
AMC448688	GK 142	01/03/2018	2018000915	=01/0=2018
AMC448689	GK 143	01/03/2018	2018000916	01/0 2018
AMC448690	GK 144	01/03/2018	2018000917	>01/08/2018
AMC448691	GK 145	01/03/2018	2018000918	≥01/08/2018 ≥
	\	MIN ELECTRICAL PROPERTY.		7 U

QB\165636.00003\52849271.1

BLM Serial Number	Claim Name	Location Date	County Records Number	Recording Date
AMC448692	GK 146	01/03/2018	2018000919	01/08/2018
AMC448693	GK 147	01/03/2018	2018000920	01/08/2018
AMC448694	GK 148	01/03/2018	2018000921	01/08/2018
AMC448695	GK 149	01/03/2018	2018000922	01/08/2018
AMC448696	GK 150	01/03/2018	2018000923	01/08/2018
AMC448697	GK 151	01/03/2018	2018000924	01/08/2018
AMC448698	GK 152	01/03/2018	2018000925.	01/08/2018
AMC448699	GK 153	01/03/2018	2018000926	01/08/2018
AMC448700	GK 154	01/03/2018	2018000927	01/08/2018
AMC448701	GK 155	01/03/2018	2018000928	01/08/2018
AMC448702	GK 15.6	01/03/2018	2018000929	01/08/2018
AMC448703	GK 157	01/03/2018	2018000930	01/08/2018
AMC448704	GK 158	01/03/2018	2018000931	01/08/2018
AMC448705	GK 159	01/03/2018	2018000932	01/08/2018

The following unpatented lode mining claims are recorded and located in Mohave County, Arizona in Sections 5 and 6, Township 13 North, Range 10 West, of the G&SR Meridian.

BLM Serial Number	Claim Name	Location Date	County Records Number	Recording Date
AMC440359	GS 1	10/04/2016	2016047732	10/21/2016
AMC440360	GS 2	10/04/2016	2016047733	10/21/2016
AMC440361	GS 3	10/04/2016	2016047734	10/21/2016
AMC440362	GS 4	10/04/2016	2016047735	10/21/2016
AMC440363	GS 5	10/04/2016	2016047736	10/21/2016
AMC440364	CS 6	10/04/2016	2016047737	10/21/2016
AMC448706	JGK 160	01/03/2018	2018000933	01/08/2018
AMC448707	GK 161	01/03/2018	2018000934	01/08/2018
AMC448708	GK 162	01/03/2018	2018000935	01/08/2018
AMC448709	GK 163	01/03/2018	2018000936	01/08/2018
AMC448710	GK 164	01/03/2018	2018000937	₹01/0₩018
AMC448711	GK 165	01/03/2018	2018000938	A)1/08/2018
AMC448712 /	GK 166	01/03/2018	2018000939	₹14/08/2018 ₹



UPS Worldwide Express* **UPS Next Day Air**® **UPS 2nd Day Air**[®] Apply shipping documents on this side.

UPS Ground

Do not use this envelope for:

UPS Worldwide Expedited® UPS 3 Day Select® **UPS Standard**

717-711 H. MORTS 5207708708 QUARLES & BRADY, LLC 1 SOUTH CHURCH AVENUE TUCSON AZ 85701

SHIP TO:

TIFFAHY H. MORIS

ARIZONA STATE OFFICE BUREAU OF LAND MANAGEMENT ATTN: INFORMATION ACCESS CENTER SUITE 800 1 N. CENTRAL AVENUE

PHOENIX AZ 85004

850 9-10

1.0 LBS

LTR

1 OF 1

UPS NEXT DAY AIR

TRACKING #: 1Z 816 929 01 9246 3093

BILLING: P/P

Reference No.1: 165636.00003

NV45 03.0A 07/2018

XOL 18.07.27

PHOENIX, ARIZONA

FS 2 d

BLM AZ STATE OFFICE

the Convention on the Contract for the International Carriage of Goods by Road (the "CMR Convention"). These commodities, technology or software were exported from the U.S. in accordance with the Export Administration Regulations. Diversion contrary to U.S. law piolibilited. international Shipping Notice — Carriage hereunder may be subject to the rules relating to liability and other terms and/or conditions exabilished by the Convention for the Unification of Certain Rules Relating to International Carriage by Air (the "Wassaw Convention") and/or

(<u>§</u>)

Serving you for more than 100 years

United Parcel Service.

United Parcel Service

1/15 TG

010195101

The UPS Express Envelope of ups.com/impartexport to w value. Certain countries cor To anstitut

ಶರಶ

This envelope is for use with the following services:

Visit ups.com® or call 1-800-PICK-UPS® (1-800-742-5877)

to schedule a pickup or find a drop off location near you.

Domestic Shipments

correspondence, urgent documents, and/or electronic media, and must weigh 8 oz. or less. UPS Express Envelopes containing items other than To qualify for the Letter rate, UPS Express Envelopes may only contain

those listed or weighing more than 8 oz. will be billed by weight.

International Shipments

United States Department of the Interior Bureau of Land Management

Receipt

DIV OF LANDS, MINRLS & ENERGY ONE N CENTRAL AVE PHOENIX, AZ 85004 -4427 Phone: 602-417-9200

No:

4232395

Transaction #: 4347704

Date of Transaction: 08/10/2018

CUSTOMER:

QUARLES & BRADY LLP ONE SOUTH CHURCH AVE

STE 1700

TUCSON,AZ 85701 US

LINE #	QTY	DESCRIPTION	REMARKS	UNIT PRICE	TOTAL
1	1.00	LOCATABLE MINERALS / MINING CLAIMS- NOT NEW-UNADJUD,ONE AUTH NO. ONLY / MINING CLAIM MONEY RECEIVED CASES: AMC440325/\$32240.00	MAINT 2019/208	- n/a -	32240.00
TOTAL: \$32,240.00					

PAYMENT INFORMATION								
1	AMOUNT:	32240.00	POSTMARKED:	N/A				
	TYPE:	CHECK	RECEIVED:	08/08/2018				
	CHECK NO:	: 1117						
		GOLDEN KEYS EXPLORATION LLC						
	II I	615 N UPPER BRDWAY ST STE 638 CORPUS CHRISTI TX 78401 US	3					

REMARKS	

This receipt was generated by the automated BLM Collections and Billing System and is a paper representation of a portion of the official electronic record contained therein.

NOTICE!!

These documents have been scanned!

Do not place un-scanned documents beneath this notice!

Do not remove this notice from this file!

GPO Jacket No. 560-102

Print Order 61540

Rise Business Services, LLC

Job=AZ15 7/9/2019



Box Number= AZ15151



Claim Begin-End: AMC448626-AMC448712

5 Miscellaneous

NO DOCUMENTS FOUND

NO DOCUMENTS FOUND NO DOCUMENTS FOUND

NOTICE!!

These documents have been scanned! Do not place un-scanned documents beneath this notice! Do not remove this notice from this file!

> GPO Jacket No. 560-102 Print Order 61540 Rise Business Services, LLC Job=AZ15 7/9/2019



Box Number = AZ15151



Claim Begin-End: AMC448626-AMC448712

6 Location Notices-Amendments and Supporting Documents

NING CLAIM STATUS R ORT Data Entered: 1/19/18 RAM MTP Checked By: GEO Checked By: AMC 448626 thru AMC 448712 **LEAD SERIAL NUMBER: NUMBER OF CLAIMS & TYPE: CHARGES:** Processing Fee @ \$20 = \$ /740 87 LODE Location Fee @ \$37 = \$ 32/6 **PLACER** ASSOCIATION PLACER Maintenance Fee @ \$155 = \$ / 348 MILL SITE Add'l Maint Fee for Assoc Placer = \$ SUBTOTAL \$ 1944 TUNNEL SITE TOTAL ACREAGE: Per Claim ____Other Fees \$ (Placer Only) __Other Fees \$ NUMBER OF LOCATORS: / TOTAL \$ **DOCUMENTS RECEIVED VIA:** Over-the-Counter [] Mail [🗸 TIMELY FILED: Yes [No [] T $\frac{14N}{14N}$ R $\frac{11W}{10W}$ SEC $\frac{26}{30}$ $\frac{27}{30}$ $\frac{35}{30}$ **LEGAL DESCRIPTION:** 13N R 10W SEC 6 5 T R SEC T ____ R _____ SEC _____ FOREST SERVICE [] SUBJ TO PL 359: Yes [] No[] WILDERNESS AREA [] SPLIT ESTATE: N/A [] SX [] PX [] OTHER [] SRHA [] Was proper Notice filed if located on SHRA Land? Yes [] No [] RECONVEYED MINERALS ON BLM LAND REQUIRE OPENING ORDER FROM 1944 TO 1993: Open to Entry On _____ N/A [] **COMMENTS/STATUS:** VOID [] PARTIALLY VOID [] PVT MINERALS [] WITHDRAWN LANDS [] OTHER[] _____ [] Claimant acknowledges that portions of the following claim(s) site(s) may be void or voidable.

DATE _____ INITIALS _____

Printed Name of Claimant

Signature of Claimant

When Recorded return to: Golden Keys Exploration LLC P.O. Box 1243 Cottonwood, Arizona, 86326

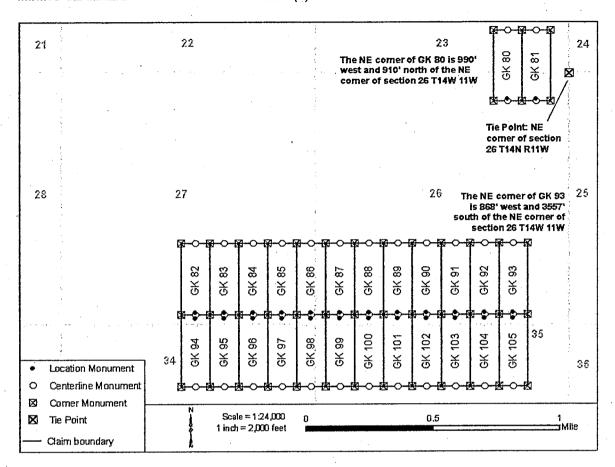


OFFICIAL RECORDS OF MOHAVE COUNTY KRISTI BLAIR, COUNTY RECORDER

01/08/2018 11:08 AM Fee: \$10.00

PAGE: 1 of 2

			······································					
LOCATION NOT	ICE FOR LODE MININ	NG CLAIM						
□ Amendment	BLM Serial #					•		
NOTICE IS HERI	EBY GIVEN that the G	K 80 lode mini	ng claim has l	been located b	y Golden Ke	ys Explo	ration	LLC
whose current ma	ailing address is							
P.O. Box 1243						•		•
Cottonwood, Ar	izona, 86326							
The general cour	se of this claim is Nort	h to South an	d it is situated	l in Mohave Co	ounty, Arizona	a. This cla	aim is 1	500
feet in length and	d 600 feet in width.							
20.66 Total Claim	n Acreage. This claim r	runs from the lo	ocation monur	ment on which	this location r	notice is p	oosted	on the
centerline of the	claim approximately 20	feet in a Sout	th direction to	the South end	l line and 148	0 feet in	a Nortl	n '
direction to the N	orth end line. This clai	im is marked by	y six monume	ents one at eac	h corner and	one at th	e cente	er of
each end line of t	he claim.							
The location mon	nument on which this no	otice is posted	is situated wit	thin Section 26	, Township 1	4N , Rang	je 11W	, Gila
Salt River Base a	and Meridian, Arizona a	and this claim e	encompasses	portions of the	following qua	arter sect	ion(s),	
section(s), Towns	ship(s) and Range(s):				•			
NE1/4 Section 2	6 T14N R11W		•			-19	\simeq	<u> </u>
SE1/4 Section 2	3 T14N R11W	•				H9ENIX.	₩	1
	•				,		¥	িয়া
		•				₹		
	ase and Meridian, Arizo					I		\perp
i i	s claim with reference					1,74		
	its locality are as follow					-		
from the survey	ed northeast corner o	of Section 26	T14N R11W 0	Sila Salt River	Base and M	eridian, <i>I</i>	Arizon:	a:
The above inform	nation is shown on the	attached map.						
DATED AND PO	STED on the ground th	nis <u>5</u> day d	of January 2 0	118.				
[] LOCATOR(s)	[X] AGENT		·					
Printed Name(s):	Stephen McKay							
Signature:	In Mr		Date:	January 2018				



- 1. The above map depicts the **GK 80** mining claim, which is located in Section(s) **26**, **23**, Township(s), **14N** Range(s) **11W**, Gila and Salt River Base and Meridian, **Mohave** County, Arizona. Total Acreage is **20.66**.
- 2. The type of corner and location monuments used are as follows: 2" X 2" X 60" wooden post
- 3. The distances in feet between claim corners and to the public land survey monument are as depicted on the map.

PHOENIX ARIZONA

PHOENIX ARIZONA

A M C 4 4 8 b Z 1

When Recorded return to: Golden Keys Exploration LLC P.O. Box 1243 Cottonwood, Arizona, 86326 FEE# 2018000854

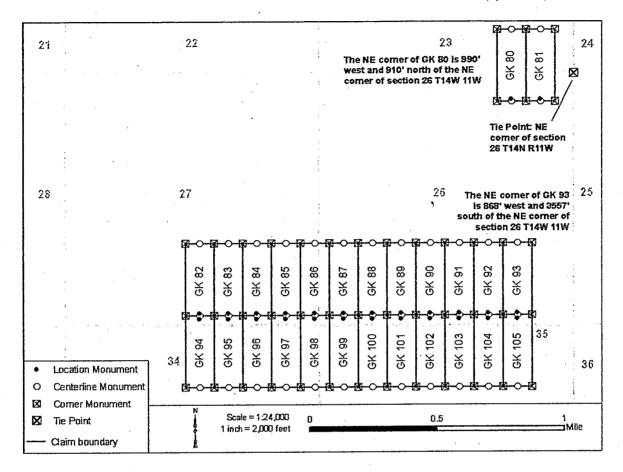
OFFICIAL RECORDS OF MOHAVE COUNTY KRISTI BLAIR, COUNTY RECORDER

01/08/2018 11:08 AM Fee: \$10.00

PAGE: 1 of 2

LOCATION NOTICE FOR LODE MINING CLAIM
□ Amendment BLM Serial #
NOTICE IS HEREBY GIVEN that the GK 81 lode mining claim has been located by Golden Keys Exploration LLC
whose current mailing address is
P.O. Box 1243
Cottonwood, Arizona, 86326
The general course of this claim is North to South and it is situated in Mohave County, Arizona. This claim is 1500
feet in length and 600 feet in width.
20.66 Total Claim Acreage. This claim runs from the location monument on which this location notice is posted on the
centerline of the claim approximately 20 feet in a South direction to the South end line and 1480 feet in a North
direction to the North end line. This claim is marked by six monuments one at each corner and one at the center of
each end line of the claim.
The location monument on which this notice is posted is situated within Section 26, Township 14N, Range 11W, Gila
Salt River Base and Meridian, Arizona and this claim encompasses portions of the following quarter sections),
section(s), Township(s) and Range(s):
NE1/4 Section 26 T14N R11W SE1/4 Section 23 T14N R11W
SE1/4 Section 23 T14N R11W
Section(s), Township(s) and Range(s): NE1/4 Section 26 T14N R11W SE1/4 Section 23 T14N R11W Cita Salt Pivor Race and Meridian Arizona
Olia Sait (Nei Base and Mendian, Anzona.
The locality of this claim with reference to some natural object or permanent monument and additional info@nation(if
any) concerning its locality are as follows: The northeast corner of the claim is 390 feet west and 910 feet north
from the surveyed northeast corner of Section 26 T14N R11W Gila Salt River Base and Meridian, Arizona.
The above information is shown on the attached map.
DATED AND POSTED on the ground this day of January 2018.
[] LOCATOR(s) [X] AGENT
Printed Name(s): \$tephen McKay
Times rames, purples april

Date: S January 2018



- 1. The above map depicts the GK 81 mining claim, which is located in Section(s) 26, 23, Township(s), 14N Range(s) 11W, Gila and Salt River Base and Meridian, Mohave County, Arizona. Total Acreage is 20.66.
- 2. The type of corner and location monuments used are as follows: 2" X 2" X 60" wooden post
- 3. The distances in feet between claim corners and to the public land survey monument are as depicted on map.

 | National Content of the public land survey monument are as depicted on map. | Dept. |

FEE# 2018000855

OFFICIAL RECORDS
OF MOHAVE COUNTY
KRISTI BLAIR,
COUNTY RECORDER

01/08/2018 11:08 AM Fee: \$10.00

PAGE: 1 of 2

When Recorded return to: Golden Keys Exploration LLC P.O. Box 1243 Cottonwood, Arizona, 86326

LOCATION	NOTICE	FOR	LODE	MINING	CLAIN

□ Amendment BLM Serial #_____

NOTICE IS HEREBY GIVEN that the **GK 82** lode mining claim has been located by **Golden Keys Exploration LLC** whose current mailing address is

P.O. Box 1243

Cottonwood, Arizona, 86326

The general course of this claim is **North to South** and it is situated in **Mohave** County, Arizona. This claim is **1500** feet in length and **600** feet in width.

20.66 Total Claim Acreage. This claim runs from the location monument on which this location notice is posted on the centerline of the claim approximately 20 feet in a South direction to the South end line and 1480 feet in a North direction to the North end line. This claim is marked by six monuments one at each corner and one at the center of each end line of the claim.

The location monument on which this notice is posted is situated within Section 27, Township 14N, Range 11W, Gila Salt River Base and Meridian, Arizona and this claim encompasses portions of the following quarter section(s), section(s), Township(s) and Range(s):

SE1/4 Section 27 T14N R11W

SW1/4 Section 27 T14N R11W

Gila Salt River Base and Meridian, Arizona.

The locality of this claim with reference to some natural object or permanent monument and additional information (if any) concerning its locality are as follows: The northeast corner of the claim is 7468 feet west and 3557 feet south from the surveyed northeast corner of Section 26 T14N R11W Gila Salt River Base and Meridian, Arizona.

The above information is shown on the attached map.

DATED AND POSTED on the ground this _____ day of January 2018.

[] LOCATOR(s) [X] AGENT

Printed Name(s): Stephen McKay

Signature: Date: S January 2018

PHOENIX APIZONA

AMC448628

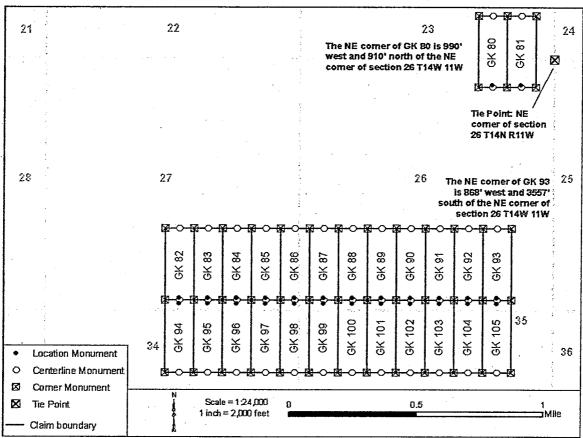
 \bigcirc

__

 ∞

b 28

Lode (X)



- 1. The above map depicts the **GK 82** mining claim, which is located in Section(s) **27**, Township(s), **14N** Range(s) **11W**, Gila and Salt River Base and Meridian, **Mohave** County, Arizona. Total Acreage is **20.66**.
- 2. The type of corner and location monuments used are as follows: 2" X 2" X 60" wooden post
- 3. The distances in feet between claim corners and to the public land survey monument are as depicted on the map.

2018 JAN | 1 P 2: 19
PHOENIX, ARIZONA

When Recorded ret

When Recorded return to: Golden Keys Exploration LLC P.O. Box 1243 Cottonwood, Arizona, 86326 FEE# 2018000856

OFFICIAL RECORDS OF MOHAVE COUNTY KRISTI BLAIR, COUNTY RECORDER

01/08/2018 11:08 AM Fee: \$10.00

PAGE: 1 of 2

LOCATION	NOTICE	FOR L	ODE	MINING	CLAIM

□ Amendment BLM Serial #

NOTICE IS HEREBY GIVEN that the **GK 83** lode mining claim has been located by **Golden Keys Exploration LLC** whose current mailing address is

P.O. Box 1243

Cottonwood, Arizona, 86326

The general course of this claim is **North to South** and it is situated in **Mohave** County, Arizona. This claim is **1500** feet in length and **600** feet in width.

20.66 Total Claim Acreage. This claim runs from the location monument on which this location notice is posted on the centerline of the claim approximately 20 feet in a South direction to the South end line and 1480 feet in a North direction to the North end line. This claim is marked by six monuments one at each corner and one at the center of each end line of the claim.

The location monument on which this notice is posted is situated within Section 27, Township 14N, Range 11W, Gila Salt River Base and Meridian, Arizona and this claim encompasses portions of the following quarter section(s), section(s), Township(s) and Range(s):

SE1/4 Section 27 T14N R11W

Gila Salt River Base and Meridian, Arizona.

The locality of this claim with reference to some natural object or permanent monument and additional information (if any) concerning its locality are as follows: The northeast corner of the claim is 6868 feet west and 3557 feet south from the surveyed northeast corner of Section 26 T14N R11W Gila Salt River Base and Meridian, Arizona.

The above information is shown on the attached map.

DATED AND POSTED on the ground this ______ day of January 2018.

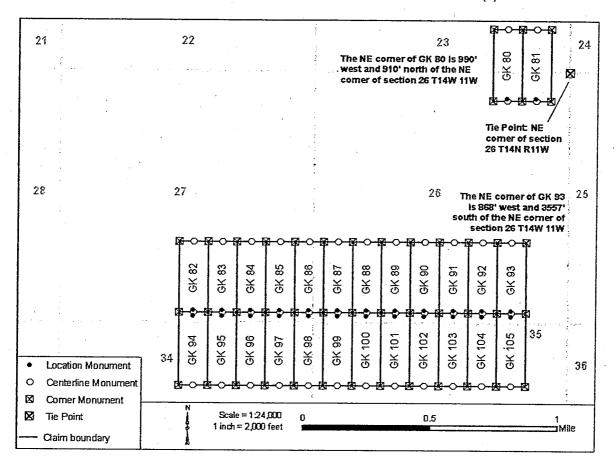
[] LOCATOR(s) [X] AGENT

Printed Name(s): Stephen McKay

HOENIX, ARIZON'A

BUN AN STATE OFFICE

AMC448529



- 1. The above map depicts the **GK 83** mining claim, which is located in Section(s) **27**, Township(s), **14N** Range(s) **11W**, Gila and Salt River Base and Meridian, **Mohave** County, Arizona. Total Acreage is **20.66**.
- 2. The type of corner and location monuments used are as follows: 2" X 2" X 60" wooden post
- 3. The distances in feet between claim corners and to the public land survey monument are as depicted on the map.

ELM AT STATE DEFICE

2018 JAN 11 P 2: 19

PHOENIX. ARIZONA

7

When Recorded return to:
Golden Keys Exploration LLC
P.O. Box 1243
Cottonwood, Arizona, 86326

FEE# 2018000857

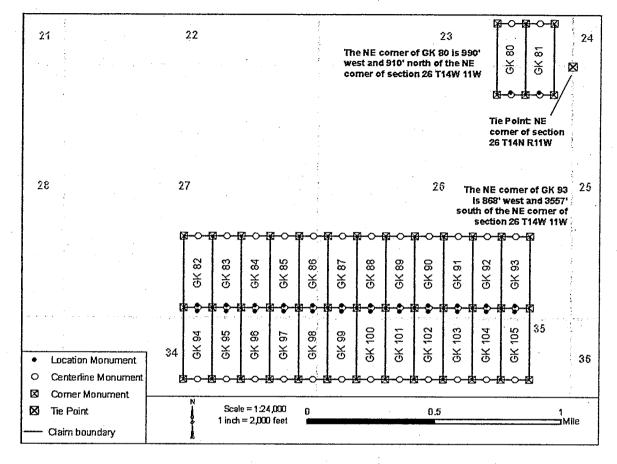
OFFICIAL RECORDS OF MOHAVE COUNTY KRISTI BLAIR, COUNTY RECORDER

98449

01/08/2018 11:08 AM Fee: \$10.00

PAGE: 1 of 2

LOCATION NOTICE FOR LODE MINING CLAIM	
□ Amendment BLM Serial #	
NOTICE IS HEREBY GIVEN that the GK 84 lode mining claim has been located by Golden Keys Exploration LLC whose current mailing address is P.O. Box 1243	;
Cottonwood, Arizona, 86326	
The general course of this claim is North to South and it is situated in Mohave County, Arizona. This claim is 1500 feet in length and 600 feet in width. 20.66 Total Claim Acreage. This claim runs from the location monument on which this location notice is posted on the centerline of the claim approximately 20 feet in a South direction to the South end line and 1480 feet in a North direction to the North end line. This claim is marked by six monuments one at each corner and one at the center of each end line of the claim. The location monument on which this notice is posted is situated within Section 27 , Township 14N , Range 11W , Gill Salt River Base and Meridian, Arizona and this claim encompasses portions of the following quarter section(s), section(s), Township(s) and Range(s):	ำต
SE1/4 Section 27 T14N R11W	
Gila Salt River Base and Meridian, Arizona.	
The locality of this claim with reference to some natural object or permanent monument and additional information (i	f
any) concerning its locality are as follows: The northeast corner of the claim is 6268 feet west and 3557 feet	
south from the surveyed northeast corner of Section 26 T14N R11W Gila Salt River Base and Meridian,	
Arizona.	
The above information is shown on the attached map. DATED AND POSTED on the ground this day of January 2018. [] LOCATOR(s) [X] AGENT Printed Name(s): Stephen McKay	
DATED AND POSTED on the ground this 4 day of January 2018.	
[] LOCATOR(s) [X] AGENT	
Printed Name(s): Stephen McKay Signature: Date: 8 January 2018	



- 1. The above map depicts the **GK 84** mining claim, which is located in Section(s) **27**, Township(s), **14N** Range(s) **11W**, Gila and Salt River Base and Meridian, **Mohave** County, Arizona. Total Acreage is **20.66**.
- 2. The type of corner and location monuments used are as follows: 2" X 2" X 60" wooden post
- 3. The distances in feet between claim corners and to the public land survey monument are as depicted on the map.

↓ 80 63 0 ad on the map.

A MC

4=

PHOENIX, ARIZONA

MAZSIAR GEFICE



When Recorded return to:

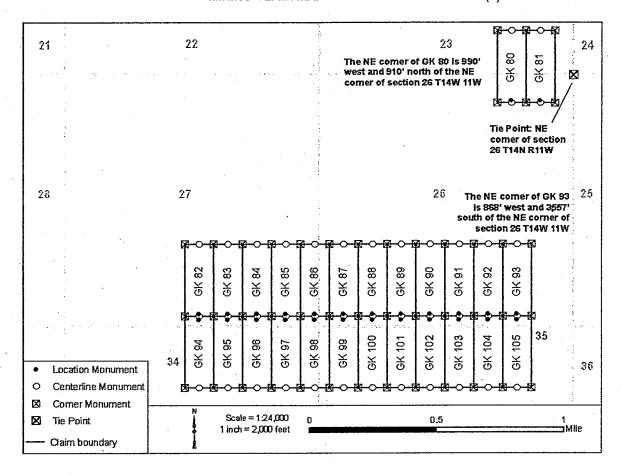
Golden Keys Exploration LLC P.O. Box 1243 Cottonwood, Arizona, 86326



OFFICIAL RECORDS OF MOHAVE COUNTY KRISTI BLAIR, COUNTY RECORDER

01/08/2018 11:08 AM Fee: \$10.00

LOCATION NOTICE FOR LODE MINING CLAIM	
Amendment BLM Serial #	
NOTICE IS HEREBY GIVEN that the GK 85 lode mining claim has b	peen located by Golden Keys Exploration LLC
whose current mailing address is	
P.O. Box 1243	
Cottonwood, Arizona, 86326	
The general course of this claim is North to South and it is situated feet in length and 600 feet in width.	in Mohave County, Arizona. This claim is 1500
20.66 Total Claim Acreage. This claim runs from the location monum centerline of the claim approximately 20 feet in a South direction to the claim approximately 20 feet in a South direction to the claim approximately 20 feet in a South direction to the claim approximately 20 feet in a South direction to the claim approximately 20 feet in a South direction to the claim approximately 20 feet in a South direction to the claim approximately 20 feet in a South direction to the claim approximately 20 feet in a South direction to the claim approximately 20 feet in a South direction to the claim approximately 20 feet in a South direction to the claim approximately 20 feet in a South direction to the claim approximately 20 feet in a South direction to the claim approximately 20 feet in a South direction to the claim approximately 20 feet in a South direction to the claim approximately 20 feet in a South direction to the claim approximately 20 feet in a South direction to the claim approximately 20 feet in a South direction to the claim approximately 20 feet in a South direction to the claim approximately 20 feet in a South direction a	·
direction to the North end line. This claim is marked by six monumer	nts one at each corner and one at the center of
each end line of the claim.	
The location monument on which this notice is posted is situated with	· · · · · · · · · · · · · · · · · · ·
Salt River Base and Meridian, Arizona and this claim encompasses p	portions of the following quarter section(s),
section(s), Township(s) and Range(s):	
SE1/4 Section 27 T14N R11W	
Gila Salt River Base and Meridian, Arizona.	
The locality of this claim with reference to some natural object or per	manent monument and additional information (if
any) concerning its locality are as follows: The northeast corner of	the claim is 5668 feet west and 3557 feet
south from the surveyed northeast corner of Section 26 T14N R	11W Gila Salt River Base and Meridian
Arizona.	
The above information is shown on the attached map.	
.)	AR T
DATED AND POSTED on the ground this day of January 20	RECEIVED AN II P 2: I ENIX. ARIZONA
[] LOCATOR(s) [X] AGENT	GWA
Printed Name(s): Stephen McKay	



- 1. The above map depicts the **GK 85** mining claim, which is located in Section(s) **27**, Township(s), **14N** Range(s) **11W**, Gila and Salt River Base and Meridian, **Mohave** County, Arizona. Total Acreage is **20.66**.
- 2. The type of corner and location monuments used are as follows: 2" X 2" X 60" wooden post
- 3. The distances in feet between claim corners and to the public land survey monument are as depicted on the map.

PHOENIX ARIZONA

7

When Recorded return to:
Golden Keys Exploration LLC
P.O. Box 1243
Cottonwood, Arizona, 86326



OFFICIAL RECORDS OF MOHAVE COUNTY KRISTI BLAIR, COUNTY RECORDER

01/08/2018 11:08 AM Fee: \$10.00

PAGE: 1 of 2

LOCATION NO	TICE FOR LODE MINING CLAIM		•
□ Amendment	BLM Serial #		

NOTICE IS HEREBY GIVEN that the **GK 86** lode mining claim has been located by **Golden Keys Exploration LLC** whose current mailing address is

P.O. Box 1243

Cottonwood, Arizona, 86326

The general course of this claim is **North to South** and it is situated in **Mohave** County, Arizona. This claim is **1500** feet in length and **600** feet in width.

20.66 Total Claim Acreage. This claim runs from the location monument on which this location notice is posted on the centerline of the claim approximately 20 feet in a South direction to the South end line and 1480 feet in a North direction to the North end line. This claim is marked by six monuments one at each corner and one at the center of each end line of the claim.

The location monument on which this notice is posted is situated within Section 27, Township 14N, Range 11W, Gila Salt River Base and Meridian, Arizona and this claim encompasses portions of the following quarter section(s), section(s), Township(s) and Range(s):

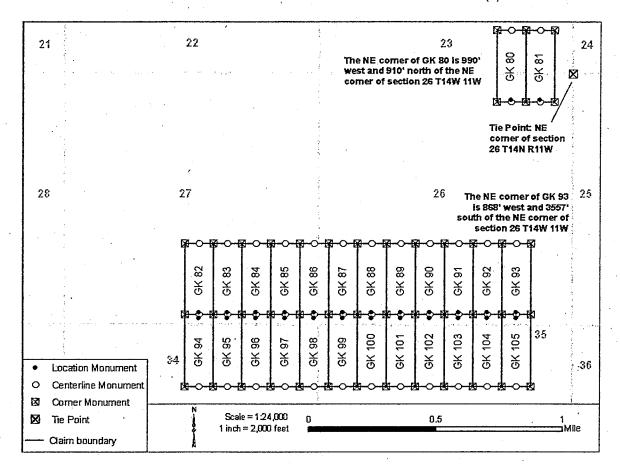
SE1/4 Section 27 T14N R11W

SW1/4 Section 26 T14N R11W

Gila Salt River Base and Meridian, Arizona.

The locality of this claim with reference to some natural object or permanent monument and additional information (if any) concerning its locality are as follows: The northeast corner of the claim is 5068 feet west and 3557 feet south from the surveyed northeast corner of Section 26 T14N R11W Gila Salt River Base and Meridian, Arizona.

The above information is shown on the attached map.			
		<u></u>	7.
DATED AND POSTED on the ground this day of January 2018.	翼		ယဉ်
[]LOCATOR(s) [X] AGENT		-	3 - 1 - 1 - 1 - 1 - 1 - 1 - 1 - 1 - 1 -
Printed Name(s): Stephen McKay	70 F3	U	
	9	じ	



- 1. The above map depicts the **GK** 86 mining claim, which is located in Section(s) 27, 26, Township(s), 14N Range(s) 11W, Gila and Salt River Base and Meridian, Mohave County, Arizona. Total Acreage is 20.66.
- 2. The type of corner and location monuments used are as follows: 2" X 2" X 60" wooden post
- 3. The distances in feet between claim corners and to the public land survey monument are as depicted on the map.

ELM AZ STATE OFFICE

2018 JAN | | P 2: 20

AMC448632

AMC448633

9

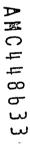
When Recorded return to: Golden Keys Exploration LLC P.O. Box 1243 Cottonwood, Arizona, 86326

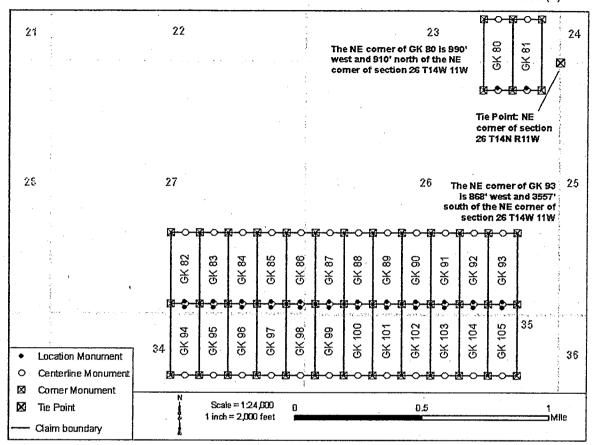


OFFICIAL RECORDS OF MOHAVE COUNTY KRISTI BLAIR, COUNTY RECORDER

01/08/2018 11:08 AM Fee: \$10.00

	FHUE: 1 of 2
LOCATION NOTICE FOR LODE MINING CLAIM	
Amendment BLM Serial #	•
NOTICE IS HEREBY GIVEN that the GK 87 lode mining claim has been	located by Golden Keys Exploration LLC
whose current mailing address is	
P.O. Box 1243	
Cottonwood, Arizona, 86326	
The general course of this claim is North to South and it is situated in M	ohave County, Arizona. This claim is 1500
feet in length and 600 feet in width.	
20.66 Total Claim Acreage. This claim runs from the location monument of	on which this location notice is posted on the
centerline of the claim approximately 20 feet in a South direction to the S	
direction to the North end line. This claim is marked by six monuments or	ne at each comer and one at the center of
each end line of the claim.	
The location monument on which this notice is posted is situated within S	ection 26, Township 14N, Range 11W, Gila
Salt River Base and Meridian, Arizona and this claim encompasses portion	ons of the following quarter section(s),
section(s), Township(s) and Range(s):	
SW1/4 Section 26 T14N R11W	
Gila Salt River Base and Meridian, Arizona.	
The locality of this claim with reference to some natural object or permane	ent monument and additional information (i
any) concerning its locality are as follows: The northeast corner of the c	claim is 4468 feet west and 3557 feet
south from the surveyed northeast corner of Section 26 T14N R11W	Gila Salt River Base and Meridian,
Arizona.	
The above information is shown on the attached map.	
.)	RECEIV JAN III
DATED AND POSTED on the ground this day of January 2018.	
[]LOCATOR(s) [X] AGENT	RECEIVED 2018 JAN I I P PHOENIX, ARIZ
Printed Name(s): Stephen McKay	





- 1. The above map depicts the **GK** 87 mining claim, which is located in Section(s) 26, Township(s), 14N Range(s) 11W, Gila and Salt River Base and Meridian, Mohave County, Arizona. Total Acreage is 20.66.
- 2. The type of corner and location monuments used are as follows: 2" X 2" X 60" wooden post
- 3. The distances in feet between claim corners and to the public land survey monument are as depicted on the map.

ZUB JAN I I P 2: 20
PHOENIX APIZONA





OFFICIAL RECORDS OF MOHAVE COUNTY KRISTI BLAIR COUNTY RECORDER

01/08/2018 11:08 AM Fee:

PAGE: 1 of 2

		· · · · · · · · · · · · · · · · · · ·	
LOCATION NO	TICE FOR LODE MINING CLAIM	•	
□ Amendment	BLM Serial #		

NOTICE IS HEREBY GIVEN that the **GK 88** lode mining claim has been located by **Golden Keys Exploration LLC** whose current mailing address is

P.O. Box 1243

Cottonwood, Arizona, 86326

The general course of this claim is **North to South** and it is situated in **Mohave** County, Arizona. This claim is **1500** feet in length and **600** feet in width.

20.66 Total Claim Acreage. This claim runs from the location monument on which this location notice is posted on the centerline of the claim approximately 20 feet in a South direction to the South end line and 1480 feet in a North direction to the North end line. This claim is marked by six monuments one at each corner and one at the center of each end line of the claim.

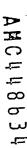
The location monument on which this notice is posted is situated within Section 26, Township 14N, Range 11W, Gila Salt River Base and Meridian, Arizona and this claim encompasses portions of the following quarter section(s), section(s), Township(s) and Range(s):

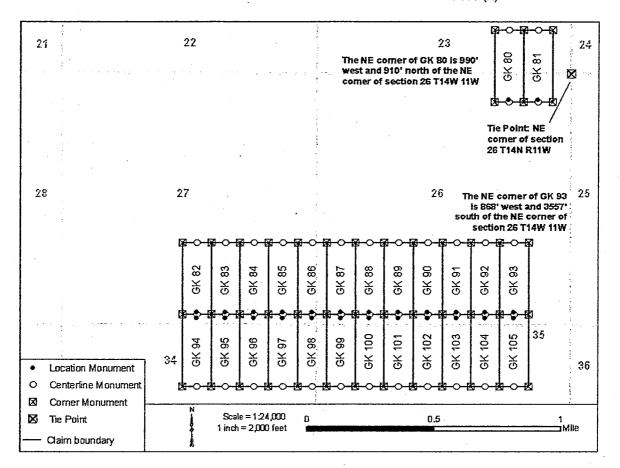
SW1/4 Section 26 T14N R11W

Gila Salt River Base and Meridian, Arizona.

The locality of this claim with reference to some natural object or permanent monument and additional information (if any) concerning its locality are as follows: The northeast corner of the claim is 3868 feet west and 3557 feet south from the surveyed northeast corner of Section 26 T14N R11W Gila Salt River Base and Meridian, Arizona.

The above information is shown on the attached map.	ž	8	
	E	JAN	्रीट्य
DATED AND POSTED on the ground this day of January 2018.	⋝		<u> </u>
] LOCATOR(s) [X] AGENT	A:R		
Printed Name(s): Stephen McKay	2117	U	
	2	Ċ	-11
Signature: Date: 8 January 2018	>	20	至





- The above map depicts the GK 88 mining claim, which is located in Section(s) 26, Township(s), 14N Range(s)
 Gila and Salt River Base and Meridian, Mohave County, Arizona. Total Acreage is 20.66.
- 2. The type of comer and location monuments used are as follows: 2" X 2" X 60" wooden post
- 3. The distances in feet between claim corners and to the public land survey monument are as depicted on the map.

2018 JAN 11 P 2: 20
PHOENIX, ARIZONA



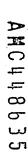


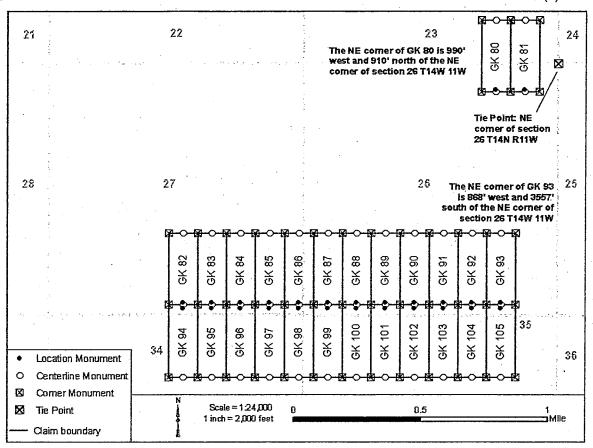
OFFICIAL RECORDS OF MOHAVE COUNTY KRISTI BLAIR, COUNTY RECORDER



01/08/2018 11:08 AM Fee: \$10.00

LOCATION NOT	ICE FOR LODE MINING CLAIM				
□ Amendment	BLM Serial #		,		
NOTICE IS HERI	EBY GIVEN that the GK 89 lode mining claim has been locate	ed by Golden Ke	ys Expl	oration Ll	LC
whose current ma	ailing address is				
P.O. Box 1243					
Cottonwood, Ar	izona, 86326				
The general cour	se of this claim is North to South and it is situated in Mohave	e County, Arizona	. This c	laim is 150	00
feet in length and	600 feet in width.	2.4		•	•
20.66 Total Claim	n Acreage. This claim runs from the location monument on wh	ich this location n	otice is	posted on	the
centerline of the	claim approximately 20 feet in a South direction to the South	end line and 148	0 feet in	a North	
direction to the N	orth end line. This claim is marked by six monuments one at	each corner and	one at th	ne center o	of
each end line of t	he claim.				
The location mon	nument on which this notice is posted is situated within Section	n 26, Township 1 4	IN, Ran	ge 11W , G	∂ila
Salt River Base a	and Meridian, Arizona and this claim encompasses portions of	the following qua	ırter sec	tion(s),	
section(s), Towns	ship(s) and Range(s):				
SW1/4 Section 2	6 T14N R11W				
Gila Salt River B	ase and Meridian, Arizona.		•		
The locality of this	s claim with reference to some natural object or permanent m	onument and add	itional ir	nformation	ı (if
any) concerning i	its locality are as follows: The northeast corner of the claim	is 3268 feet wes	t and 3	557 feet	
south from the s	surveyed northeast corner of Section 26 T14N R11W Gila	Salt River Base a	and Mei	idian,	
Arizona.					
				HED	
The above inform	nation is shown on the attached map.	至	2016	Harase Homele Harase	
	1		JAN (ia.	
DATED AND PO	STED on the ground this day of January 2018 .	PHOENIX, ARIZ	Ž		
[]LOCATOR(s)	[X] AGENT	→		- चुलि	
Printed Name(s):	Stephen McKay	2	77	3	
	1 / Juli	76		్లాల	





- 1. The above map depicts the **GK 89** mining claim, which is located in Section(s) **26**, Township(s), **14N** Range(s) **11W**, Gila and Salt River Base and Meridian, **Mohave** County, Arizona. Total Acreage is **20.66**.
- 2. The type of comer and location monuments used are as follows: 2" X 2" X 60" wooden post
- 3. The distances in feet between claim corners and to the public land survey monument are as depicted on the map.

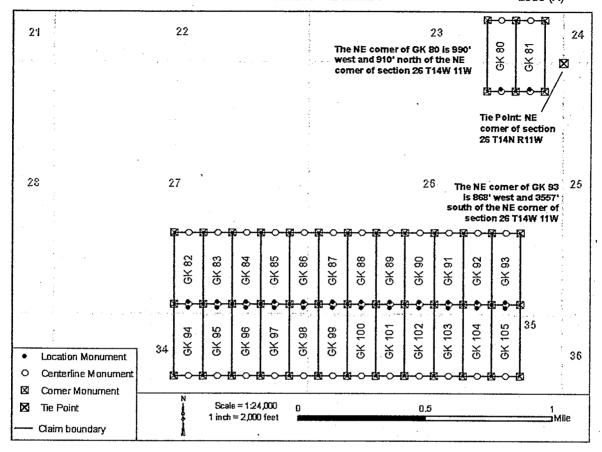


FEE# 2018000863

OFFICIAL RECORDS OF MOHAVE COUNTY KRISTI BLAIR, COUNTY RECORDER

01/08/2018 11:08 AM Fee: \$10.00

LOCATION NOTICE FOR LODE MINING CLAIM		
□ Amendment BLM Serial #		
NOTICE IS HEREBY GIVEN that the GK 90 lode mining claim	has been located by Golden	Keys Exploration LLC
whose current mailing address is		
P.O. Box 1243		
Cottonwood, Arizona, 86326		
The general course of this claim is North to South and it is si	tuated in Mohave County, Ariz	ona. This claim is 1500
feet in length and 600 feet in width.		
20.66 Total Claim Acreage. This claim runs from the location r		
centerline of the claim approximately 20 feet in a South direct		
direction to the North end line. This claim is marked by six mo	numents one at each corner a	nd one at the center of
each end line of the claim.		
The location monument on which this notice is posted is situat		· ·
Salt River Base and Meridian, Arizona and this claim encompa	asses portions of the following (quarter section(s),
section(s), Township(s) and Range(s):		· ·
SW1/4 Section 26 T14N R11W		
Gila Salt River Base and Meridian, Arizona.		
The locality of this claim with reference to some natural object	or permanent monument and a	additional information (if
any) concerning its locality are as follows: The northeast corr	ner of the claim is 2668 feet w	est and 3557 feet
south from the surveyed northeast corner of Section 26 T	14N R11W Gila Salt River Bas	se and Meridian,
Arizona.		69
		2018 K
The above information is shown on the attached map.		RECEIVED LM / 2 ST VF STEIC 2018 JAN I I P 2: 2 PHOENIX, ARIZONA
DATED AND POSTED on the ground this $\underline{\mathcal{A}}$ day of Janu a	ıry 2018.	
[]LOCATOR(s) [X]AGENT		門で加
Printed Name(s): Stephen McKay		(6) % T
11/1/2010		2
Signature: Date:	January 2018	
	•	



- 1. The above map depicts the **GK 90** mining claim, which is located in Section(s) **26**, Township(s), **14N** Range(s) **11W**, Gila and Salt River Base and Meridian, **Mohave** County, Arizona. Total Acreage is **20.66**.
- 2. The type of corner and location monuments used are as follows: 2" X 2" X 60" wooden post
- 3. The distances in feet between claim corners and to the public land survey monument are as depicted on the map.

2018 JAN II P 2: 20

D E

 \bigcirc

S 1 1

 σ



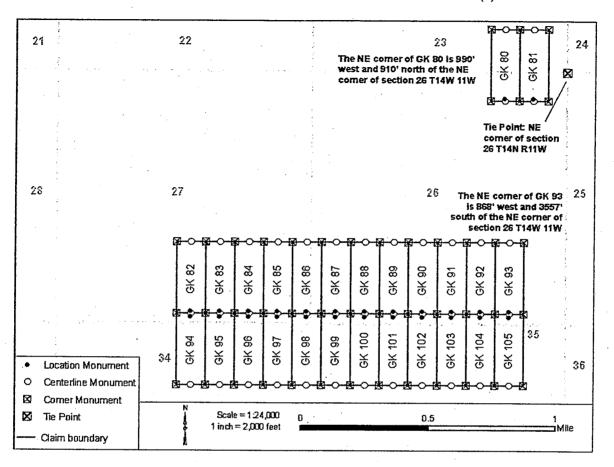


OFFICIAL RECORDS OF MOHAVE COUNTY KRISTI BLAIR, COUNTY RECORDER

01/08/2018 11:08 AM Fee: \$10.00

PAGE: 1 of 2

	•				
LOCATION NO	TICE FOR LODE MINING CLAIM				
□ Amendment	BLM Serial #				,
NOTICE IS HER	REBY GIVEN that the GK 91 lode mining claim has been	located by Gold	en Keys	s Explo	ration LLC
•	nailing address is	Ţ	•	•	
P.O. Box 1243	·				
Cottonwood, A	rizona, 86326				
	urse of this claim is North to South and it is situated in M	ohave County, A	Arizona.	This cla	aim is 1500
	d 600 feet in width.				
20.66 Total Clai	m Acreage. This claim runs from the location monument of	on which this loc	ation no	tice is p	osted on the
centerline of the	claim approximately 20 feet in a South direction to the S	outh end line ar	nd 1480	feet in	a North
direction to the I	North end line. This claim is marked by six monuments o	ne at each corne	er and o	ne at th	e center of
each end line of	the claim.				
The location mo	nument on which this notice is posted is situated within S	Section 26, Town	ship 14i	N , Rang	e 11W , Gila
Salt River Base	and Meridian, Arizona and this claim encompasses portion	ons of the followi	ng quar	ter sect	ion(s),
section(s), Town	nship(s) and Range(s):				
SE1/4 Section 2	26 T14N R11W				
SW1/4 Section	26 T14N R11W				
Gila Salt River E	Base and Meridian, Arizona.				
The locality of th	nis claim with reference to some natural object or perman	ent monument a	nd addit	ional in	formation (if
any) concerning	its locality are as follows: The northeast corner of the o	claim is 2068 fe	et west	and 35	57 feet
south from the	surveyed northeast corner of Section 26 T14N R11W	Gila Salt River	Base a	nd Meri	dian,
Arizona.			737	22	25
			픙	픙	a des
The above infor	mation is shown on the attached map.		<u> </u>	AN	<u> </u>
)		$\overline{\times}$		22 E C E
DATED AND PO	DSTED on the ground this day of January 2018 .				===
[]LOCATOR(s)		•	?HZ	U	
Printed Name(s)	: Stephen McKay		HOENIX, ARIZON	Š	- 17 1 - 17 1
			. 3i>	20	<u>:3</u> :
Signature:	Date: 0 Janua	ary 2018			



- 1. The above map depicts the **GK 91** mining claim, which is located in Section(s) **26**, Township(s), **14N** Range(s) **11W**, Gila and Salt River Base and Meridian, **Mohave** County, Arizona. Total Acreage is **20.66**.
- 2. The type of corner and location monuments used are as follows: 2" X 2" X 60" wooden post
- 3. The distances in feet between claim corners and to the public land survey monument are as depicted on the map.

2018 JAN 1 1 P 2: 2 1
PHOENIX: ARIZONA



FEE# 2018000865

OFFICIAL RECORDS OF MOHAVE COUNTY KRISTI BLAIR, COUNTY RECORDER



01/08/2018 11:08 AM Fee: \$10.00

PAGE: 1 of 2

		•		
LOCATION NO	TICE FOR LODE MINING CLAIM			
□ Amendment	BLM Serial #	•		

NOTICE IS HEREBY GIVEN that the **GK 92** lode mining claim has been located by **Golden Keys Exploration LLC** whose current mailing address is

P.O. Box 1243

Cottonwood, Arizona, 86326

The general course of this claim is **North to South** and it is situated in **Mohave** County, Arizona. This claim is **1500** feet in length and **600** feet in width.

20.66 Total Claim Acreage. This claim runs from the location monument on which this location notice is posted on the centerline of the claim approximately 20 feet in a South direction to the South end line and 1480 feet in a North direction to the North end line. This claim is marked by six monuments one at each corner and one at the center of each end line of the claim.

The location monument on which this notice is posted is situated within Section 26, Township 14N, Range 11W, Gila Salt River Base and Meridian, Arizona and this claim encompasses portions of the following quarter section(s), section(s), Township(s) and Range(s):

SE1/4 Section 26 T14N R11W

Gila Salt River Base and Meridian, Arizona.

The locality of this claim with reference to some natural object or permanent monument and additional information (if any) concerning its locality are as follows: The northeast corner of the claim is 1468 feet west and 3557 feet south from the surveyed northeast corner of Section 26 T14N R11W Gila Salt River Base and Meridian, Arizona.

The above information is shown on the attached map.		
DATED AND POSTED on the ground this day of January 2018.	JAN	SE
[]LOCATOR(s) [X] AGENT		چۇ ئىلىن مەراپىيىنى
Printed Name(s): Stephen McKay	U	
Signature: Date: 8 January 2018	2: 2	FEIG

The NE comer of GK 80 is 990' west and 910' north of the NE

comer of section 26 T14W 11W

GK 89

GK 101

26

8

쏫

102

쏫

22

27

82

8

34 8

83

쏫

GK 95

8

96

쏫

Scale = 1.24,000

1 inch = 2,000 feet

83

97

욧

21

28

X

Location Monument
Centerline Monument

Comer Monument

Claim boundary

Tie Point

8

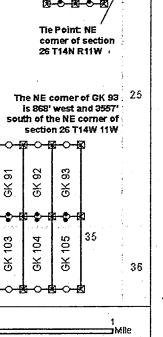
용

8

옷

24

X



1. The above map depicts the **GK 92** mining claim, which is located in Section(s) **26**, Township(s), **14N** Range(s) **11W**, Gila and Salt River Base and Meridian, **Mohave** County, Arizona. Total Acreage is **20.66**.

GK 86

GK 98

87

쏫

8

충

88

GK 100

- 2. The type of corner and location monuments used are as follows: 2" X 2" X 60" wooden post
- 3. The distances in feet between claim corners and to the public land survey monument are as depicted on the map.

2018 JAN || P 2: 21

7

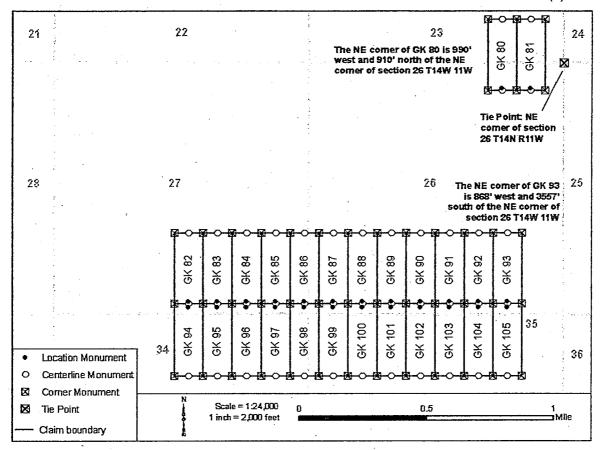
When Recorded return to:
Golden Keys Exploration LLC
P.O. Box 1243
Cottonwood, Arizona, 86326

FEE# 2018000866

OFFICIAL RECORDS OF MOHAVE COUNTY KRISTI BLAIR, COUNTY RECORDER

01/08/2018 11:08 AM Fee: \$10.00

LOCATION NOTICE FOR LODE MINING CLAIM				
□ Amendment BLM Serial #				
NOTICE IS HEREBY GIVEN that the GK 93 lode mining claim has been located by Golden	ı Keys E	Explora	tion LLC	
whose current mailing address is				
P.O. Box 1243				
Cottonwood, Arizona, 86326				
The general course of this claim is North to South and it is situated in Mohave County, Ar	zona. Tr	nis clain	n is 1500	
feet in length and 600 feet in width.				
20.66 Total Claim Acreage. This claim runs from the location monument on which this local				;
centerline of the claim approximately 20 feet in a South direction to the South end line and				
direction to the North end line. This claim is marked by six monuments one at each corner	and one	at the	center of	
each end line of the claim.				
The location monument on which this notice is posted is situated within Section 26, Townsh				
Salt River Base and Meridian, Arizona and this claim encompasses portions of the following	g quarter	section	ı(s),	D
section(s), Township(s) and Range(s):				<u> </u>
SE1/4 Section 26 T14N R11W				4
				4
Gila Salt River Base and Meridian, Arizona.		•		L
The locality of this claim with reference to some natural object or permanent monument an				
any) concerning its locality are as follows: The northeast corner of the claim is 868 feet				I
from the surveyed northeast corner of Section 26 T14N R11W Gila Salt River Base ar	ıd Merid	ian, Ar	izona.	
The above information is shown on the attached map.	-1 3	~	109	
4	苦			
DATED AND POSTED on the ground this day of January 2018.	Ě	NAL		
[] LOCATOR(s) [X] AGENT	×	z	12 (S	
Printed Name(s): Stephen McKay	PHOENIX, ARIZ		32	
	22	U		



- 1. The above map depicts the **GK 93** mining claim, which is located in Section(s) **26**, Township(s), **14N** Range(s) **11W**, Gila and Salt River Base and Meridian, **Mohave** County, Arizona. Total Acreage is **20.66**.
- 2. The type of corner and location monuments used are as follows: 2" X 2" X 60" wooden post
- 3. The distances in feet between claim corners and to the public land survey monument are as depicted on the map.

CHAN STAT CFFICE

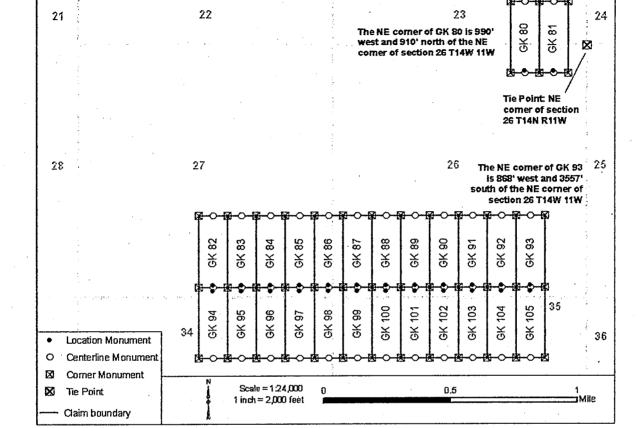
7

When Recorded return to: Golden Keys Exploration LLC P.O. Box 1243 Cottonwood, Arizona, 86326 FEE# 2018000867

OFFICIAL RECORDS OF MOHAVE COUNTY KRISTI BLAIR, COUNTY RECORDER

01/08/2018 11:08 AM Fee: \$10.00

LOCATION NO	TICE FOR LODE MINING	G CLAIM						
□ Amendment	BLM Serial #	·						
NOTICE IS HER	EBY GIVEN that the GK	. 94 lode mining o	claim has bee	n located by	Golden K	eys Ex	ploration	on LĹC
whose current m	nailing address is							
P.O. Box 1243	•						•	
Cottonwood, A	rizona, 86326						•	
The general cou	rse of this claim is North	to South and it	is situated in	Mohave Cou	ınty, Arizoi	na. This	s claim i	s 1500
	d 600 feet in width.							
-	m Acreage. This claim ru	ns from the locat	tion monumer	nt on which th	nis location	notice	is poste	ed on the
	claim approximately 20 t							
	South end line. This clair							
each end line of	the claim.							
The location mo	nument on which this not	tice is posted is s	situated within	Section 27,	Township	14N, R	ange 11	I W , Gila
	and Meridian, Arizona ar							
	ship(s) and Range(s):							
NE1/4 Section	34 T14N R11W	·						
NW1/4 Section	34 T14N R11W							
SE1/4 Section 2	27 T14N R11W							
SW1/4 Section	27 T14N R11W			•				
Gila Salt River E	Base and Meridian, Arizo	na.						
The locality of th	is claim with reference to	some natural ol	bject or perma	anent monun	nent and a	dditiona	al inform	ation (if
	its locality are as follows	·						
-	surveyed northeast co							
Arizona.						្សា	20	(23
							, co	
The above infor	mation is shown on the a	ttachjed map.					M	
DATED AND PO	OSTED on the ground thi	s <u>시</u> day of J	anuary 2018.	•		<u>></u> <		SER
[]LOCATOR(s)	[X] AGENT					AR	ับ	
Printed Name(s)	: Stephen,McKay					ARIZON	_	್ಷಾತ್ರ
,	111 -	P	,	•			ΐ	~17



- 1. The above map depicts the **GK 94** mining claim, which is located in Section(s) **34**, **27**, Township(s), **14N** Range(s) **11W**, Gila and Salt River Base and Meridian, **Mohave** County, Arizona. Total Acreage is **20.66**.
- 2. The type of corner and location monuments used are as follows: 2" X 2" X 60" wooden post
- 3. The distances in feet between claim corners and to the public land survey monument are as depicted on the map.

2018 JAN 11 P 2: 21

D

T.C

 \bigcirc

二

 ∞

=



□ Amendment

LOCATION NOTICE FOR LODE MINING CLAIM

BLM Serial #

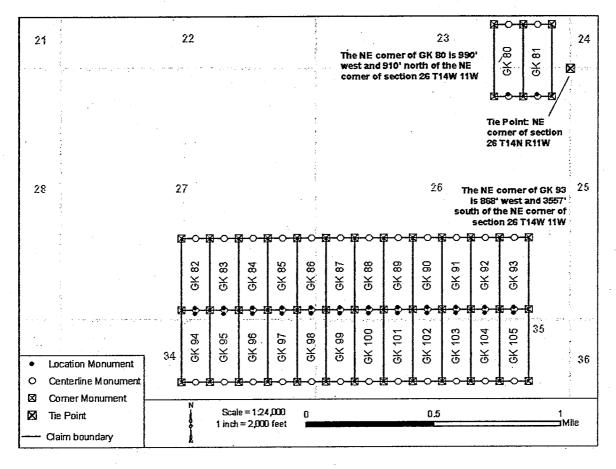
FEE# 2018000868

OFFICIAL RECORDS OF MOHAVE COUNTY KRISTI BLAIR, COUNTY RECORDER

1000 000

01/08/2018 11:08 AM Fee: \$10.00

NOTICE IS HEREBY GIVEN that the GK 95 lode mining claim has been located by Golden Keys Exploration LLC
whose current mailing address is
P.O. Box 1243
Cottonwood, Arizona, 86326
The general course of this claim is North to South and it is situated in Mohave County, Arizona. This claim is 1500
feet in length and 600 feet in width.
20.66 Total Claim Acreage. This claim runs from the location monument on which this location notice is posted on the
centerline of the claim approximately 20 feet in a North direction to the North end line and 1480 feet in a South
direction to the South end line. This claim is marked by six monuments one at each corner and one at the center of
each end line of the claim.
The location monument on which this notice is posted is situated within Section 27, Township 14N, Range 11W, Gila
Salt River Base and Meridian, Arizona and this claim encompasses portions of the following quarter section(s),
section(s), Township(s) and Range(s):
NE1/4 Section 34 T14N R11W
SE1/4 Section 27 T14N R11W
Gila Salt River Base and Meridian, Arizona.
The locality of this claim with reference to some natural object or permanent monument and additional information (if
any) concerning its locality are as follows: The northeast corner of the claim is 6868 feet west and 5057 feet
south from the surveyed northeast corner of Section 26 T14N R11W Gila Salt River Base and Meridian,
Arizona.
The above information is shown on the attached map.
The above information is shown on the attached map. DATED AND POSTED on the ground this 4 day of January 2018. [] LOCATOR(s) [X] AGENT Printed Name(s): Stephen McKay
[] LOCATOR(s) [X] AGENT
Printed Name(s): Stephen McKay
[] LOCATOR(s) [X] AGENT Printed Name(s): Stephen McKay Signature: Date: 8 January 2018



- 1. The above map depicts the GK 95 mining claim, which is located in Section(s) 34, 27, Township(s), 14N Range(s) 11W, Gila and Salt River Base and Meridian, Mohave County, Arizona. Total Acreage is 20.66.
- 2. The type of corner and location monuments used are as follows: 2" X 2" X 60" wooden post
- 3. The distances in feet between claim corners and to the public land survey monument are as depicted on the map.

DLM ATSEST OFFICE



FEE# 2018000869

OFFICIAL RECORDS OF MOHAVE COUNTY KRISTI BLAIR, COUNTY RECORDER

01/08/2018 11:08 AM Fee: \$10.00

PAGE: 1 of 2

LOCATION NOTICE	FOR LC	DDE M	IINING	CLAIM

Amendment BLM Serial #______

NOTICE IS HEREBY GIVEN that the **GK 96** lode mining claim has been located by **Golden Keys Exploration LLC** whose current mailing address is

P.O. Box 1243

Cottonwood, Arizona, 86326

The general course of this claim is **North to South** and it is situated in **Mohave** County, Arizona. This claim is **1500** feet in length and **600** feet in width.

20.66 Total Claim Acreage. This claim runs from the location monument on which this location notice is posted on the centerline of the claim approximately 20 feet in a North direction to the North end line and 1480 feet in a South direction to the South end line. This claim is marked by six monuments one at each corner and one at the center of each end line of the claim.

The location monument on which this notice is posted is situated within Section 27, Township 14N, Range 11W, Gila Salt River Base and Meridian, Arizona and this claim encompasses portions of the following quarter section(s), section(s), Township(s) and Range(s):

NE1/4 Section 34 T14N R11W

SE1/4 Section 27 T14N R11W

Gila Salt River Base and Meridian, Arizona.

The locality of this claim with reference to some natural object or permanent monument and additional information (if any) concerning its locality are as follows: The northeast corner of the claim is 6268 feet west and 5057 feet south from the surveyed northeast corner of Section 26 T14N R11W Gila Salt River Base and Meridian, Arizona.

The above information is shown on the attached map.

DATED AND POSTED on the ground this _____ day of January 2018.

[] LOCATOR(s) [X] AGENT

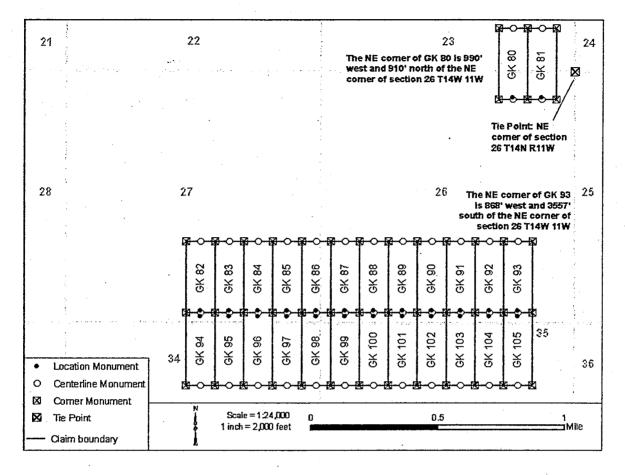
Printed Name(s): Stephen McKay

ignature: Date: 9 January 2018

HOENIX, ARIZONA

2018 JAN I I P 2: 22

AMC448642



- 1. The above map depicts the **GK** 96 mining claim, which is located in Section(s) 34, 27, Township(s), 14N Range(s) 11W, Gila and Salt River Base and Meridian, Mohave County, Arizona. Total Acreage is 20.66.
- 2. The type of corner and location monuments used are as follows: 2" X 2" X 60" wooden post
- 3. The distances in feet between claim corners and to the public land survey monument are as depicted on the map.

PHOENIX. ARIZONA





OFFICIAL RECORDS OF MOHAVE COUNTY KRISTI BLAIR, COUNTY RECORDER

01/08/2018 11:08 AM Fee: \$10.00

PAGE: 1 of 2

LOCATION NO	TICE FOR LODE MINING CLAIM	•			
□ Amendment	BLM Serial #			•	

NOTICE IS HEREBY GIVEN that the **GK 97** lode mining claim has been located by **Golden Keys Exploration LLC** whose current mailing address is

P.O. Box 1243

Cottonwood, Arizona, 86326

The general course of this claim is **North to South** and it is situated in **Mohave** County, Arizona. This claim is **1500** feet in length and **600** feet in width.

20.66 Total Claim Acreage. This claim runs from the location monument on which this location notice is posted on the centerline of the claim approximately 20 feet in a North direction to the North end line and 1480 feet in a South direction to the South end line. This claim is marked by six monuments one at each corner and one at the center of each end line of the claim.

The location monument on which this notice is posted is situated within Section 27, Township 14N, Range 11W, Gila Salt River Base and Meridian, Arizona and this claim encompasses portions of the following quarter section(s), section(s), Township(s) and Range(s):

NE1/4 Section 34 T14N R11W SE1/4 Section 27 T14N R11W

Gila Salt River Base and Meridian, Arizona.

The locality of this claim with reference to some natural object or permanent monument and additional information (if any) concerning its locality are as follows: The northeast corner of the claim is 5668 feet west and 5057 feet south from the surveyed northeast corner of Section 26 T14N R11W Gila Salt River Base and Meridian, Arizona.

The above information is shown on the attached map.

DATED AND POSTED on the ground this 4 day of January 2018.

[] LOCATOR(s) [X] AGENT

Printed Name(s): Stephen/McKay

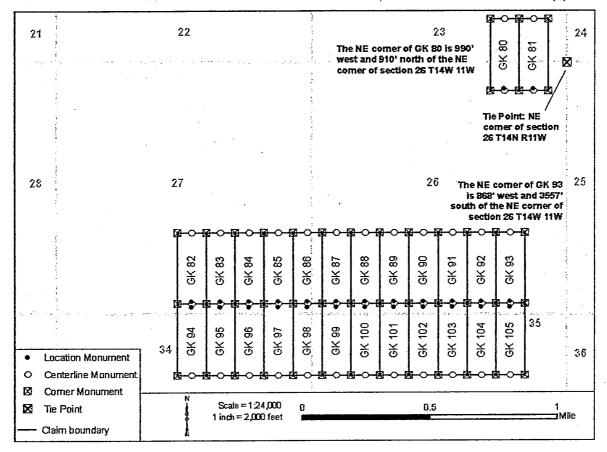
ignature: Date: January 20

HOENIX, ARIZONA

BUH A Z STATE THERE



Lode (X)



- 1. The above map depicts the **GK 97** mining claim, which is located in Section(s) **34**, **27**, Township(s), **14N** Range(s) **11W**, Gila and Salt River Base and Meridian, **Mohave** County, Arizona. Total Acreage is **20.66**.
- 2. The type of corner and location monuments used are as follows: 2" X 2" X 60" wooden post
- 3. The distances in feet between claim corners and to the public land survey monument are as depicted on the map.

7

AMC448644

When Recorded return to: Golden Keys Exploration LLC P.O. Box 1243 Cottonwood, Arizona, 86326

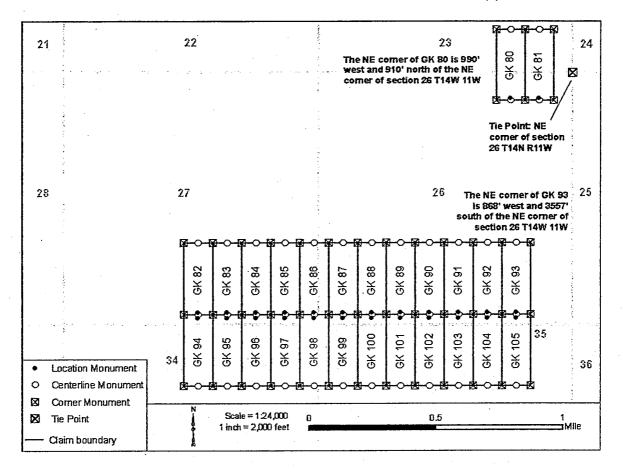
LOCATION NOTICE FOR LODE MINING CLAIM



OFFICIAL RECORDS OF MOHAVE COUNTY KRISTI BLAIR, COUNTY RECORDER

01/08/2018 11:08 AM Fee: \$10.00

	□ Amendment BLM Serial #
	NOTICE IS HEREBY GIVEN that the GK 98 lode mining claim has been located by Golden Keys Exploration LLC
	whose current mailing address is
	P.O. Box 1243
	Cottonwood, Arizona, 86326
	The general course of this claim is North to South and it is situated in Mohave County, Arizona. This claim is 1500
	feet in length and 600 feet in width.
	20.66 Total Claim Acreage. This claim runs from the location monument on which this location notice is posted on the
	centerline of the claim approximately 20 feet in a North direction to the North end line and 1480 feet in a South
	direction to the South end line. This claim is marked by six monuments one at each corner and one at the center of
	each end line of the claim.
	The location monument on which this notice is posted is situated within Section 27, Township 14N, Range 11W, Gila
	Salt River Base and Meridian, Arizona and this claim encompasses portions of the following quarter section(s),
	section(s), Township(s) and Range(s):
	NE1/4 Section 34 T14N R11W
	NW1/4 Section 35 T14N R11W
	SE1/4 Section 27 T14N R11W
	SW1/4 Section 26 T14N R11W
٠	Gila Salt River Base and Meridian, Arizona.
	The locality of this claim with reference to some natural object or permanent monument and additional information (if
	any) concerning its locality are as follows: The northeast corner of the claim is 5068 feet west and 5057 feet
	south from the surveyed northeast corner of Section 26 T14N R11W Gila Salt River Base and Meridian,
	Arizona.
	The above information is shown on the attached map.
	The above information is shown on the attached map. DATED AND POSTED on the ground this day of January 2018.
	DATED AND POSTED on the ground this 4 day of January 2018.
	[] LOCATOR(s) [X] AGENT
	Printed Name(s): Stephen McKay
	The above information is shown on the attached map. DATED AND POSTED on the ground this day of January 2018. [] LOCATOR(s) [X] AGENT Printed Name(s): Stephen McKay Date: 8 January 2018
	Signature: Date: Danuary 2018



- 1. The above map depicts the **GK 98** mining claim, which is located in Section(s) **34, 35, 27, 26**, Township(s), **14N** Range(s) **11W**, Gila and Salt River Base and Meridian, **Mohave** County, Arizona. Total Acreage is **20.66**.
- 2. The type of corner and location monuments used are as follows: 2" X 2" X 60" wooden post
- 3. The distances in feet between claim corners and to the public land survey monument are as depicted on the map.

2018 JAN 11 P 2: 22
PHOENIX, ARIZONA



When Recorded return to: Golden Keys Exploration LLC P.O. Box 1243 Cottonwood, Arizona, 86326

□ Amendment

LOCATION NOTICE FOR LODE MINING CLAIM

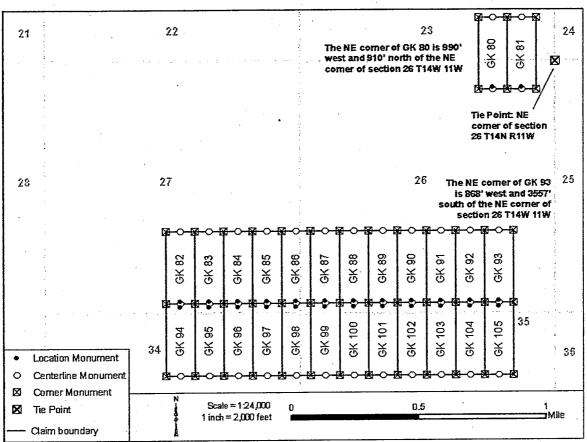
BLM Serial #



OFFICIAL RECORDS OF MOHAVE COUNTY KRISTI BLAIR, COUNTY RECORDER

01/08/2018 11:08 AM Fee: \$10.00

NOTICE IS HEREBY GIVEN that the GK 99 lode mining claim has been located by Golden Keys Exploration LLC
whose current mailing address is
P.O. Box 1243
Cottonwood, Arizona, 86326
The general course of this claim is North to South and it is situated in Mohave County, Arizona. This claim is 1500
feet in length and 600 feet in width.
20.66 Total Claim Acreage. This claim runs from the location monument on which this location notice is posted on the
centerline of the claim approximately 20 feet in a North direction to the North end line and 1480 feet in a South
direction to the South end line. This claim is marked by six monuments one at each corner and one at the center of
each end line of the claim.
The location monument on which this notice is posted is situated within Section 26, Township 14N, Range 11W, Gila
Salt River Base and Meridian, Arizona and this claim encompasses portions of the following quarter section(s),
section(s), Township(s) and Range(s):
NW1/4 Section 35 T14N R11W
SW1/4 Section 26 T14N R11W
Gila Salt River Base and Meridian, Arizona.
The locality of this claim with reference to some natural object or permanent monument and additional information (if
any) concerning its locality are as follows: The northeast corner of the claim is 4468 feet west and 5057 feet
south from the surveyed northeast corner of Section 26 T14N R11W Gila Salt River Base and Meridian,
Arizona.
The above information is shown on the attached map.
DATED AND POSTED on the ground this 4 day of January 2018.
[] LOCATOR(s) [X] AGENT
Printed Name(s): Stephen McKay
Signature:
No Marian



- 1. The above map depicts the **GK 99** mining claim, which is located in Section(s) **35**, **26**, Township(s), **14N** Range(s) **11W**, Gila and Salt River Base and Meridian, **Mohave** County, Arizona. Total Acreage is **20.66**.
- 2. The type of corner and location monuments used are as follows: 2" X 2" X 60" wooden post
- 3. The distances in feet between claim corners and to the public land survey monument are as depicted on the map.

2018 JAN 1 1 P 2: 2:

SOLLS WITH SELICE

AMC4481

=

7

When Recorded return to: Golden Keys Exploration LLC P.O. Box 1243 Cottonwood, Arizona, 86326 FEE# 2018000873

OF MOHAVE COUNTY KRISTI BLAIR, COUNTY RECORDER

01/08/2018 11:08 AM Fee: \$10.00

PAGE: 1 of 2

□ Amendment BLM Serial #_____

NOTICE IS HEREBY GIVEN that the **GK 100** lode mining claim has been located by **Golden Keys Exploration LLC** whose current mailing address is

P.O. Box 1243

Cottonwood, Arizona, 86326

The general course of this claim is **North to South** and it is situated in **Mohave** County, Arizona. This claim is **1500** feet in length and **600** feet in width.

20.66 Total Claim Acreage. This claim runs from the location monument on which this location notice is posted on the centerline of the claim approximately 20 feet in a **North** direction to the **North** end line and 1480 feet in a **South** direction to the **South** end line. This claim is marked by six monuments one at each corner and one at the center of each end line of the claim.

The location monument on which this notice is posted is situated within Section 26, Township 14N, Range 11W, Gila Salt River Base and Meridian, Arizona and this claim encompasses portions of the following quarter section(s), section(s), Township(s) and Range(s):

NW1/4 Section 35 T14N R11W

SW1/4 Section 26 T14N R11W

Gila Salt River Base and Meridian, Arizona.

The locality of this claim with reference to some natural object or permanent monument and additional information (if any) concerning its locality are as follows: The northeast corner of the claim is 3868 feet west and 5057 feet south from the surveyed northeast corner of Section 26 T14N R11W Gila Salt River Base and Meridian, Arizona.

The above information is shown on the attached map.

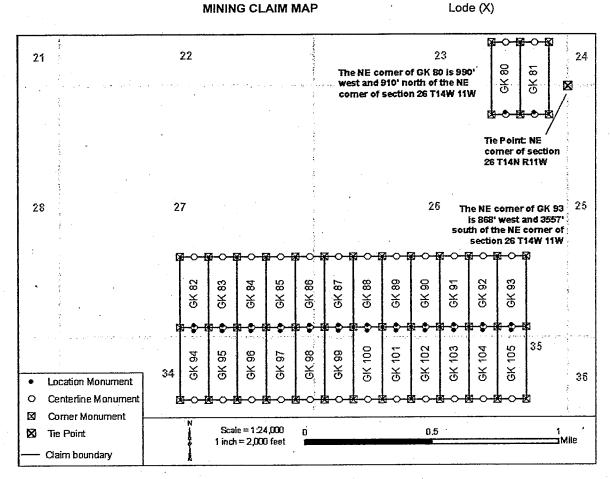
DATED AND POSTED on the ground this _____ day of January 2018.

[] LOCATOR(s) [X] AGENT

Printed Name(s): Stephen McKay

Signature: Stush M Date: 8 January 2018

PHOEMIX, ARIZONA



- 1. The above map depicts the GK 100 mining claim, which is located in Section(s) 35, 26, Township(s), 14N Range(s) 11W, Gila and Salt River Base and Meridian, Mohave County, Arizona. Total Acreage is 20.66.
- 2. The type of corner and location monuments used are as follows: 2" X 2" X 60" wooden post
- 3. The distances in feet between claim corners and to the public land survey monument are as depicted on the map.

PHOENIX, ARIZONA

T

When Recorded return to:
Golden Keys Exploration LLC
P.O. Box 1243
Cottonwood, Arizona, 86326



OFFICIAL RECORDS OF MOHAVE COUNTY KRISTI BLAIR, COUNTY RECORDER

01/08/2018 11:08 AM Fee: \$10.00

PAGE: 1 of 2

LOCATION NOT	CE FOR LODE MINING CLAIM
□ Amendment	BLM Serial #

NOTICE IS HEREBY GIVEN that the **GK 101** lode mining claim has been located by **Golden Keys Exploration LLC** whose current mailing address is

P.O. Box 1243

Cottonwood, Arizona, 86326

The general course of this claim is **North to South** and it is situated in **Mohave** County, Arizona. This claim is **1500** feet in length and **600** feet in width.

20.66 Total Claim Acreage. This claim runs from the location monument on which this location notice is posted on the centerline of the claim approximately 20 feet in a North direction to the North end line and 1480 feet in a South direction to the South end line. This claim is marked by six monuments one at each corner and one at the center of each end line of the claim.

The location monument on which this notice is posted is situated within Section 26, Township 14N, Range 11W, Gila Salt River Base and Meridian, Arizona and this claim encompasses portions of the following quarter section(s), section(s), Township(s) and Range(s):

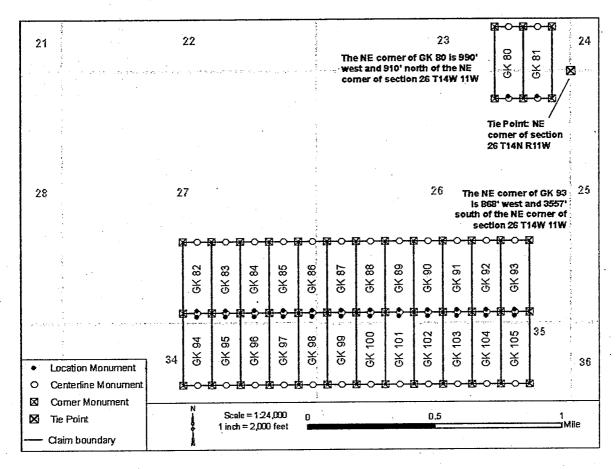
NW1/4 Section 35 T14N R11W SW1/4 Section 26 T14N R11W

Gila Salt River Base and Meridian, Arizona.

The locality of this claim with reference to some natural object or permanent monument and additional information (if any) concerning its locality are as follows: The northeast corner of the claim is 3268 feet west and 5057 feet south from the surveyed northeast corner of Section 26 T14N R11W Gila Salt River Base and Meridian, Arizona.

The above information is shown on the attached map.	Ë	810	
,)		JA] - - : = := := :
DATED AND POSTED on the ground this day of January 2018.	<u>><</u>		26
[]LOCATOR(s) [X] AGENT	<u>≯</u> >	******	
Printed Name(s): Stephen McKay	ZIR	Ū	
	HO.	Ÿ	-n
Signature:	Ji>	23	G

AMC448b4



- 1. The above map depicts the **GK 101** mining claim, which is located in Section(s) **35**, **26**, Township(s), **14N** Range(s) **11W**, Gila and Salt River Base and Meridian, **Mohave** County, Arizona. Total Acreage is **20.66**.
- 2. The type of corner and location monuments used are as follows: 2" X 2" X 60" wooden post
- 3. The distances in feet between claim corners and to the public land survey monument are as depicted on the map.

2018 JAN II P 2: 23 PHOENIX, ARIZONA Y

When Recorded return to:
Golden Keys Exploration LLC
P.O. Box 1243
Cottonwood, Arizona, 86326

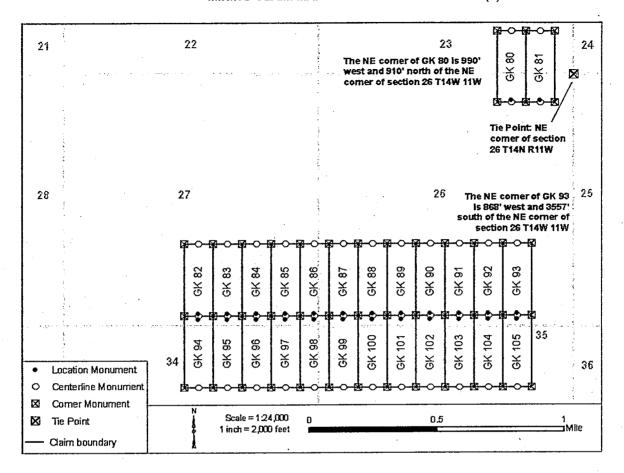
LOCATION NOTICE FOR LODE MINING CLAIM



OFFICIAL RECORDS OF MOHAVE COUNTY KRISTI BLAIR, COUNTY RECORDER

01/08/2018 11:08 AM Fee: \$10.00

□ Amendment BLM Serial #				
NOTICE IS HEREBY GIVEN that the GK 102 lode mining claim has been located by Golden Keys Exploration LLC				
whose current mailing address is				
P.O. Box 1243				
Cottonwood, Arizona, 86326				
The general course of this claim is North to South and it is situated in Mohave County, Arizona. This claim is 1500				
feet in length and 600 feet in width.				
20.66 Total Claim Acreage. This claim runs from the location monument on which this location notice is posted on the				
centerline of the claim approximately 20 feet in a North direction to the North end line and 1480 feet in a South				
direction to the South end line. This claim is marked by six monuments one at each corner and one at the center of				
each end line of the claim.				
The location monument on which this notice is posted is situated within Section 26, Township 14N, Range 11W, Gila				
Salt River Base and Meridian, Arizona and this claim encompasses portions of the following quarter section(s),				
section(s), Township(s) and Range(s):				
NW1/4 Section 35 T14N R11W				
SW1/4 Section 26 T14N R11W				
Gila Salt River Base and Meridian, Arizona.				
The locality of this claim with reference to some natural object or permanent monument and additional information (if				
any) concerning its locality are as follows: The northeast corner of the claim is 2668 feet west and 5057 feet				
south from the surveyed northeast corner of Section 26 T14N R11W Gila Salt River Base and Meridian,				
Arizona.				
Alizona.				
The above information is shown on the attached map.				
DATED AND POSTED on the ground this 4 day of January 2018.				
[] LOCATOR(s) [X] AGENT				
Printed Name(s): Stephen McKay				
DATED AND POSTED on the ground this day of January 2018. [] LOCATOR(s) [X] AGENT Printed Name(s): Stephen McKay Date: 8 January 2018				
Signature:				



- 1. The above map depicts the GK 102 mining claim, which is located in Section(s) 35, 26, Township(s), 14N Range(s) 11W, Gila and Salt River Base and Meridian, Mohave County, Arizona. Total Acreage is 20.66.
- 2. The type of corner and location monuments used are as follows: 2" X 2" X 60" wooden post
- 3. The distances in feet between claim corners and to the public land survey monument are as depicted on the map.

2018 JAN 11 P 2: 23



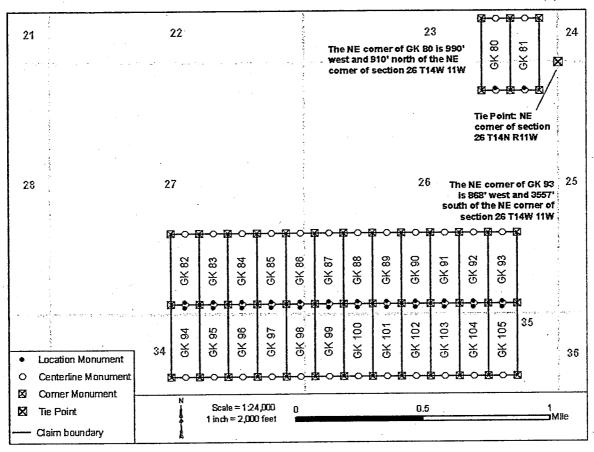
FEE# 2018000876

OFFICIAL RECORDS OF MOHAVE COUNTY KRISTI BLAIR, COUNTY RECORDER

01/08/2018 11:08 AM Fee: \$10.00

PAGE: 1 of 2

LOCATION NOTICE FOR LODE MINING CLAIM		
□ Amendment BLM Serial #		
NOTICE IS HEREBY GIVEN that the GK 103 lode mining claim has been located by Golden K whose current mailing address is P.O. Box 1243	Keys Exploration I	LLC
Cottonwood, Arizona, 86326		
The general course of this claim is North to South and it is situated in Mohave County, Arizon	na. This claim is 15	00
feet in length and 600 feet in width.		
20,66 Total Claim Acreage. This claim runs from the location monument on which this location	notice is posted or	า the
centerline of the claim approximately 20 feet in a North direction to the North end line and 148	80 feet in a South	
direction to the South end line. This claim is marked by six monuments one at each corner and	d one at the center	of
each end line of the claim.		
The location monument on which this notice is posted is situated within Section 26, Township 1	14N, Range 11W, (Gila
Salt River Base and Meridian, Arizona and this claim encompasses portions of the following qu	uarter section(s),	
section(s), Township(s) and Range(s):		
NE1/4 Section 35 T14N R11W		
NW1/4 Section 35 T14N R11W		
SE1/4 Section 26 T14N R11W	e e	
SW1/4 Section 26 T14N R11W		
Gila Salt River Base and Meridian, Arizona.		
The locality of this claim with reference to some natural object or permanent monument and ad	dditional informatior	n (if
any) concerning its locality are as follows: The northeast corner of the claim is 2068 feet we	est and 5057 feet	
south from the surveyed northeast corner of Section 26 T14N R11W Gila Salt River Base	e and Meridian,	
Arizona.	•	
The above information is shown on the attached map.		
,	H	
DATED AND POSTED on the ground this day of January 2018.	NAC INGO	-
[]LOCATOR(s) [X] AGENT		ร์
Printed Name(s): Stephen McKay		1
Signature: January 2018 Signature: 9 January 2018	RECEIVED 2018 JAN I I P 2: PHOEMIX, ARIZON	i ;



- 1. The above map depicts the **GK 103** mining claim, which is located in Section(s) **35**, **26**, Township(s), **14N** Range(s) **11W**, Gila and Salt River Base and Meridian, **Mohave** County, Arizona. Total Acreage is **20.66**.
- 2. The type of corner and location monuments used are as follows: 2" X 2" X 60" wooden post
- 3. The distances in feet between claim corners and to the public land survey monument are as depicted on the map.

V

When Recorded return to:
Golden Keys Exploration LLC
P.O. Box 1243
Cottonwood, Arizona, 86326

□ Amendment

P.O. Box 1243

LOCATION NOTICE FOR LODE MINING CLAIM

BLM Serial #

whose current mailing address is

Cottonwood, Arizona, 86326

each end line of the claim.

feat in length and 600 feet in width.



OFFICIAL RECORDS OF MOHAVE COUNTY KRISTI BLAIR, COUNTY RECORDER



01/08/2018 11:08 AM Fee: \$10.00

PAGE: 1 of 2

section(s), Township(s) and Range(s):	•		
NE1/4 Section 35 T14N R11W			
SE1/4 Section 26 T14N R11W			
Cile Call Diver Dags and Martillan Advance			
Gila Salt River Base and Meridian, Arizona.			
The locality of this claim with reference to some natural object or permanent monument an	d additiona	ıl inform	ation (if
any) concerning its locality are as follows: The northeast corner of the claim is 1468 fee	t west and	5057 f	eet
south from the surveyed northeast corner of Section 26 T14N R11W Gila Salt River E	3ase and N	/leridia	ı,
Arizona.		•	· C23
	<u></u>	2	1,42
The above information is shown on the attached map.	2	<u>~</u>	
/	IOENIX.	JAN	- 122 122 123 124
DATED AND POSTED on the ground this day of January 2018.	莱		
[]LOCATOR(s) [X] AGENT	AR	-13	16
Printed Name(s): Stephen McKay	172	Ų	- E
	ARIZOHA	Š	77
	2		14

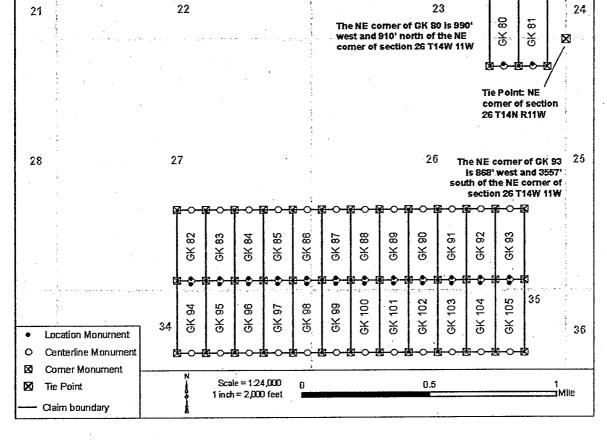
NOTICE IS HEREBY GIVEN that the GK 104 lode mining claim has been located by Golden Keys Exploration LLC

The general course of this claim is North to South and it is situated in Mohave County, Arizona. This claim is 1500

20.66 Total Claim Acreage. This claim runs from the location monument on which this location notice is posted on the centerline of the claim approximately 20 feet in a North direction to the North end line and 1480 feet in a South direction to the South end line. This claim is marked by six monuments one at each corner and one at the center of

The location monument on which this notice is posted is situated within Section 26, Township 14N, Range 11W, Gila

Salt River Base and Meridian, Arizona and this claim encompasses portions of the following quarter section(s),



- 1. The above map depicts the **GK 104** mining claim, which is located in Section(s) **35**, **26**, Township(s), **14N** Range(s) **11W**, Gila and Salt River Base and Meridian, **Mohave** County, Arizona. Total Acreage is **20.66**.
- 2. The type of corner and location monuments used are as follows: 2" X 2" X 60" wooden post
- 3. The distances in feet between claim corners and to the public land survey monument are as depicted on the map.

FFICIAL RECORDS
F MOHAVE COUNTY
RISTI BLAIR

01/08/2018 11:08 AM Fee: \$10.00

RECORDER

PAGE: 1 of 2

When Recorded return to:
Golden Keys Exploration LLC
P.O. Box 1243
Cottonwood, Arizona, 86326

LOCATION NO	LICE FOR LODE	WIINING CLAIN
□ Amendment	BLM Serial #	

NOTICE IS HEREBY GIVEN that the **GK 105** lode mining claim has been located by **Golden Keys Exploration LLC** whose current mailing address is

P.O. Box 1243

Cottonwood, Arizona, 86326

The general course of this claim is **North to South** and it is situated in **Mohave** County, Arizona. This claim is **1500** feet in length and **600** feet in width.

20.66 Total Claim Acreage. This claim runs from the location monument on which this location notice is posted on the centerline of the claim approximately 20 feet in a North direction to the North end line and 1480 feet in a South direction to the South end line. This claim is marked by six monuments one at each corner and one at the center of each end line of the claim.

The location monument on which this notice is posted is situated within Section 26, Township 14N, Range 11W, Gila Salt River Base and Meridian, Arizona and this claim encompasses portions of the following quarter section(s), section(s), Township(s) and Range(s):

NE1/4 Section 35 T14N R11W

SE1/4 Section 26 T14N R11W

Gila Salt River Base and Meridian, Arizona.

The locality of this claim with reference to some natural object or permanent monument and additional information (if any) concerning its locality are as follows: The northeast corner of the claim is 868 feet west and 5057 feet south from the surveyed northeast corner of Section 26 T14N R11W Gila Salt River Base and Meridian, Arizona.

The above information is shown on the attached map.

DATED AND POSTED on the ground this 4 day of January 2018.

[]LOCATOR(s) [X] AGENT

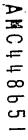
Printed Name(s): Stephen McKay

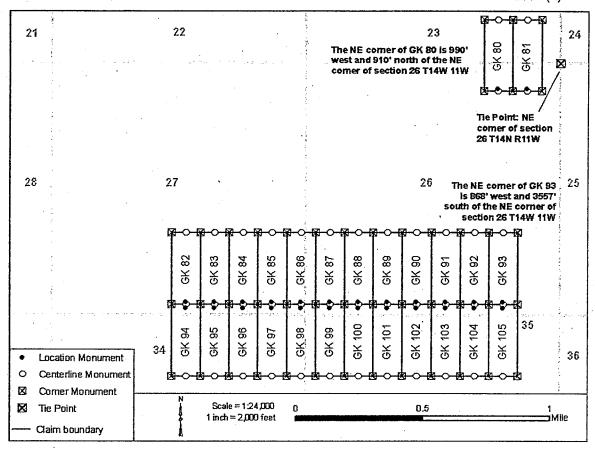
Signature: Stalm Mb Date: 8 January 201

2018 JAN II P 2: 2:

BLM AT STATE OFFICE

AMC448651





- 1. The above map depicts the **GK 105** mining claim, which is located in Section(s) **35**, **26**, Township(s), **14N** Range(s) **11W**, Gila and Salt River Base and Meridian, **Mohave** County, Arizona. Total Acreage is **20.66**.
- 2. The type of corner and location monuments used are as follows: 2" X 2" X 60" wooden post
- 3. The distances in feet between claim corners and to the public land survey monument are as depicted on the map.

2018 JAN I I P 2: 23

7

he a

When Recorded return to: Golden Keys Exploration LLC P.O. Box 1243 Cottonwood, Arizona, 86326 FEE# 2018000879

OFFICIAL RECORDS
OF MOHAVE COUNTY
KRISTI BLAIR,
COUNTY RECORDER

01/08/2018 11:08 AM Fee: \$10.00

PAGE: 1 of 2

		 	 	
LOCATION NOT	TICE FOR LODE MINING CLAIM			
□ Amendment	BLM Serial #	·		

NOTICE IS HEREBY GIVEN that the **GK 106** lode mining claim has been located by **Golden Keys Exploration LLC** whose current mailing address is

P.O. Box 1243

Cottonwood, Arizona, 86326

The general course of this claim is **North to South** and it is situated in **Mohave** County, Arizona. This claim is **1500** feet in length and **600** feet in width.

20.66 Total Claim Acreage. This claim runs from the location monument on which this location notice is posted on the centerline of the claim approximately 20 feet in a South direction to the South end line and 1480 feet in a North direction to the North end line. This claim is marked by six monuments one at each corner and one at the center of each end line of the claim.

The location monument on which this notice is posted is situated within Section 30, Township 14N, Range 10W, Gila Salt River Base and Meridian, Arizona and this claim encompasses portions of the following quarter section(s), section(s), Township(s) and Range(s):

NE1/4 Section 25 T14N R11W NW1/4 Section 30 T14N R10W SE1/4 Section 25 T14N R11W SW1/4 Section 30 T14N R10W

Gila Salt River Base and Meridian, Arizona.

The locality of this claim with reference to some natural object or permanent monument and additional information (if any) concerning its locality are as follows: The northeast corner of the claim is 330 feet east and 7948 feet north from the surveyed northeast corner of Section 1 T13N R11W Gila Salt River Base and Meridian, Arizona.

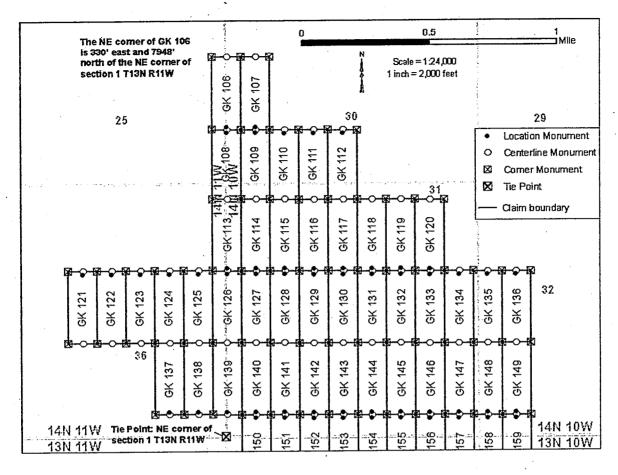
The above information is shown on the attached map.

DATED AND POSTED on the ground this _____ day of January 2018.

[] LOCATOR(s) [X] AGENT

Printed Name(s): Stephen McKay

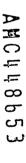
Date: ______ January 2018



- 1. The above map depicts the **GK 106** mining claim, which is located in Section(s) **25**, **30**, Township(s), **14N**Range(s) **10W**, **11W**, Gila and Salt River Base and Meridian, **Mohave** County, Arizona. Total Acreage is **20.66**.
- 2. The type of corner and location monuments used are as follows: 2" X 2" X 60" wooden post
- 3. The distances in feet between claim corners and to the public land survey monument are as depicted on the map.

PHOENIX, ARIZONA

BPW VS ALMED DELIGE





□ Amendment

P.O. Box 1243

LOCATION NOTICE FOR LODE MINING CLAIM

BLM Serial #_

whose current mailing address is

Cottonwood, Arizona, 86326

feet in length and 600 feet in width.

FEE# 2018000880

OFFICIAL RECORDS OF MOHAVE COUNTY KRISTI BLAIR, COUNTY RECORDER

01/08/2018 11:08 AM Fee: \$10.00

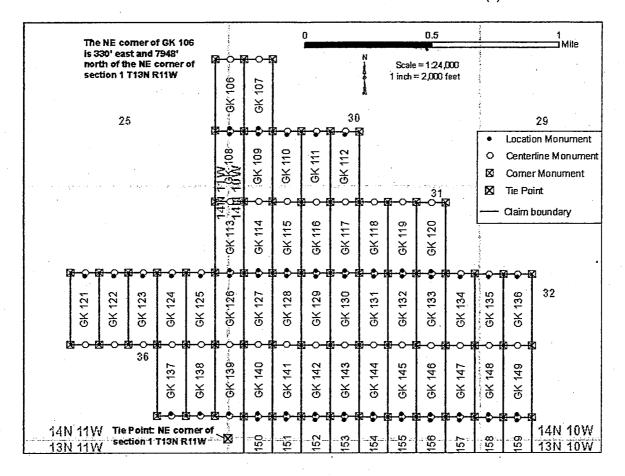
PAGE: 1 of 2

each end line of the claim.
The location monument on which this notice is posted is situated within Section 30, Township 14N, Range 10W, Gila
Salt River Base and Meridian, Arizona and this claim encompasses portions of the following quarter section(s),
section(s), Township(s) and Range(s):
NW1/4 Section 30 T14N R10W
SW1/4 Section 30 T14N R10W
Gila Salt River Base and Meridian, Arizona.
The locality of this claim with reference to some natural object or permanent monument and additional information (if
, in the form of the first of t
any) concerning its locality are as follows: The northeast corner of the claim is 930 feet east and 7948 feet north
·
any) concerning its locality are as follows: The northeast corner of the claim is 930 feet east and 7948 feet north
any) concerning its locality are as follows: The northeast corner of the claim is 930 feet east and 7948 feet north
any) concerning its locality are as follows: The northeast corner of the claim is 930 feet east and 7948 feet north from the surveyed northeast corner of Section 1 T13N R11W Gila Salt River Base and Meridian, Arizona. The above information is shown on the attached map.
any) concerning its locality are as follows: The northeast corner of the claim is 930 feet east and 7948 feet north from the surveyed northeast corner of Section 1 T13N R11W Gila Salt River Base and Meridian, Arizona. The above information is shown on the attached map.
any) concerning its locality are as follows: The northeast corner of the claim is 930 feet east and 7948 feet north from the surveyed northeast corner of Section 1 T13N R11W Gila Salt River Base and Meridian, Arizona. The above information is shown on the attached map.
any) concerning its locality are as follows: The northeast corner of the claim is 930 feet east and 7948 feet north from the surveyed northeast corner of Section 1 T13N R11W Gila Salt River Base and Meridian, Arizona. The above information is shown on the attached map.
any) concerning its locality are as follows: The northeast corner of the claim is 930 feet east and 7948 feet north from the surveyed northeast corner of Section 1 T13N R11W Gila Salt River Base and Meridian, Arizona. The above information is shown on the attached map.
any) concerning its locality are as follows: The northeast corner of the claim is 930 feet east and 7948 feet north from the surveyed northeast corner of Section 1 T13N R11W Gila Salt River Base and Meridian, Arizona. The above information is shown on the attached map.
any) concerning its locality are as follows: The northeast corner of the claim is 930 feet east and 7948 feet north from the surveyed northeast corner of Section 1 T13N R11W Gila Salt River Base and Meridian, Arizona. The above information is shown on the attached map. DATED AND POSTED on the ground this odd day of January 2018. [] LOCATOR(s) [X] AGENT Printed Name(s): Stephen McKay

NOTICE IS HEREBY GIVEN that the GK 107 lode mining claim has been located by Golden Keys Exploration LLC

The general course of this claim is North to South and it is situated in Mohave County, Arizona. This claim is 1500

20.66 Total Claim Acreage. This claim runs from the location monument on which this location notice is posted on the centerline of the claim approximately 20 feet in a South direction to the South end line and 1480 feet in a North direction to the North end line. This claim is marked by six monuments one at each corner and one at the center of



- The above map depicts the GK 107 mining claim, which is located in Section(s) 30, Township(s), 14N Range(s)
 10W, Gila and Salt River Base and Meridian, Mohave County, Arizona. Total Acreage is 20.66.
- 2. The type of corner and location monuments used are as follows: 2" X 2" X 60" wooden post
- 3. The distances in feet between claim corners and to the public land survey monument are as depicted on the map.

2018 JAN III P 2: 24 PHOENIX, ARIZONA





OFFICIAL RECORDS OF MOHAVE COUNTY KRISTI BLAIR, COUNTY RECORDER



01/08/2018 11:08 AM Fee: \$10.00

PAGE: 1 of 2

				 	
LOCATION NOT	ICE FOR LODE MINING CLA	MIM ·			
□ Amendment	BLM Serial #	-			

NOTICE IS HEREBY GIVEN that the **GK 108** lode mining claim has been located by **Golden Keys Exploration LLC** whose current mailing address is

P.O. Box 1243

Cottonwood, Arizona, 86326

The general course of this claim is **North to South** and it is situated in **Mohave** County, Arizona. This claim is **1470** feet in length and **600** feet in width.

20.25 Total Claim Acreage. This claim runs from the location monument on which this location notice is posted on the centerline of the claim approximately 20 feet in a North direction to the North end line and 1450 feet in a South direction to the South end line. This claim is marked by six monuments one at each corner and one at the center of each end line of the claim.

The location monument on which this notice is posted is situated within Section 30, Township 14N, Range 10W, Gila Salt River Base and Meridian, Arizona and this claim encompasses portions of the following quarter section(s), section(s), Township(s) and Range(s):

NE1/4 Section 36 T14N R11W NW1/4 Section 31 T14N R10W SE1/4 Section 25 T14N R11W

SW1/4 Section 30 T14N R10W

Gila Salt River Base and Meridian, Arizona.

The locality of this claim with reference to some natural object or permanent monument and additional information (if any) concerning its locality are as follows: The northeast corner of the claim is 330 feet east and 6448 feet north from the surveyed northeast corner of Section 1 T13N R11W Gila Salt River Base and Meridian, Arizona.

The above information is shown on the attached map.

DATED AND POSTED on the ground this **3**6 day of **January 2018**.

[] LOCATOR(s) [X] AGENT

Printed Name(s): Stephen McKay

Signature: / (gels //)

Date: 8 January 2018

PHOENIX, ARIZONA

BLM AT STATE OFFICE

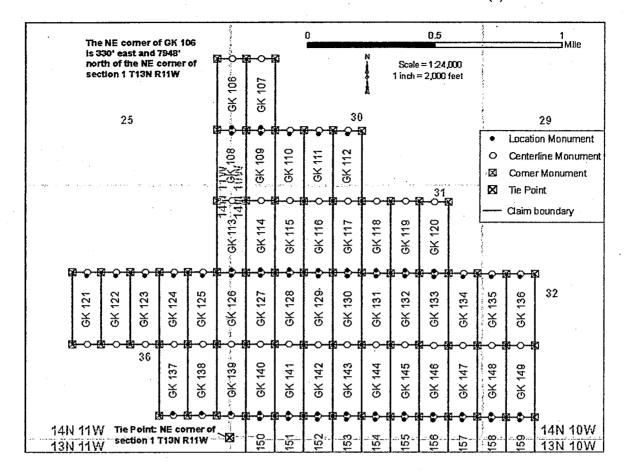
IX.

 \bigcirc

8 11 11

5

__



- 1. The above map depicts the **GK** 108 mining claim, which is located in Section(s) 36, 31, 25, 30, Township(s), 14N Range(s) 10W, 11W, Gila and Salt River Base and Meridian, Mohave County, Arizona. Total Acreage is 20.25.
- 2. The type of comer and location monuments used are as follows: 2" X 2" X 60" wooden post
- 3. The distances in feet between claim corners and to the public land survey monument are as depicted on the map.

PHOENIX, ARIZONA

2018 JAN | 1 | P 2: 2 u

AMC448655

7

When Recorded return to:
Golden Keys Exploration LLC
P.O. Box 1243
Cottonwood, Arizona, 86326

Amendment

P.O. Box 1243

LOCATION NOTICE FOR LODE MINING CLAIM

BLM Serial #

whose current mailing address is

Cottonwood, Arizona, 86326

each end line of the claim.

feet in length and 600 feet in width.



OFFICIAL RECORDS OF MOHAVE COUNTY KRISTI BLAIR, COUNTY RECORDER

01/08/2018 11:08 AM Fee: \$10.00

PAGE: 1 of 2

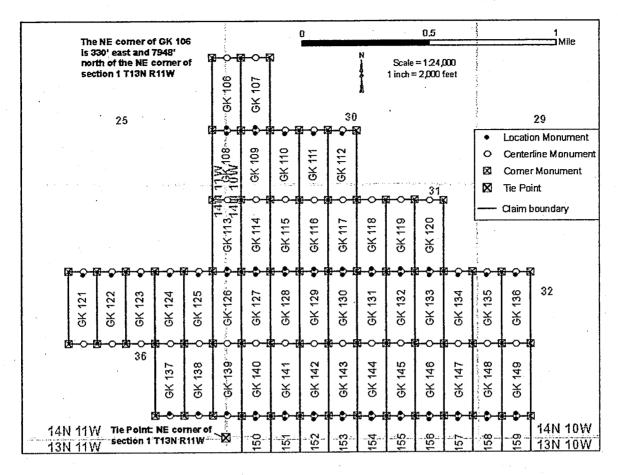
section(s), Township(s) and Range(s):		
NW1/4 Section 31 T14N R10W		
SW1/4 Section 30 T14N R10W		
		•
Gila Salt River Base and Meridian, Arizona.		
The locality of this claim with reference to some natural object or permanent me	onument and additi	onal information (if
any) concerning its locality are as follows: The northeast corner of the claim	is 930 feet east an	d 6448 feet north
from the surveyed northeast corner of Section 1 T13N R11W Gila Salt Rive	er Base and Merid	ian, Arizona.
	~~~	
The above information is shown on the attached map.		<b>2018</b>
<b>X</b>	<u>rij</u>	JAN A
DATED AND POSTED on the ground this <b>26</b> day of <b>January 2018</b> .	HOENIX	
[]LOCATOR(s) [X] AGENT	<u>&gt;</u>	
Printed Name(s): Stephen McKay	712	<b>T</b>
	ARIZON/	<b>₩</b>
Cinnatura & Little TIII Data: 8 January 20	10	No

NOTICE IS HEREBY GIVEN that the GK 109 lode mining claim has been located by Golden Keys Exploration LLC

The general course of this claim is North to South and it is situated in Mohave County, Arizona. This claim is 1470

20.25 Total Claim Acreage. This claim runs from the location monument on which this location notice is posted on the centerline of the claim approximately 20 feet in a North direction to the North end line and 1450 feet in a South direction to the South end line. This claim is marked by six monuments one at each corner and one at the center of

The location monument on which this notice is posted is situated within Section 30, Township 14N, Range 10W, Gila Salt River Base and Meridian, Arizona and this claim encompasses portions of the following quarter section(s),



- 1. The above map depicts the **GK 109** mining claim, which is located in Section(s) **31**, **30**, Township(s), **14N** Range(s) **10W**, Gila and Salt River Base and Meridian, **Mohave** County, Arizona. Total Acreage is **20.25**.
- 2. The type of corner and location monuments used are as follows: 2" X 2" X 60" wooden post
- 3. The distances in feet between claim corners and to the public land survey monument are as depicted on the map.

PHOENIX, ARIZONA

BUM AS STATE DEFICE

AMC448656

When Recorded return to: Golden Keys Exploration LLC P.O. Box 1243 Cottonwood, Arizona, 86326 FEE# 2018000883

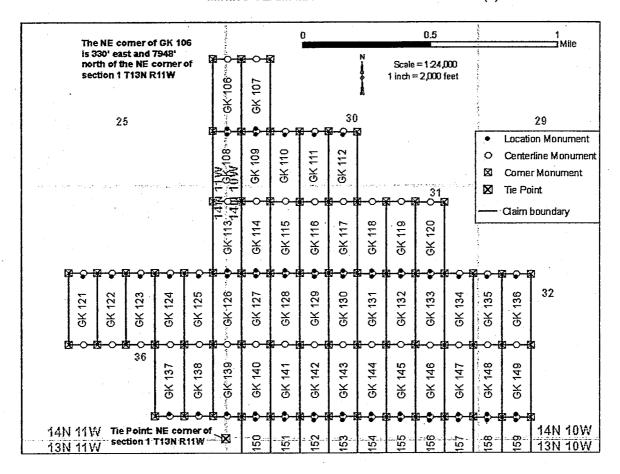
OFFICIAL RECORDS OF MOHAVE COUNTY KRISTI BLAIR, COUNTY RECORDER

01/08/2018 11:08 AM Fee: \$10.00

PAGE: 1 of 2

			-	
LOCATION NO	TICE FOR LODE MINING CLAIM			
□ Amendment	BLM Serial #			
			•	
NOTICE IS HER	REBY GIVEN that the <b>GK 110</b> lode mining clair	n has been located by <b>Gol</b>	den Keys I	Exploration LLC
whose current n	nailing address is			
P.O. Box 1243				
Cottonwood, A	Arizona, 86326			
The general cou	urse of this claim is <b>North to South</b> and it is sit	uated in <b>Mohave</b> County, A	Arizona. Th	is claim is 1470
feet in length ar	nd 600 feet in width.			•
20.25 Total Clai	im Acreage. This claim runs from the location n	nonument on which this loc	ation notice	e is posted on the
	e claim approximately 20 feet in a North direction	and the second s		
direction to the	South end line. This claim is marked by six mo	numents one at each come	er and one	at the center of
each end line of				
	onument on which this notice is posted is situat			
Salt River Base	and Meridian, Arizona and this claim encompa	sses portions of the followi	ng quarter	section(s),
• •	nship(s) and Range(s):			
NW1/4 Section	31 T14N R10W			
SW1/4 Section	30 T14N R10W			
	•			
	Base and Meridian, Arizona.			
	his claim with reference to some natural object			
	g its locality are as follows: The northeast corr			
from the surve	eyed northeast corner of Section 1 T13N R11	W Gila Salt River Base at	na Meridia	n, Arizona.
The above infor	rmation is shown on the attached map.			<b>201</b>
DATED AND P	OSTED on the ground this day of Janua	nry 2018.	PHOENIX, AR	MAL BIGG
[]LOCATOR(s			₹ .	三 / / / / / / / / / / / / / / / / / / /
••	s): Stephen MçKay		Σ. Σ.	

January 2018



- 1. The above map depicts the **GK 110** mining claim, which is located in Section(s) **31, 30,** Township(s), **14N** Range(s) **10W**, Gila and Salt River Base and Meridian, **Mohave** County, Arizona. Total Acreage is **20.25**.
- 2. The type of corner and location monuments used are as follows: 2" X 2" X 60" wooden post
- 3. The distances in feet between claim corners and to the public land survey monument are as depicted on the map.

2018 JAN 11 P 2: 24
PHOENIX, ARIZONA

AMC44865

When Recorded return to: Golden Keys Exploration LLC P.O. Box 1243 Cottonwood, Arizona, 86326

□ Amendment

P.O. Box 1243

LOCATION NOTICE FOR LODE MINING CLAIM

BLM Serial #_

whose current mailing address is

Cottonwood, Arizona, 86326

each end line of the claim.

feet in length and 600 feet in width.



OFFICIAL RECORDS OF MOHAVE COUNTY KRISTI BLAIR, COUNTY RECORDER



01/08/2018 11:08 AM Fee: \$10.00

PAGE: 1 of 2

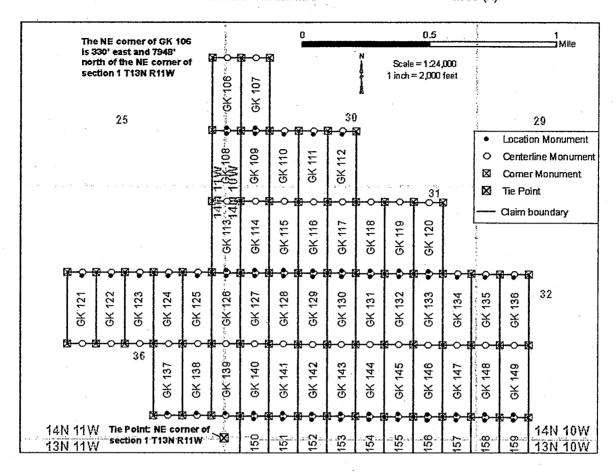
section(s), Township(s) and Range(s):	
NW1/4 Section 31 T14N R10W	
SW1/4 Section 30 T14N R10W	
Gila Salt River Base and Meridian, Arizona.	
The locality of this claim with reference to some natural object or permanent monument at	ind additional information (if
any) concerning its locality are as follows: The northeast corner of the claim is 2130 fee	et east and 6448 feet north
from the surveyed northeast corner of Section 1 T13N R11W Gila Salt River Base ar	nd Meridian, Arizona.
	2018 2018
The above information is shown on the attached map.	(L)
DATED AND POSTED on the ground this <u>o</u> day of <b>January 2018</b> .	- ≥<- = BA
[] LOCATOR(s) [X] AGENT	
Printed Name(s): Stephen McKay	ARIZ U
111-11	
Signature: Signature: 8 January 2018	D N 5

NOTICE IS HEREBY GIVEN that the GK 111 lode mining claim has been located by Golden Keys Exploration LLC

The general course of this claim is North to South and it is situated in Mohave County, Arizona. This claim is 1470

20.25 Total Claim Acreage. This claim runs from the location monument on which this location notice is posted on the centerline of the claim approximately 20 feet in a North direction to the North end line and 1450 feet in a South direction to the South end line. This claim is marked by six monuments one at each corner and one at the center of

The location monument on which this notice is posted is situated within Section 30, Township 14N, Range 10W, Gila Salt River Base and Meridian, Arizona and this claim encompasses portions of the following guarter section(s),



- 1. The above map depicts the **GK 111** mining claim, which is located in Section(s) **31**, **30**, Township(s), **14N** Range(s) **10W**, Gila and Salt River Base and Meridian, **Mohave** County, Arizona. Total Acreage is **20.25**.
- 2. The type of comer and location monuments used are as follows: 2" X 2" X 60" wooden post
- 3. The distances in feet between claim corners and to the public land survey monument are as depicted on the map.

PHOENIX, ARIZON,

UM AT STATE OFFICE



When Recorded return to:
Golden Keys Exploration LLC
P.O. Box 1243
Cottonwood, Arizona, 86326



OFFICIAL RECORDS OF MOHAVE COUNTY KRISTI BLAIR, COUNTY RECORDER

01/08/2018 11:08 AM Fee: \$10.00

PAGE: 1 of 2

LOCATION NO	TICE FOR LODE MINING CLAIM		
□ Amendment	BLM Serial #		•

NOTICE IS HEREBY GIVEN that the **GK 112** lode mining claim has been located by **Golden Keys Exploration LLC** whose current mailing address is

P.O. Box 1243

Cottonwood, Arizona, 86326

The general course of this claim is **North to South** and it is situated in **Mohave** County, Arizona. This claim is **1470** feet in length and **600** feet in width.

20.25 Total Claim Acreage. This claim runs from the location monument on which this location notice is posted on the centerline of the claim approximately 20 feet in a North direction to the North end line and 1450 feet in a South direction to the South end line. This claim is marked by six monuments one at each corner and one at the center of each end line of the claim.

The location monument on which this notice is posted is situated within Section 30, Township 14N, Range 10W, Gila Salt River Base and Meridian, Arizona and this claim encompasses portions of the following quarter section(s), section(s), Township(s) and Range(s):

NE1/4 Section 31 T14N R10W

NW1/4 Section 31 T14N R10W

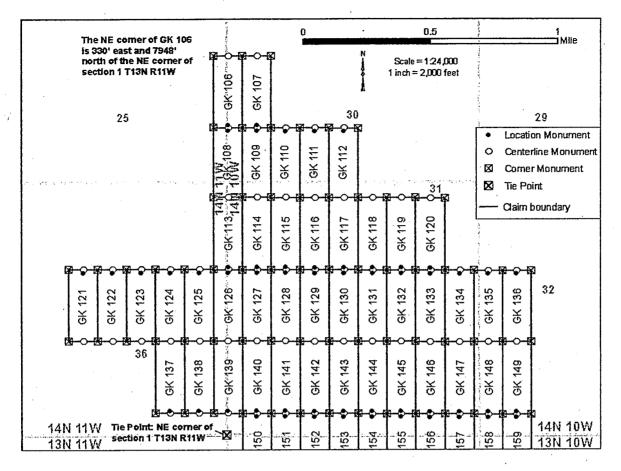
SE1/4 Section 30 T14N R10W

SW1/4 Section 30 T14N R10W

Gila Salt River Base and Meridian, Arizona.

The locality of this claim with reference to some natural object or permanent monument and additional information (if any) concerning its locality are as follows: The northeast corner of the claim is 2730 feet east and 6448 feet north from the surveyed northeast corner of Section 1 T13N R11W Gila Salt River Base and Meridian, Arizona.

The above information is shown on the attached map.	OH.	2018	-
DATED AND POSTED on the ground this day of January 2018.		JAN	ं सू
[]LOCATOR(s) [X] AGENT	<u>~</u>		- E
Printed Name(s): Stephen McKay	A.R.I.Z	דז	
Signature: Signature: Date: 8 January 2018	ZONA	2: 25	OFFICE



- 1. The above map depicts the **GK 112** mining claim, which is located in Section(s) **31**, **30**, Township(s), **14N** Range(s) **10W**, Gila and Salt River Base and Meridian, **Mohave** County, Arizona. Total Acreage is **20.25**.
- 2. The type of corner and location monuments used are as follows: 2" X 2" X 60" wooden post
- 3. The distances in feet between claim corners and to the public land survey monument are as depicted on the map.

2018 JAN 11 P 2: 25





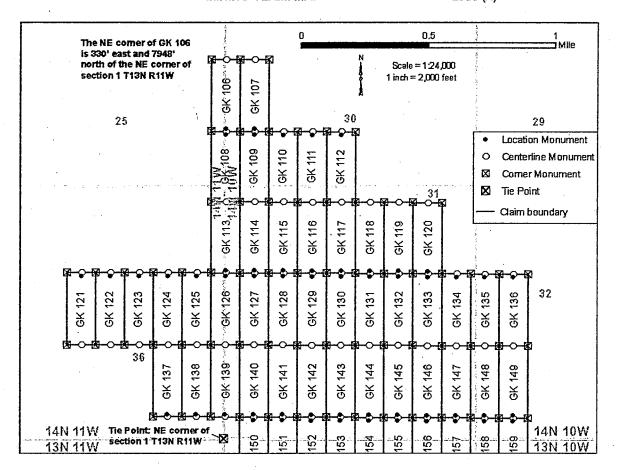
OFFICIAL RECORDS OF MOHAVE COUNTY KRISTI BLAIR, COUNTY RECORDER



01/08/2018 11:08 AM Fee: \$10.00

PAGE: 1 of 2

LOCATION NOTICE FOR LODE MINING CLAIM		-	
□ Amendment BLM Serial #			
NOTICE IS HEREBY GIVEN that the <b>GK 113</b> lode mining claim has been located by <b>Gold</b> .	en Keys	Explor	ation LLC
whose current mailing address is	_		•
P.O. Box 1243			
Cottonwood, Arizona, 86326			
The general course of this claim is North to South and it is situated in Mohave County, Ar	izona. T	his clain	n is <b>1500</b>
feet in length and 600 feet in width.			
20.66 Total Claim Acreage. This claim runs from the location monument on which this loca	tion notic	ce is po	sted on the
centerline of the claim approximately 20 feet in a South direction to the South end line and	i 1480 fe	et in a l	North
direction to the North end line. This claim is marked by six monuments one at each corner	and one	at the	center of
each end line of the claim.			
The location monument on which this notice is posted is situated within Section 31, Townsl	nip <b>14N</b> ,	Range	<b>10W</b> , Gila
Salt River Base and Meridian, Arizona and this claim encompasses portions of the following	g quarte	r section	า(ธ),
section(s), Township(s) and Range(s):	4.4		
NE1/4 Section 36 T14N R11W			
NW1/4 Section 31 T14N R10W			
		,	
Gila Salt River Base and Meridian, Arizona.			
The locality of this claim with reference to some natural object or permanent monument and			
any) concerning its locality are as follows: The northeast corner of the claim is 330 feet			
from the surveyed northeast corner of Section 1 T13N R11W Gila Salt River Base and		an, Ariz	ona.
	101	- ==	<b></b>
The above information is shown on the attached map.		MA	ीं ह्या
	><		26
DATED AND POSTED on the ground this day of January 2018.	AR		===
[] LOCATOR(s) [X] AGENT	7	ט־	- S
Printed Name(s): Stephen McKay	HOENIX. ARIZONA	Ü	Ħ
1-1 -M/m 8	11.24	25	E
Signature: ( // //// ) Date: () January 2018			



- 1. The above map depicts the **GK 113** mining claim, which is located in Section(s) **36, 31,** Township(s), **14N**Range(s) **10W, 11W,** Gila and Salt River Base and Meridian, **Mohave** County, Arizona. Total Acreage is **20.66**.
- 2. The type of corner and location monuments used are as follows: 2" X 2" X 60" wooden post
- 3. The distances in feet between claim corners and to the public land survey monument are as depicted on the map.

2010 JAN I I P 2: 25



OFFICIAL RECORDS OF MOHAVE COUNTY KRISTI BLAIR, COUNTY RECORDER



01/08/2018 11:08 AM Fee: \$10.00

PAGE: 1 of 2

LOCATION NOTICE FOR LODE MINING CLAIM
□ Amendment BLM Serial #
NOTICE IS HEREBY GIVEN that the GK 114 lode mining claim has been located by Golden Keys Exploration LLC whose current mailing address is  P.O. Box 1243  Cottonwood, Arizona, 86326  The general course of this claim is North to South and it is situated in Mohave County, Arizona. This claim is 1500 feet in length and 600 feet in width.  20.66 Total Claim Acreage. This claim runs from the location monument on which this location notice is posted on the centerline of the claim approximately 20 feet in a South direction to the South end line and 1480 feet in a North
direction to the <b>North</b> end line. This claim is marked by six monuments one at each corner and one at the center of
each end line of the claim.
The location monument on which this notice is posted is situated within Section 31, Township 14N, Range 10W, Gila
Salt River Base and Meridian, Arizona and this claim encompasses portions of the following quarter section(s),
section(s), Township(s) and Range(s):
NW1/4 Section 31 T14N R10W
Cile Selt Biver Bose and Maridian Arizona
The locality of this claim with reference to some natural object or permanent monument and additional information (if
any) concerning its locality are as follows: The northeast corner of the claim is 930 feet east and 4978 feet north
from the surveyed northeast corner of Section 1 T13N R11W Gila Salt River Base and Meridian, Arizona.
0
The above information is shown on the attached map.
DATED AND POSTED on the ground this
[] LOCATOR(s) [X] AGENT
Printed Name(s): Stephen McKay
Signature:



 $\sigma$ 

σ

		e NE c 330' ea			106	ne stroke had			0				0.5				1 Mile
	no	rth of to	the NE T13N	come	r of	-GK-106	GK 107 O			3(	N and a second		e = 1.24 = 2,000		Activities to the second of	:	
		_	•			<b>₽-\$-</b> 1	<b>\$−\$</b> ~	<b>₽-</b> ₽-I	<del></del>		- ₽ .					Locat	29 ion Monument
						8	60	5	₽	112	1				0		on monument edine Monument
						逐	GK 109	9K 110	9 <del>K</del> 11	<u> </u>	l				Ø		er Monument
			*				**************************************			[ ° .			31	2 2 5 2 _	×	Tie P	pint
					. '	<b>1 2</b>								Î		Claim	boundary
						GK 1131	GX 114	GK 115	GK 116	1117	118	119	120		;		
						ठें	용	용	욧	욧	용	욧	욧		1		
.		<del>                                     </del>	<del>        </del>	<b>P-</b>	<b>F</b> -\$-1	<b></b>	-\$-		0- <b>-</b> \$[		-	<b>₽</b> - <b>\$</b> -€		- Q-E	<del> </del>	<b>7-</b>	<b>\$</b> 1
. '	121	122	123	124	125	26	127	128	129	130	. =	132	133	134	135	136	32
	₩ 1	용 1	<del>9</del>	9K 1	₩ 7	GK-126	9K 1	9 <del>X</del>	9 <del>.</del>	<u> </u>	9K 13	9K 13	욧 1	9X 13	용 13	9 <del>,</del> 13	
			[ .	[ ].	[ ° .		۳ 		U.	ပ	Θ	ဗ	ဗ	ပ	ပ	Ø	
		<del></del>	36					9-O-E				B-0-B	<del>1</del> 0 - 6		-0-1		
				137	138	GK 139™	140	141	142	143	144	145	146	GK 147	148	149	
				용	용	훳	욧	욧	용	욧	욧	糸	뀾	용	충	쏤	
				<u> </u>	 \$ -0-		0 <b>-</b> 0 - 10	₽-\$-6	9-\$-5	8- <b>-</b>		g@5	<u>0</u> — <b>€</b> >—5	B-&-5	2 <b>-8</b> -5	1-&-F	
	J 11 W			NE co T13N F	mer of	- <b>X</b>	150	2	52	53	54	55	9.		8		14N 10W
131	111W	2				ž	15	135	15	15	15	15	156	157	158	159	13N 10W

- The above map depicts the GK 114 mining claim, which is located in Section(s) 31, Township(s), 14N Range(s)
   Gila and Salt River Base and Meridian, Mohave County, Arizona. Total Acreage is 20.66.
- 2. The type of corner and location monuments used are as follows: 2" X 2" X 60" wooden post
- 3. The distances in feet between claim corners and to the public land survey monument are as depicted on the map.

2018 JAN 11 P 2:25

AMC448661

When Recorded return to:
Golden Keys Exploration LLC
P.O. Box 1243
Cottonwood, Arizona, 86326



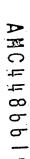
OFFICIAL RECORDS OF MOHAVE COUNTY KRISTI BLAIR, COUNTY RECORDER

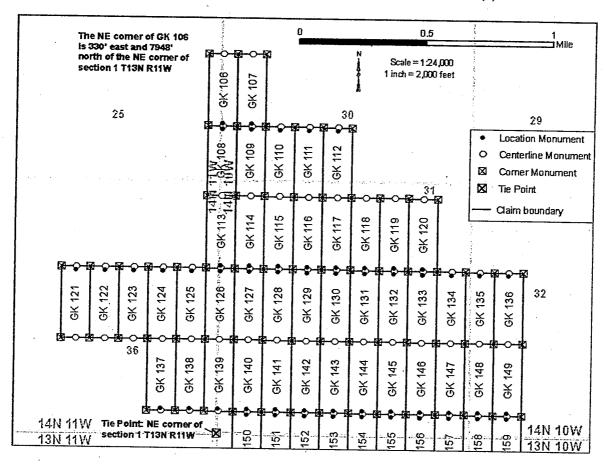


01/08/2018 11:08 AM Fee: \$10.00

PAGE: 1 of 2

LOCATION NOTICE FOR LODE MINING CLAIM			
□ Amendment BLM Serial #		•	
NOTICE IS HEREBY GIVEN that the <b>GK 115</b> lode mining claim has been located by <b>G</b> whose current mailing address is <b>P.O. Box 1243</b>	olden Key	/s Expl	oration LLC
Cottonwood, Arizona, 86326			
The general course of this claim is <b>North to South</b> and it is situated in <b>Mohave</b> County feet in length and <b>600</b> feet in width.	, Arizona.	This cla	aim is <b>1500</b>
20.66 Total Claim Acreage. This claim runs from the location monument on which this leader centerline of the claim approximately 20 feet in a South direction to the South end line direction to the North end line. This claim is marked by six monuments one at each coreach end line of the claim. The location monument on which this notice is posted is situated within Section 31, Tower the state of the claim.	and 1480 ner and or	feet in a	e North e center of
Salt River Base and Meridian, Arizona and this claim encompasses portions of the followsection(s), Township(s) and Range(s):			
NW1/4 Section 31 T14N R10W			
Gila Salt River Base and Meridian, Arizona.			
The locality of this claim with reference to some natural object or permanent monument	and addition	onal inf	ormation (if
any) concerning its locality are as follows: The northeast corner of the claim is 1530 f			
from the surveyed northeast corner of Section 1 T13N R11W Gila Salt River Base			
The above information is shown on the attached map.			
DATED AND POSTED on the ground this day of January 2018.	5 ₂ )	20	<u>p</u> 2
[]LOCATOR(s) [X] AGENT	(2)	<u>~</u>	X
Printed Name(s): Stephen McKay	2	MAK	्रिस
Signature: Date: 8 January 2018	ENIX; ARIZON	P 2:	CEIVED
	-		<u> </u>





- The above map depicts the GK 115 mining claim, which is located in Section(s) 31, Township(s), 14N Range(s)
   Gila and Salt River Base and Meridian, Mohave County, Arizona. Total Acreage is 20.66.
- 2. The type of corner and location monuments used are as follows: 2" X 2" X 60" wooden post
- 3. The distances in feet between claim corners and to the public land survey monument are as depicted on the map.

2018 JAN 1 1 P 2: 2
PHOENIX, ARIZONA

AMC448bb2

7

When Recorded return to: Golden Keys Exploration LLC P.O. Box 1243 Cottonwood, Arizona, 86326



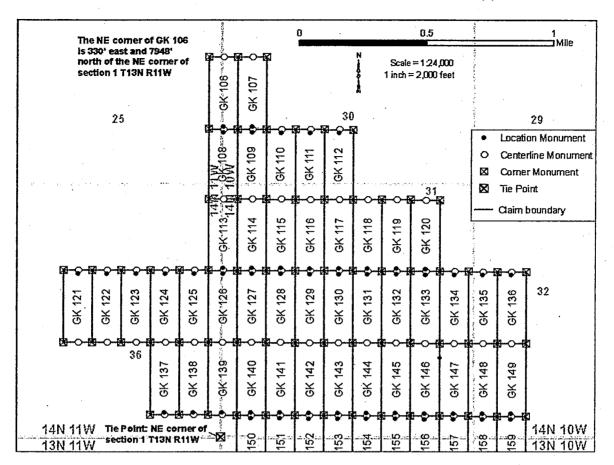
OFFICIAL RECORDS OF MOHAVE COUNTY KRISTI BLAIR, COUNTY RECORDER



01/08/2018 11:08 AM Fee: \$10.00

PAGE: 1 of 2

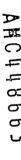
LOCATION NOTICE	FOR LODE MINING	CLAIM					
□ Amendment BLI	VI Serial #						
NOTICE IS HEREBY whose current mailing	GIVEN that the <b>GK 1</b> 9 address is	16 lode mining clai	m has been loca	ited by Golde	en Key	s Expl	oration LLC
P.O. Box 1243							
Cottonwood, Arizon	a, 86326						
The general course of feet in length and 600	f this claim is <b>North t</b> o feet in width.	South and it is si	tuated in <b>Moh</b> av	e County, Ar	izona. 7	This cla	im is <b>1500</b>
centerline of the claim direction to the <b>North</b> each end line of the c The location monume	nt on which this notice Meridian, Arizona and t s) and Range(s):	et in a <b>South</b> direct s marked by six mo	ion to the South numents one at ed within Section	end line and each corner	1480 f and on nip 14N	eet in a e at the , Rang	a North e center of e 10W, Gila
		·					,
	•						
Gila Salt River Base a	and Meridian, Arizona.	•	•				
	im with reference to so		or permanent m	onument and	d additio	onal inf	ormation (if
•	cality are as follows: T	•					
from the surveyed n							
The above information	n is shown on the attac	ched map.			PHO	2018	<u> </u>
DATED AND POSTE	O on the ground this	day of <b>Janu</b> a	ary 2018.		HOENIX, ARIZOI	JAN	75- 7-17-20 7-17-17-18-18-18-18-18-18-18-18-18-18-18-18-18-
[]LOCATOR(s) [X]	4GENT			•	<i>*</i>		
Printed Name(s): Step	ohen McKay				野	777	15
I fam.	11/4	D-4-1 8	Innuar : 00	40	HOZ	·5	



- 1. The above map depicts the **GK 116** mining claim, which is located in Section(s) **31**, Township(s), **14N** Range(s) **10W**, Gila and Salt River Base and Meridian, **Mohave** County, Arizona. Total Acreage is **20.66**.
- 2. The type of corner and location monuments used are as follows: 2" X 2" X 60" wooden post
- 3. The distances in feet between claim corners and to the public land survey monument are as depicted on the map.

BUM AN STATE OFFICE

2018 JAN 11 P 2: 25

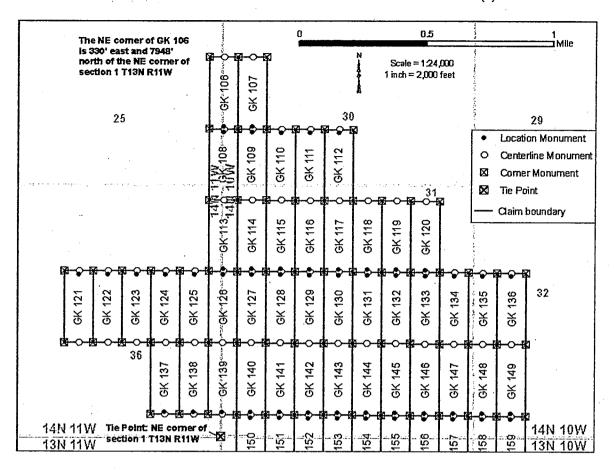




OFFICIAL RECORDS OF MOHAVE COUNTY KRISTI BLAIR, COUNTY RECORDER

01/08/2018 11:08 AM Fee: \$10.00

	PAGE: 1 of	2
LOCATION NOTICE FOR LODE MINING CLAIM		
□ Amendment BLM Serial #		
NOTICE IS HEREBY GIVEN that the GK 117 lode mining claim has been	en located by Golde	n Keys Exploration LLC
whose current mailing address is		
P.O. Box 1243		
Cottonwood, Arizona, 86326		
The general course of this claim is North to South and it is situated in N	<b>Nohave</b> County, Ariz	ona. This claim is 1500
feet in length and 600 feet in width.		
20.66 Total Claim Acreage. This claim runs from the location monument	on which this locati	on notice is posted on the
centerline of the claim approximately 20 feet in a South direction to the	South end line and	1480 feet in a North
direction to the North end line. This claim is marked by six monuments of	one at each corner a	and one at the center of
each end line of the claim.		
The location monument on which this notice is posted is situated within	Section <b>31,</b> Townshi	p <b>14N</b> , Range <b>10W</b> , Gila
Salt River Base and Meridian, Arizona and this claim encompasses port	ions of the following	quarter section(s),
section(s), Township(s) and Range(s):	•	
NE1/4 Section 31 T14N R10W		
NW1/4 Section 31 T14N R10W	1	· · ·
		· · ·
	•	
Gila Salt River Base and Meridian, Arizona.		•
The locality of this claim with reference to some natural object or permar	nent monument and	additional information (if
any) concerning its locality are as follows: The northeast corner of the	claim is 2730 feet	east and 4978 feet north
from the surveyed northeast corner of Section 1 T13N R11W Gila S	alt River Base and	Meridian, Arizona.
		,
The above information is shown on the attached map.		<b>2 2 2</b>
<b>2-</b> -	,	RECEIVAT AN II
DATED AND POSTED on the ground this day of January 2018.		
[] LOCATOR(s) [X] AGENT		<u>&gt; − 20</u>
Printed Name(s): Stephen McKay	4	A Z



- 1. The above map depicts the **GK 117** mining claim, which is located in Section(s) **31**, Township(s), **14N** Range(s) **10W**, Gila and Salt River Base and Meridian, **Mohave** County, Arizona. Total Acreage is **20.66**.
- 2. The type of corner and location monuments used are as follows: 2" X 2" X 60" wooden post
- 3. The distances in feet between claim corners and to the public land survey monument are as depicted on the map.

BLM AN STANF DEFICE

2018 JAN 11 P 2: 26

PHOENIX ARIZONA

7

FEE# 2018000891

OFFICIAL RECORDS
OF MOHAVE COUNTY
KRISTI BLAIR,
COUNTY RECORDER

01/08/2018 11:08 AM Fee: \$10.00

PAGE: 1 of 2

When Recorded return to: Golden Keys Exploration LLC P.O. Box 1243 Cottonwood, Arizona, 86326

LOCATION NOTICE FOR LODE MINING CLAIM	LOCATION	NOTICE	FOR LODE	MINING	CLAIM
---------------------------------------	----------	--------	----------	--------	-------

□ Amendment BLM Serial #____

NOTICE IS HEREBY GIVEN that the **GK 118** lode mining claim has been located by **Golden Keys Exploration LLC** whose current mailing address is

P.O. Box 1243

Cottonwood, Arizona, 86326

The general course of this claim is **North to South** and it is situated in **Mohave** County, Arizona. This claim is **1500** feet in length and **600** feet in width.

20.66 Total Claim Acreage. This claim runs from the location monument on which this location notice is posted on the centerline of the claim approximately 20 feet in a South direction to the South end line and 1480 feet in a North direction to the North end line. This claim is marked by six monuments one at each corner and one at the center of each end line of the claim.

The location monument on which this notice is posted is situated within Section 31, Township 14N, Range 10W, Gila Salt River Base and Meridian, Arizona and this claim encompasses portions of the following quarter section(s), section(s), Township(s) and Range(s):

NE1/4 Section 31 T14N R10W

Gila Salt River Base and Meridian, Arizona.

The locality of this claim with reference to some natural object or permanent monument and additional information (if any) concerning its locality are as follows: The northeast corner of the claim is 3330 feet east and 4978 feet north from the surveyed northeast corner of Section 1 T13N R11W Gila Salt River Base and Meridian, Arizona.

The above information is shown on the attached map.

DATED AND POSTED on the ground this 2 day of January 2018.

[]LOCATOR(s) [X] AGENT

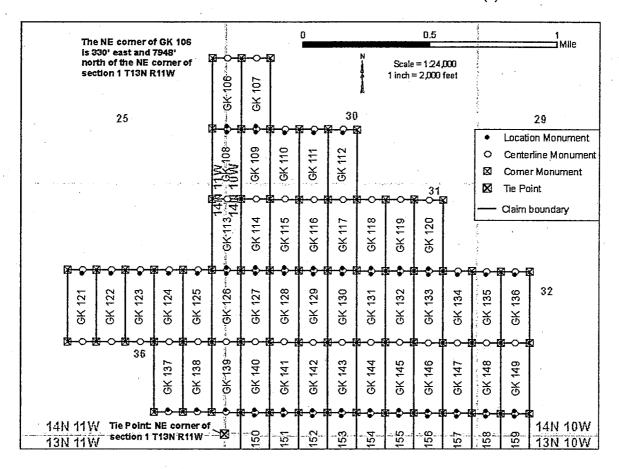
Printed Name(s): Stephen McKay

Signature: Stylu Mb Date: 8

HOENIX, ARIZONA

DLM ATTENT OFFICE

AMC44866



- The above map depicts the GK 118 mining claim, which is located in Section(s) 31, Township(s), 14N Range(s)
   10W, Gila and Salt River Base and Meridian, Mohave County, Arizona. Total Acreage is 20.66.
- 2. The type of corner and location monuments used are as follows: 2" X 2" X 60" wooden post
- 3. The distances in feet between claim corners and to the public land survey monument are as depicted on the map.

2018 JAN III 🟱 2: 26 PHOENIX, ARIZONA

When Recorded return to: Golden Keys Exploration LLC EE# 2018000892 Cottonwood, Arizona, 86326 OFFICIAL RECORDS OF MOHAVE COUNTY

> 01/08/2018 11:08 AM Fee: \$10.00

PAGE: 1 of 2

STI BLAIR COUNTY RECORDER

LOCATION	NOTICE	<b>FOR</b>	LODE	MINING	CLAIM
----------	--------	------------	------	--------	-------

□ Amendment BLM Serial #

NOTICE IS HEREBY GIVEN that the GK 119 lode mining claim has been located by Golden Keys Exploration LLC whose current mailing address is

P.O. Box 1243

P.O. Box 1243

Cottonwood, Arizona, 86326

The general course of this claim is North to South and it is situated in Mohave County, Arizona. This claim is 1500 feet in length and 600 feet in width.

20.66 Total Claim Acreage. This claim runs from the location monument on which this location notice is posted on the centerline of the claim approximately 20 feet in a South direction to the South end line and 1480 feet in a North direction to the North end line. This claim is marked by six monuments one at each corner and one at the center of each end line of the claim.

The location monument on which this notice is posted is situated within Section 31, Township 14N, Range 10W, Gila Salt River Base and Meridian, Arizona and this claim encompasses portions of the following quarter section(s), section(s), Township(s) and Range(s):

NE1/4 Section 31 T14N R10W

Gila Salt River Base and Meridian, Arizona.

The locality of this claim with reference to some natural object or permanent monument and additional information (if any) concerning its locality are as follows: The northeast corner of the claim is 3930 feet east and 4978 feet north from the surveyed northeast corner of Section 1 T13N R11W Gila Salt River Base and Meridian, Arizona.

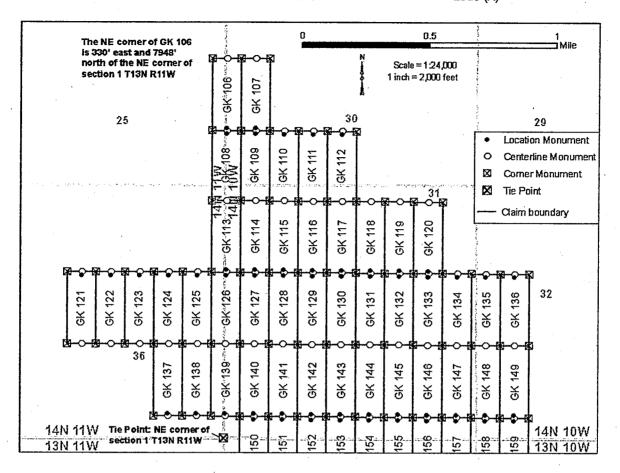
The above information is shown on the attached map.

DATED AND POSTED on the ground this 5 day of January 2018.

[] LOCATOR(s) [X] AGENT

Printed Name(s): Stephen McKay

325  $\bigcirc$  $\infty$ 



- 1. The above map depicts the **GK 119** mining claim, which is located in Section(s) 31, Township(s), 14N Range(s) 10W, Gila and Salt River Base and Meridian, **Mohave** County, Arizona. Total Acreage is 20.66.
- 2. The type of corner and location monuments used are as follows: 2" X 2" X 60" wooden post
- 3. The distances in feet between claim corners and to the public land survey monument are as depicted on the map.

PHOEMIX, ARIZONA

BUM A A STATE OFFICE





OFFICIAL RECORDS OF MOHAVE COUNTY KRISTI BLAIR, COUNTY RECORDER

01/08/2018 11:08 AM Fee: \$10.00

PAGE: 1 of 2

LOCATION NOT	TICE FOR LODE MINING CLAIM	ı	
□ Amendment	BLM Serial #		

NOTICE IS HEREBY GIVEN that the **GK 120** lode mining claim has been located by **Golden Keys Exploration LLC** whose current mailing address is

P.O. Box 1243

## Cottonwood, Arizona, 86326

The general course of this claim is **North to South** and it is situated in **Mohave** County, Arizona. This claim is **1500** feet in length and **600** feet in width.

20.66 Total Claim Acreage. This claim runs from the location monument on which this location notice is posted on the centerline of the claim approximately 20 feet in a South direction to the South end line and 1480 feet in a North direction to the North end line. This claim is marked by six monuments one at each corner and one at the center of each end line of the claim.

The location monument on which this notice is posted is situated within Section 31, Township 14N, Range 10W, Gila Salt River Base and Meridian, Arizona and this claim encompasses portions of the following quarter section(s), section(s), Township(s) and Range(s):

NE1/4 Section 31 T14N R10W

Gila Salt River Base and Meridian, Arizona.

The locality of this claim with reference to some natural object or permanent monument and additional information (if any) concerning its locality are as follows: The northeast corner of the claim is 4530 feet east and 4978 feet north from the surveyed northeast corner of Section 1 T13N R11W Gila Salt River Base and Meridian, Arizona.

The above information is shown on the attached map.

DATED AND POSTED on the ground this 5 day of January 2018.

[] LOCATOR(s) [X] AGENT

Printed Name(s): Stephen McKay

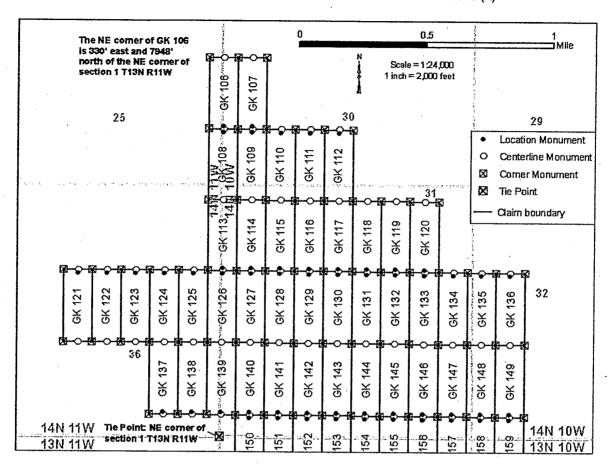
Signature: Stylin MKg

Date: <u>8</u> January 2018

2018 JAN | 1 P 2: 2 E

A M C 4 4 8 b b b

 $\sigma$ 



- 1. The above map depicts the **GK 120** mining claim, which is located in Section(s) 31, Township(s), 14N Range(s) 10W, Gila and Salt River Base and Meridian, **Mohave** County, Arizona. Total Acreage is 20.66.
- 2. The type of corner and location monuments used are as follows: 2" X 2" X 60" wooden post
- 3. The distances in feet between claim corners and to the public land survey monument are as depicted on the map.

BLM AT STATE SEFICE

2018 JAN 11 P 2: 26

PHOENIX ARIZONA

7

AMC448bb7

When Recorded return to: Golden Keys Exploration LLC P.O. Box 1243 Cottonwood, Arizona, 86326 FEE# 2018000894

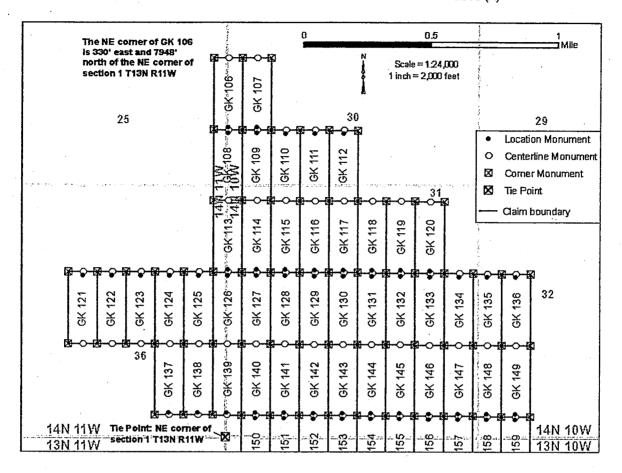
OFFICIAL RECORDS OF MOHAVE COUNTY KRISTI BLAIR, COUNTY RECORDER

01/08/2018 11:08 AM Fee: \$10.00

PAGE: 1 of 2

LOCATION NOTICE FOR LODE MINING CLAIM	
□ Amendment BLM Serial #	
NOTICE IS LIEDEDY CIVEN that the CV 404 lade mining plains has been leasted by C	alden Kens Menten (1 en 11
NOTICE IS HEREBY GIVEN that the GK 121 lode mining claim has been located by Go	olden Keys Exploration LL
whose current mailing address is	
P.O. Box 1243	
Cottonwood, Arizona, 86326	. Admin - This status to 4500
The general course of this claim is North to South and it is situated in Mohave County,	, Arizona. I nis claim is 1500
feet in length and 600 feet in width.	
20.66 Total Claim Acreage. This claim runs from the location monument on which this locenterline of the claim approximately 20 feet in a North direction to the North end line a	•
direction to the South end line. This claim is marked by six monuments one at each cor	
each end line of the claim.	nor and one at the center of
The location monument on which this notice is posted is situated within Section 36, Tow	vnship 14N. Range 11W. Gil
Salt River Base and Meridian, Arizona and this claim encompasses portions of the follow	- · · ·
section(s), Township(s) and Range(s):	3 4(-y)
NW1/4 Section 36 T14N R11W	•
SW1/4 Section 36 T14N R11W	
Gila Salt River Base and Meridian, Arizona.	•
The locality of this claim with reference to some natural object or permanent monument	and additional information (i
any) concerning its locality are as follows: The northeast corner of the claim is 2670 f	feet west and 3478 feet
north from the surveyed northeast corner of Section 1 T13N R11W Gila Salt River	Base and Meridian,
Arizona.	
The characteristics is characteristics and the attached area	
The above information is shown on the attached map.	CT2
DATED AND POSTED on the ground this 5 day of January 2018.	
[] LOCATOR(s) [X] AGENT	
Printed Name(s): Stephen McKay	
011	≥ - 55
Signature: Date: 8 January 2018	RECEIVED RECEIVED OF  MAZ STATE OF  MHOENIX. ARIZO
	中でゴ





- 1. The above map depicts the **GK 121** mining claim, which is located in Section(s) **36**, Township(s), **14N** Range(s) **11W**, Gila and Salt River Base and Meridian, **Mohave** County, Arizona. Total Acreage is **20.66**.
- 2. The type of corner and location monuments used are as follows: 2" X 2" X 60" wooden post
- 3. The distances in feet between claim corners and to the public land survey monument are as depicted on the map.

2018 JAN I I P 2: 26

AM Fee: \$10.00

OFFICIAL RECORDS OF MOHAVE COUNTY KRISTI BLAIR, COUNTY RECORDER

01/08/2018 11:08 AM Fee:

PAGE: 1 of 2

when Recorded return to:
Golden Keys Exploration LLC
P.O. Box 1243
Cottonwood, Arizona, 86326

•	PHOE: 1 Of 2
LOCATION NO	TICE FOR LODE MINING CLAIM
□ Amendment	BLM Serial #
NOTICE IS HER	REBY GIVEN that the GK 122 lode mining claim has been located by Golden Keys Exploration LLC
whose current n	nailing address is
P.O. Box 1243	
Cottonwood, A	rizona, 86326
The general cou	urse of this claim is North to South and it is situated in Mohave County, Arizona. This claim is 1500
feet in length an	d 600 feet in width.
20.66 Total Clai	m Acreage. This claim runs from the location monument on which this location notice is posted on the

centerline of the claim approximately 20 feet in a North direction to the North end line and 1480 feet in a South direction to the South end line. This claim is marked by six monuments one at each corner and one at the center of each end line of the claim.

The location monument on which this notice is posted is situated within Section 36, Township 14N, Range 11W, Gila Salt River Base and Meridian, Arizona and this claim encompasses portions of the following quarter section(s), section(s), Township(s) and Range(s):

NE1/4 Section 36 T14N R11W

NW1/4 Section 36 T14N R11W

SE1/4 Section 36 T14N R11W

SW1/4 Section 36 T14N R11W

Gila Salt River Base and Meridian, Arizona.

The locality of this claim with reference to some natural object or permanent monument and additional information (if any) concerning its locality are as follows: The northeast corner of the claim is 2070 feet west and 3478 feet north from the surveyed northeast corner of Section 1 T13N R11W Gila Salt River Base and Meridian,

Arizona.

The above information is shown on the attached map.

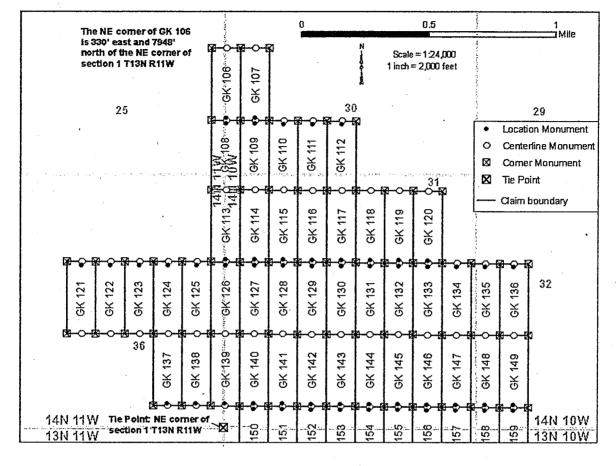
DATED AND POSTED on the ground this 5 day of January 2018

[] LOCATOR(s) [X] AGENT

Printed Name(s): Stephen McKay

Signature: Stylen Manager 201

AMC448bb8



- 1. The above map depicts the **GK 122** mining claim, which is located in Section(s) **36**, Township(s), **14N** Range(s) **11W**, Gila and Salt River Base and Meridian, **Mohave** County, Arizona. Total Acreage is **20.66**.
- 2. The type of corner and location monuments used are as follows: 2" X 2" X 60" wooden post
- 3. The distances in feet between claim corners and to the public land survey monument are as depicted on the map.

BLH AZ STATE OFFICE

2018 JAN 11 P 2: 27

PHOENIX, ARIZONA



When Recorded return to: Golden Keys Exploration LLC P.O. Box 1243 Cottonwood, Arizona, 86326



OFFICIAL RECORDS OF MOHAVE COUNTY KRISTI BLAIR, COUNTY RECORDER

01/08/2018 11:08 AM Fee: \$10.00

PAGE: 1 of 2

	***************************************	 <del></del>	 —
LOCATION NOT	FICE FOR LODE MINING CLAIM		
□ Amendment	BLM Serial #		

NOTICE IS HEREBY GIVEN that the **GK 123** lode mining claim has been located by **Golden Keys Exploration LLC** whose current mailing address is

P.O. Box 1243

Cottonwood, Arizona, 86326

The general course of this claim is **North to South** and it is situated in **Mohave** County, Arizona. This claim is **1500** feet in length and **600** feet in width.

20.66 Total Claim Acreage. This claim runs from the location monument on which this location notice is posted on the centerline of the claim approximately 20 feet in a North direction to the North end line and 1480 feet in a South direction to the South end line. This claim is marked by six monuments one at each corner and one at the center of each end line of the claim.

The location monument on which this notice is posted is situated within Section 36, Township 14N, Range 11W, Gila Salt River Base and Meridian, Arizona and this claim encompasses portions of the following quarter section(s), section(s), Township(s) and Range(s):

NE1/4 Section 36 T14N R11W

SE1/4 Section 36 T14N R11W

Gila Salt River Base and Meridian, Arizona.

The locality of this claim with reference to some natural object or permanent monument and additional information (if any) concerning its locality are as follows: The northeast corner of the claim is 1470 feet west and 3478 feet north from the surveyed northeast corner of Section 1 T13N R11W Gila Salt River Base and Meridian, Arizona.

The above information is shown on the attached map.

DATED AND POSTED on the ground this ____ day of January 2018.

[] LOCATOR(s) [X] AGENT

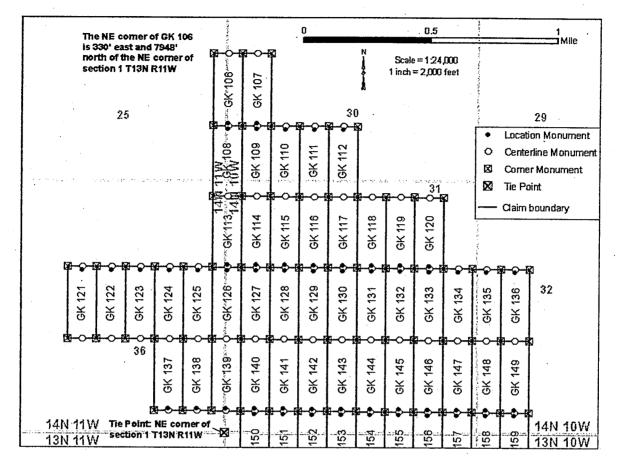
Printed Name(s): Stephen McKay

Signature: _______ Date: 8 _____ January 201

PHOENIX, ARIZONA

BUN AS STATE OFFICE

AMC448669



- 1. The above map depicts the **GK 123** mining claim, which is located in Section(s) **36**, Township(s), **14N** Range(s) **11W**, Gila and Salt River Base and Meridian, **Mohave** County, Arizona. Total Acreage is **20.66**.
- 2. The type of corner and location monuments used are as follows: 2" X 2" X 60" wooden post
- 3. The distances in feet between claim corners and to the public land survey monument are as depicted on the map.

BLM AN STATE OFFICE

2018 JAN 11 P 2: 27

PHOENIX, ARIZONA

2

When Recorded return to:
Golden Keys Exploration LLC
P.O. Box 1243
Cottonwood, Arizona, 86326

FEE# 2018000897

OFFICIAL RECORDS OF MOHAVE COUNTY KRISTI BLAIR, COUNTY RECORDER

01/08/2018 11:08 AM Fee: \$10.00

PAGE: 1 of 2

LOCATION NOT	CE FOR LODE MINING CLAIM			
□ Amendment	BLM Serial #			

NOTICE IS HEREBY GIVEN that the **GK 124** lode mining claim has been located by **Golden Keys Exploration LLC** whose current mailing address is

P.O. Box 1243

Cottonwood, Arizona, 86326

The general course of this claim is **North to South** and it is situated in **Mohave** County, Arizona. This claim is **1500** feet in length and **600** feet in width.

20.66 Total Claim Acreage. This claim runs from the location monument on which this location notice is posted on the centerline of the claim approximately 20 feet in a North direction to the North end line and 1480 feet in a South direction to the South end line. This claim is marked by six monuments one at each corner and one at the center of each end line of the claim.

The location monument on which this notice is posted is situated within Section 36, Township 14N, Range 11W, Gila Salt River Base and Meridian, Arizona and this claim encompasses portions of the following quarter section(s), section(s), Township(s) and Range(s):

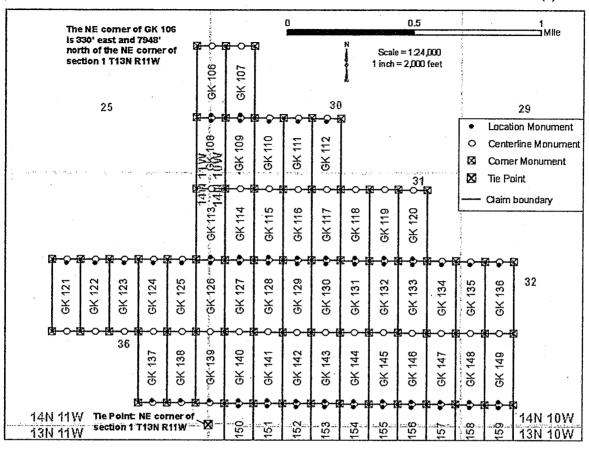
NE1/4 Section 36 T14N R11W

SE1/4 Section 36 T14N R11W

Gila Salt River Base and Meridian, Arizona.

The locality of this claim with reference to some natural object or permanent monument and additional information (if any) concerning its locality are as follows: The northeast corner of the claim is 870 feet west and 3478 feet north from the surveyed northeast corner of Section 1 T13N R11W Gila Salt River Base and Meridian, Arizona.

The above information is shown on the attached map.	Š	8	
		J.	े. े. इ.स
DATED AND POSTED on the ground this day of January 2018.	$\overline{\mathbf{x}}$		300 100 100 100 100 100 100 100 100 100
[] LOCATOR(s) [X] AGENT	$\geq$		
Printed Name(s): Stephen McKay	RIZ	Ū	
		₩.	77
Signature: 8 January 2018	$\triangleright$	N	ਨ



- The above map depicts the GK 124 mining claim, which is located in Section(s) 36, Township(s), 14N Range(s)
   11W, Gila and Salt River Base and Meridian, Mohave County, Arizona. Total Acreage is 20.66.
- 2. The type of corner and location monuments used are as follows: 2" X 2" X 60" wooden post
- 3. The distances in feet between claim corners and to the public land survey monument are as depicted on the map.

2018 JAN | | 1 12 2: 27

When Recorded return to: Golden Keys Exploration LLC P.O. Box 1243 Cottonwood, Arizona, 86326

□ Amendment

P.O. Box 1243

LOCATION NOTICE FOR LODE MINING CLAIM

BLM Serial #_

whose current mailing address is

Cottonwood, Arizona, 86326

feet in length and 600 feet in width.

OFFICIAL RECORDS OF MOHAVE COUNTY KRISTI BLAIR, COUNTY RECORDER

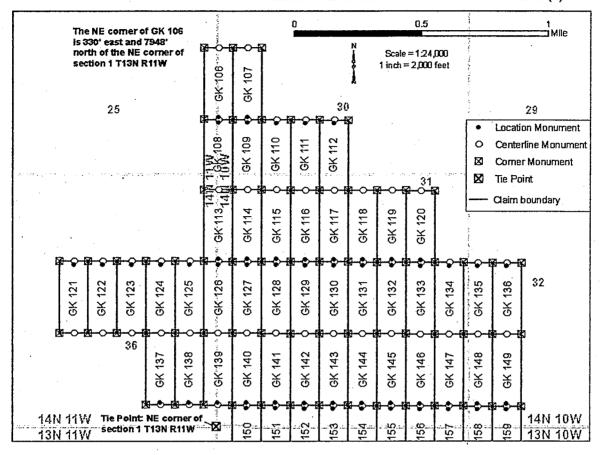
01/08/2018 11:08 AM Fee: \$10.00

PAGE: 1 of 2

20.66 Total Claim Acreage. This claim runs from the location monument on which this l	ocation not	tice is p	osted on	the
centerline of the claim approximately 20 feet in a North direction to the North end line	and <b>1480</b> f	eet in a	South	
direction to the <b>South</b> end line. This claim is marked by six monuments one at each co	rner and or	ne at th	e center	of
each end line of the claim.				
The location monument on which this notice is posted is situated within Section 36, To	vnship 14N	l, Rang	e 11W, G	ila
Salt River Base and Meridian, Arizona and this claim encompasses portions of the follo	wing quart	er secti	on(s),	
section(s), Township(s) and Range(s):				
NE1/4 Section 36 T14N R11W				
SE1/4 Section 36 T14N R11W				
Gila Salt River Base and Meridian, Arizona.				
The locality of this claim with reference to some natural object or permanent monumen	t and additi	onal inf	ormation	(if
any) concerning its locality are as follows: The northeast corner of the claim is 270 fo	et west a	nd 3478	3 feet no	rth
from the surveyed northeast corner of Section 1 T13N R11W Gila Salt River Base	and Meric	lian, Ar	izona.	
The above information is shown on the attached map.		·		
			1773	
DATED AND POSTED on the ground this 5 day of <b>January 2018</b> .	<u> </u>	2016		
] LOCATOR(s) [X] AGENT	0 E	1 I NYF 9102	7-	
Printed Name(s): Stephen McKay	25	Z		
	· ·			
Signature: Date: S January 2018	2	Ū	₽¥	
V - 0 - 0 - 0 - 0 - 0 - 0 - 0 - 0 - 0 -	PHOENIX, ARIZONA	<i>?</i> :		
		2	30.15	
·	•	•	P-14	

NOTICE IS HEREBY GIVEN that the GK 125 lode mining claim has been located by Golden Keys Exploration LLC

The general course of this claim is North to South and it is situated in Mohave County, Arizona. This claim is 1500



- 1. The above map depicts the **GK 125** mining claim, which is located in Section(s) **36**, Township(s), **14N** Range(s) **11W**, Gila and Salt River Base and Meridian, **Mohave** County, Arizona. Total Acreage is **20.66**.
- 2. The type of corner and location monuments used are as follows: 2" X 2" X 60" wooden post
- 3. The distances in feet between claim corners and to the public land survey monument are as depicted on the map.

PHOEKIX, ARIZONA

2

AMC44867

When Recorded return to: Golden Keys Exploration LLC P.O. Box 1243 Cottonwood, Arizona, 86326 FEE# 2018000899

OFFICIAL RECORDS OF MOHAVE COUNTY KRISTI BLAIR COUNTY RECORDER

01/08/2018 11:08 AM Fee: \$10.00

PAGE: 1 of 2

<del></del>			 		
LOCATION NOT	TICE FOR LODE MINING CLA	iM		•	
□ Amendment	BLM Serial #				

NOTICE IS HEREBY GIVEN that the **GK 126** lode mining claim has been located by **Golden Keys Exploration LLC** whose current mailing address is

P.O. Box 1243

## Cottonwood, Arizona, 86326

The general course of this claim is **North to South** and it is situated in **Mohave** County, Arizona. This claim is **1500** feet in length and **600** feet in width.

20.66 Total Claim Acreage. This claim runs from the location monument on which this location notice is posted on the centerline of the claim approximately 20 feet in a North direction to the North end line and 1480 feet in a South direction to the South end line. This claim is marked by six monuments one at each corner and one at the center of each end line of the claim.

The location monument on which this notice is posted is situated within Section 31, Township 14N, Range 10W, Gila Salt River Base and Meridian, Arizona and this claim encompasses portions of the following quarter section(s), section(s), Township(s) and Range(s):

NE1/4 Section 36 T14N R11W

NW1/4 Section 31 T14N R10W

SE1/4 Section 36 T14N R11W

SW1/4 Section 31 T14N R10W

Gila Salt River Base and Meridian, Arizona.

The locality of this claim with reference to some natural object or permanent monument and additional information (if any) concerning its locality are as follows: The northeast corner of the claim is 330 feet east and 3478 feet north from the surveyed northeast corner of Section 1 T13N R11W Gila Salt River Base and Meridian, Arizona.

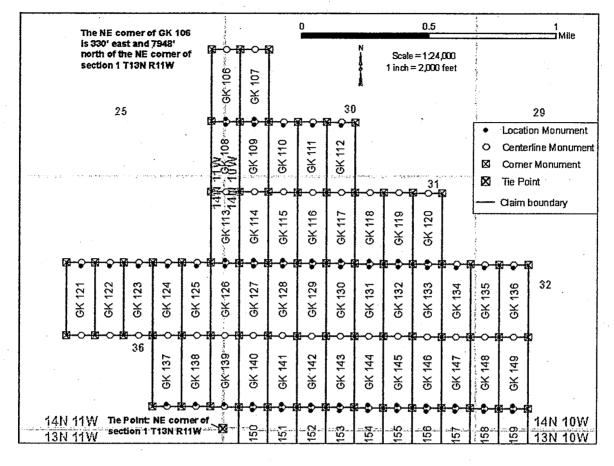
The above information is shown on the attached map.

DATED AND POSTED on the ground this 5 day of January 2018.

[] LOCATOR(s) [X] AGENT

Printed Name(s): Stephen McKay

Date: 8 January 2018



- 1. The above map depicts the **GK 126** mining claim, which is located in Section(s) **36, 31,** Township(s), **14N**Range(s) **10W, 11W**, Gila and Salt River Base and Meridian, **Mohave** County, Arizona. Total Acreage is **20.66**.
- 2. The type of corner and location monuments used are as follows: 2" X 2" X 60" wooden post
- 3. The distances in feet between claim corners and to the public land survey monument are as depicted on the map.

DLM AT STATE OFFICE

2018 JAN 1 1 P 2: 27

PHOENIX, ARIZONA

**AMC448672** 

AMC448673

When Recorded return to:
Golden Keys Exploration LLC
P.O. Box 1243
Cottonwood, Arizona, 86326

FEE# 2018000900

OFFICIAL RECORDS
OF MOHAVE COUNTY
KRISTI BLAIR,
COUNTY RECORDER

01/08/2018 11:08 AM Fee: \$10

PAGE: 1 of 2

	·····	<u> </u>		
LOCATION NOT	ICE FOR LODE MINING CLAI	M		
□ Amendment	BLM Serial #		•	•

NOTICE IS HEREBY GIVEN that the **GK 127** lode mining claim has been located by **Golden Keys Exploration LLC** whose current mailing address is

P.O. Box 1243

Cottonwood, Arizona, 86326

The general course of this claim is **North to South** and it is situated in **Mohave** County, Arizona. This claim is **1500** feet in length and **600** feet in width.

20.66 Total Claim Acreage. This claim runs from the location monument on which this location notice is posted on the centerline of the claim approximately 20 feet in a North direction to the North end line and 1480 feet in a South direction to the South end line. This claim is marked by six monuments one at each corner and one at the center of each end line of the claim.

The location monument on which this notice is posted is situated within Section 31, Township 14N, Range 10W, Gila Salt River Base and Meridian, Arizona and this claim encompasses portions of the following quarter section(s), section(s), Township(s) and Range(s):

NW1/4 Section 31 T14N R10W

SW1/4 Section 31 T14N R10W

Gila Salt River Base and Meridian, Arizona.

The locality of this claim with reference to some natural object or permanent monument and additional information (if any) concerning its locality are as follows: The northeast corner of the claim is 930 feet east and 3478 feet north from the surveyed northeast corner of Section 1 T13N R11W Gila Salt River Base and Meridian, Arizona.

The above information is shown on the attached map.

DATED AND POSTED on the ground this 5 day of January 2018.

[] LOCATOR(s) [X] AGENT

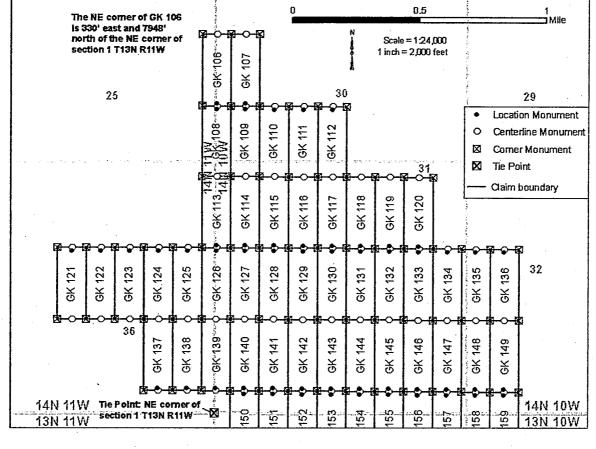
Printed Name(s): Stephen McKay

Signature: Date: 8 January 2018

BLM AT STAR DEFICE

2010 JAN 11 P 2: 27

PHOENIX, ARIZONA



- 1. The above map depicts the **GK 127** mining claim, which is located in Section(s) **31**, Township(s), **14N** Range(s) **10W**, Gila and Salt River Base and Meridian, **Mohave** County, Arizona. Total Acreage is **20.66**.
- 2. The type of corner and location monuments used are as follows: 2" X 2" X 60" wooden post
- 3. The distances in feet between claim corners and to the public land survey monument are as depicted on the map.

BLM A STREET OFFICE

2018 JAN II P 2: 27

PHOENIX. ARIZONA

When Recorded return to: Golden Keys Exploration LLC P.O. Box 1243 Cottonwood, Arizona, 86326



OFFICIAL RECORDS OF MOHAVE COUNTY KRISTI BLAIR, COUNTY RECORDER

01/08/2018 11:08 AM Fee: \$10.00

PAGE: 1 of 2

LOCATION NOT	TICE FOR LODE MINING CLAIM		
□ Amendment	BLM Serial #	•	

NOTICE IS HEREBY GIVEN that the **GK 128** lode mining claim has been located by **Golden Keys Exploration LLC** whose current mailing address is

P.O. Box 1243

Cottonwood, Arizona, 86326

The general course of this claim is **North to South** and it is situated in **Mohave** County, Arizona. This claim is **1500** feet in length and **600** feet in width.

20.66 Total Claim Acreage. This claim runs from the location monument on which this location notice is posted on the centerline of the claim approximately 20 feet in a North direction to the North end line and 1480 feet in a South direction to the South end line. This claim is marked by six monuments one at each corner and one at the center of each end line of the claim.

The location monument on which this notice is posted is situated within Section 31, Township 14N, Range 10W, Gila Salt River Base and Meridian, Arizona and this claim encompasses portions of the following quarter section(s), section(s), Township(s) and Range(s):

NW1/4 Section 31 T14N R10W

SW1/4 Section 31 T14N R10W

Gila Salt River Base and Meridian, Arizona.

The locality of this claim with reference to some natural object or permanent monument and additional information (if any) concerning its locality are as follows: The northeast corner of the claim is 1530 feet east and 3478 feet north from the surveyed northeast corner of Section 1 T13N R11W Gila Salt River Base and Meridian, Arizona.

The above information is shown on the attached map.

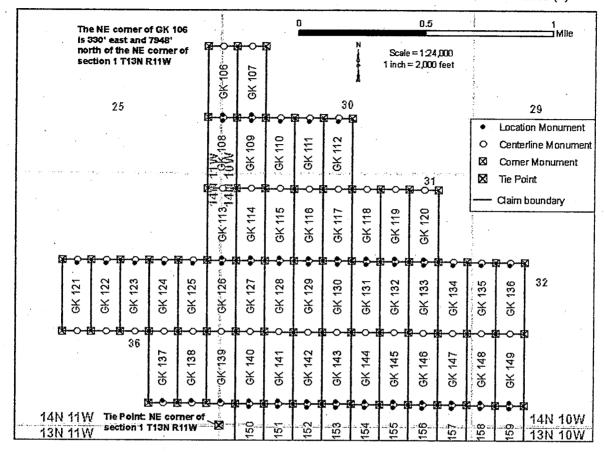
DATED AND POSTED on the ground this ____ day of January 2018.

[] LOCATOR(s) [X] AGENT

Printed Name(s): Stephen McKay

signature: Stasks M S Date: 8 January 201

BLM AZ STATE GEFIC



- 1. The above map depicts the **GK 128** mining claim, which is located in Section(s) **31**, Township(s), **14N** Range(s) **10W**, Gila and Salt River Base and Meridian, **Mohave** County, Arizona. Total Acreage is **20.66**.
- 2. The type of comer and location monuments used are as follows: 2" X 2" X 60" wooden post
- 3. The distances in feet between claim corners and to the public land survey monument are as depicted on the map

2018 JAN 11 P 2:28
PHOENIX, ARIZONA

A M C 4 4 8 b 7 5

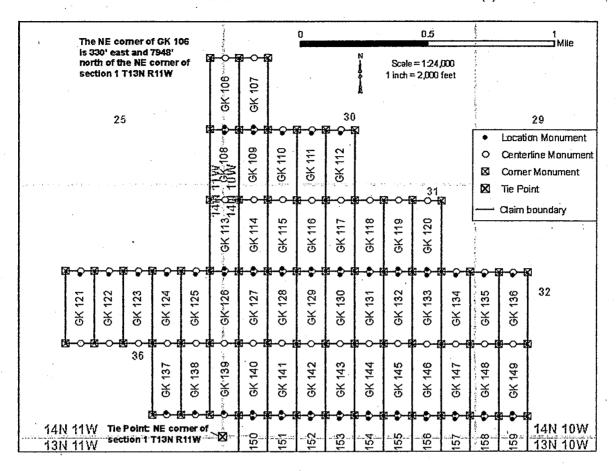
When Recorded return to: Golden Keys Exploration LLC P.O. Box 1243 Cottonwood, Arizona, 86326 FEE# 2018000902

OFFICIAL RECORDS OF MOHAVE COUNTY KRISTI BLAIR, COUNTY RECORDER

01/08/2018 11:08 AM Fee: \$10.00

PAGE: 1 of 2

LOCATION NOTICE FOR LODE MINING CLAIM
□ Amendment BLM Serial #
NOTICE IS HEREBY GIVEN that the GK 129 lode mining claim has been located by Golden Keys Exploration LL
whose current mailing address is
P.O. Box 1243
Cottonwood, Arizona, 86326
The general course of this claim is <b>North to South</b> and it is situated in <b>Mohave</b> County, Arizona. This claim is <b>1500</b> feet in length and <b>600</b> feet in width.
20.66 Total Claim Acreage. This claim runs from the location monument on which this location notice is posted on to centerline of the claim approximately 20 feet in a North direction to the North end line and 1480 feet in a South direction to the South end line. This claim is marked by six monuments one at each corner and one at the center of
each end line of the claim.
The location monument on which this notice is posted is situated within Section 31, Township 14N, Range 10W, Gil
Salt River Base and Meridian, Arizona and this claim encompasses portions of the following quarter section(s),
section(s), Township(s) and Range(s):
NW1/4 Section 31 T14N R10W
SW1/4 Section 31 T14N R10W
Gila Salt River Base and Meridian, Arizona.
The locality of this claim with reference to some natural object or permanent monument and additional information (
any) concerning its locality are as follows: The northeast corner of the claim is 2130 feet east and 3478 feet nor
from the surveyed northeast corner of Section 1 T13N R11W Gila Salt River Base and Meridian, Arizona
The above information is shown on the attached map.  DATED AND POSTED on the ground this 5 day of January 2018.  [] LOCATOR(s) [X] AGENT  Printed Name(s): Stephen McKay
DATED AND POSTED on the ground this 5 day of January 2018.
[] LOCATOR(s) [X] AGENT
Printed Name(s): Stephen McKay
A No. 5
Signature: Atalia Mary 2018



- 1. The above map depicts the **GK 129** mining claim, which is located in Section(s) **31**, Township(s), **14N** Range(s) **10W**, Gila and Salt River Base and Meridian, **Mohave** County, Arizona. Total Acreage is **20.66**.
- 2. The type of corner and location monuments used are as follows: 2" X 2" X 60" wooden post
- 3. The distances in feet between claim corners and to the public land survey monument are as depicted on the map.

PHOENIX, ARIZONA

AMC448676

When Recorded return to:

Golden Keys Exploration LLC P.O. Box 1243 Cottonwood, Arizona, 86326 FEE# 2018000903

OFFICIAL RECORDS OF MOHAVE COUNTY KRISTI BLAIR, COUNTY RECORDER

01/08/2018 11:08 AM Fee: \$10.00

PAGE: 1 of 2

LOCATION NO	TICE FOR LODE MINING CLAIM
□ Amendment	BLM Serial #
NOTICE IS HER	REBY GIVEN that the GK 130 lode mining claim has been located by Golden Keys Exploration LLC
whose current n	nailing address is
P.O. Box 1243	
Cottonwood, A	rizona, 86326
The general cou	urse of this claim is North to South and it is situated in Mohave County, Arizona. This claim is 1500
feet in length an	nd 600 feet in width

20.66 Total Claim Acreage. This claim runs from the location monument on which this location notice is posted on the centerline of the claim approximately 20 feet in a North direction to the North end line and 1480 feet in a South direction to the South end line. This claim is marked by six monuments one at each corner and one at the center of each end line of the claim.

The location monument on which this notice is posted is situated within Section 31, Township 14N, Range 10W, Gila Salt River Base and Meridian, Arizona and this claim encompasses portions of the following quarter section(s), section(s), Township(s) and Range(s):

NE1/4 Section 31 T14N R10W

NW1/4 Section 31 T14N R10W

SE1/4 Section 31 T14N R10W

SW1/4 Section 31 T14N R10W

Gila Salt River Base and Meridian, Arizona.

The locality of this claim with reference to some natural object or permanent monument and additional information (if any) concerning its locality are as follows: The northeast corner of the claim is 2730 feet east and 3478 feet north from the surveyed northeast corner of Section 1 T13N R11W Gila Salt River Base and Meridian, Arizona.

The above information is shown on the attached map.

DATED AND POSTED on the ground this ____ day of January 2018.

[] LOCATOR(s) [X] AGENT

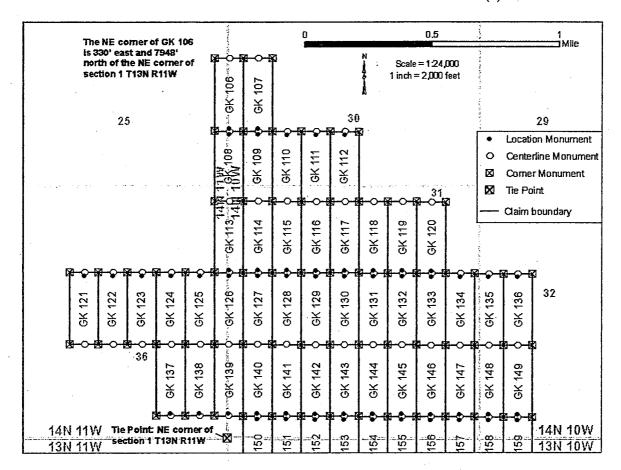
Printed Name(s): Stephen McKay

Signature: Stylin Min

Date: January 2018

2018 JAN II P 2: PHOENIX, ARIZON

STEEPFIOR



- 1. The above map depicts the **GK 130** mining claim, which is located in Section(s) **31**, Township(s), **14N** Range(s) **10W**, Gila and Salt River Base and Meridian, **Mohave** County, Arizona. Total Acreage is **20.66**.
- 2. The type of corner and location monuments used are as follows: 2" X 2" X 60" wooden post
- 3. The distances in feet between claim corners and to the public land survey monument are as depicted on the map.

PHOENIX, ARIZONA

9_

AMC448671

When Recorded return to: Golden Keys Exploration LLC P.O. Box 1243 Cottonwood, Arizona, 86326



OFFICIAL RECORDS OF MOHAVE COUNTY KRISTI BLAIR, COUNTY RECORDER

01/08/2018 11:08 AM Fee: \$10.00

PAGE: 1 of 2

		· · · · · · · · · · · · · · · · · · ·	 		 
LOCATION NOT	TICE FOR LODE MINING CLAIM			• .	
□ Amendment	BLM Serial #				

NOTICE IS HEREBY GIVEN that the **GK 131** lode mining claim has been located by **Golden Keys Exploration LLC** whose current mailing address is

P.O. Box 1243

Cottonwood, Arizona, 86326

The general course of this claim is **North to South** and it is situated in **Mohave** County, Arizona. This claim is **1500** feet in length and **600** feet in width.

20.66 Total Claim Acreage. This claim runs from the location monument on which this location notice is posted on the centerline of the claim approximately 20 feet in a North direction to the North end line and 1480 feet in a South direction to the South end line. This claim is marked by six monuments one at each corner and one at the center of each end line of the claim.

The location monument on which this notice is posted is situated within Section 31, Township 14N, Range 10W, Gila Salt River Base and Meridian, Arizona and this claim encompasses portions of the following quarter section(s), section(s), Township(s) and Range(s):

NE1/4 Section 31 T14N R10W

SE1/4 Section 31 T14N R10W

Gila Salt River Base and Meridian, Arizona.

The locality of this claim with reference to some natural object or permanent monument and additional information (if any) concerning its locality are as follows: The northeast corner of the claim is 3330 feet east and 3478 feet north from the surveyed northeast corner of Section 1 T13N R11W Gila Salt River Base and Meridian, Arizona.

The above information is shown on the attached map.

DATED AND POSTED on the ground this ____ day of January 2018.

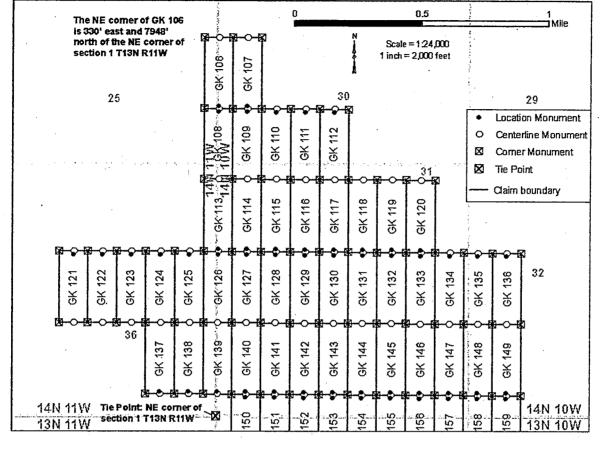
[] LOCATOR(s) [X] AGENT

Printed Name(s): Stephen McKay

Signature: Date: 8 January

PHOENIX, ARIZONA

MIN IN I D 2 25



- 1. The above map depicts the **GK 131** mining claim, which is located in Section(s) **31**, Township(s), **14N** Range(s) **10W**, Gila and Salt River Base and Meridian, **Mohave** County, Arizona. Total Acreage is **20.66**.
- 2. The type of comer and location monuments used are as follows: 2" X 2" X 60" wooden post
- 3. The distances in feet between claim corners and to the public land survey monument are as depicted on the map.

2018 JAN 11 P 2: 28
PHOENIX, ARIZONA

1.

When Recorded return to:
Golden Keys Exploration LLC
P.O. Box 1243
Cottonwood, Arizona, 86326

LOCATION NOTICE FOR LODE MINING CLAIM

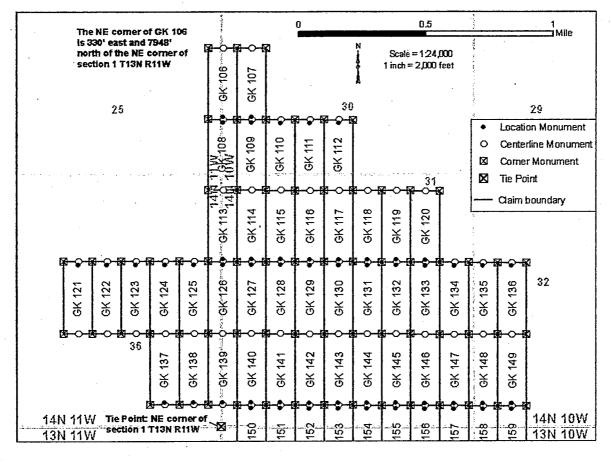
FEE# 2018000905

OFFICIAL RECORDS OF MOHAVE COUNTY KRISTI BLAIR, COUNTY RECORDER

01/08/2018 11:08 AM Fee: \$10.00

PAGE: 1 of 2

□ Amendment BLM Serial #	
NOTICE IS HEREBY GIVEN that the GK 132 lode mining claim has been located by	Golden Keys Exploration LLC
whose current mailing address is	
P.O. Box 1243	
Cottonwood, Arizona, 86326	•
The general course of this claim is North to South and it is situated in Mohave Coun	nty, Arizona. This claim is 1500
feet in length and 600 feet in width.	
20.66 Total Claim Acreage. This claim runs from the location monument on which this	s location notice is posted on the
centerline of the claim approximately 20 feet in a North direction to the North end line	
direction to the <b>South</b> end line. This claim is marked by six monuments one at each of	
each end line of the claim.	
The location monument on which this notice is posted is situated within Section 31, To	ownship 14N, Range 10W, Gila
Salt River Base and Meridian, Arizona and this claim encompasses portions of the fol	
section(s), Township(s) and Range(s):	
NE1/4 Section 31 T14N R10W	
SE1/4 Section 31 T14N R10W	
	•
Gila Salt River Base and Meridian, Arizona.	
The locality of this claim with reference to some natural object or permanent monume	ent and additional information (if
any) concerning its locality are as follows: The northeast corner of the claim is 393	0 feet east and 3478 feet north
from the surveyed northeast corner of Section 1 T13N R11W Gila Salt River Bas	se and Meridian, Arizona.
The above information is shown on the attached map.	P 8
DATED AND POSTED on the ground this day of January 2018.	JAN SA
[] LOCATOR(s) [X] AGENT	<u> </u>
Printed Name(s): Stephen McKay	AR I
	RECEIVED MH 77 STATE OFF <b>2018 Jan I I P 2:</b> Phoenix, arizon
Signature: Date: S January 2018	



- 1. The above map depicts the **GK 132** mining claim, which is located in Section(s) **31**, Township(s), **14N** Range(s) **10W**, Gila and Salt River Base and Meridian, **Mohave** County, Arizona. Total Acreage is **20.66**.
- 2. The type of corner and location monuments used are as follows: 2" X 2" X 60" wooden post
- 3. The distances in feet between claim corners and to the public land survey monument are as depicted on the map.

PHOENIX, ARIZONA

BLM AT STATE

When Recorded return to: Golden Keys Exploration LLC P.O. Box 1243 Cottonwood, Arizona, 86326 FEE# 2018000906

OFFICIAL RECORDS
OF MOHAVE COUNTY
KRISTI BLAIR,

01/08/2018 11:08 AM Fee: \$10.00

PAGE: 1 of 2

COUNTY RECORDER

•		
LOCATION NOTICE FOR LODE	MINING CLAIM	

NOTICE IS HEREBY GIVEN that the **GK 133** lode mining claim has been located by **Golden Keys Exploration LLC** whose current mailing address is

P.O. Box 1243

□ Amendment

Cottonwood, Arizona, 86326

BLM Serial #

The general course of this claim is **North to South** and it is situated in **Mohave** County, Arizona. This claim is **1500** feet in length and **600** feet in width.

20.66 Total Claim Acreage. This claim runs from the location monument on which this location notice is posted on the centerline of the claim approximately 20 feet in a North direction to the North end line and 1480 feet in a South direction to the South end line. This claim is marked by six monuments one at each corner and one at the center of each end line of the claim.

The location monument on which this notice is posted is situated within Section 31, Township 14N, Range 10W, Gila Salt River Base and Meridian, Arizona and this claim encompasses portions of the following quarter section(s), section(s), Township(s) and Range(s):

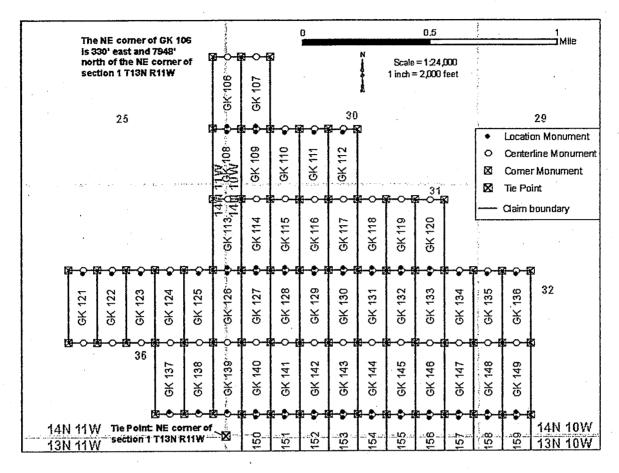
NE1/4 Section 31 T14N R10W

**SE1/4 Section 31 T14N R10W** 

Gila Salt River Base and Meridian, Arizona.

The locality of this claim with reference to some natural object or permanent monument and additional information (if any) concerning its locality are as follows: The northeast corner of the claim is 4530 feet east and 3478 feet north from the surveyed northeast corner of Section 1 T13N R11W Gila Salt River Base and Meridian, Arizona.

The above information is shown on the attached map.	声	8	3
DATED AND POSTED on the ground this day of January 2018.	EXIX	I NW	> 17 17 17 17 17 17 17 17 17 17 17 17 17 1
[] LOCATOR(s) [X] AGENT	<b>&gt;</b>	-	- J
Printed Name(s): Stephen McKay	22	U	1,11
If I me I	NOZ	Ÿ	-11
Signature: Date: 0 January 2018		29	្ឋា



- 1. The above map depicts the **GK 133** mining claim, which is located in Section(s) **31**, Township(s), **14N** Range(s) **10W**, Gila and Salt River Base and Meridian, **Mohave** County, Arizona. Total Acreage is **20.66**.
- 2. The type of corner and location monuments used are as follows: 2" X 2" X 60" wooden post
- 3. The distances in feet between claim corners and to the public land survey monument are as depicted on the map.

BLM AS STAFFOR DEFICE 2018 JAN 11 P 2: 29
PHOENIX, ARIZONA

2

898hh3WB

T)

When Recorded return to:
Golden Keys Exploration LLC
P.O. Box 1243
Cottonwood, Arizona, 86326

FEE# 2018000907

OFFICIAL RECORDS OF MOHAVE COUNTY KRISTI BLAIR, COUNTY RECORDER

01/08/2018 11:08 AM Fee: \$10.00

PAGE: 1 of 2

			 · · · · · · · · · · · · · · · · · · ·
LOCATION NO	FICE FOR LODE MINING CLAIM	N ·	
□ Amendment	BLM Serial #		•

NOTICE IS HEREBY GIVEN that the **GK 134** lode mining claim has been located by **Golden Keys Exploration LLC** whose current mailing address is

P.O. Box 1243

## Cottonwood, Arizona, 86326

The general course of this claim is **North to South** and it is situated in **Mohave** County, Arizona. This claim is **1500** feet in length and **600** feet in width.

20.66 Total Claim Acreage. This claim runs from the location monument on which this location notice is posted on the centerline of the claim approximately 20 feet in a **North** direction to the **North** end line and 1480 feet in a **South** direction to the **South** end line. This claim is marked by six monuments one at each corner and one at the center of each end line of the claim.

The location monument on which this notice is posted is situated within Section 31, Township 14N, Range 10W, Gila Salt River Base and Meridian, Arizona and this claim encompasses portions of the following quarter section(s), section(s), Township(s) and Range(s):

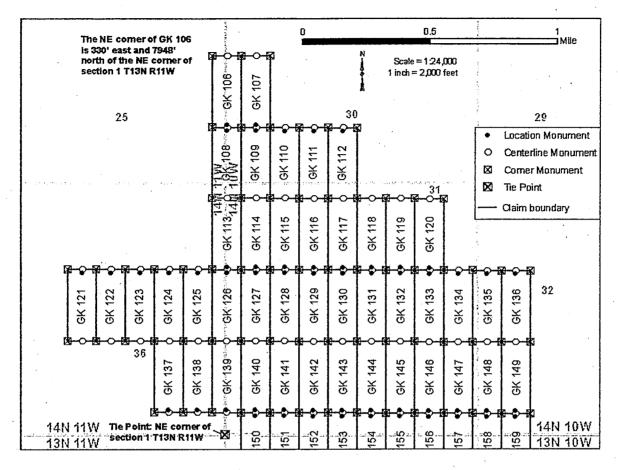
NE1/4 Section 31 T14N R10W

SE1/4 Section 31 T14N R10W

Gila Salt River Base and Meridian, Arizona.

The locality of this claim with reference to some natural object or permanent monument and additional information (if any) concerning its locality are as follows: The northeast corner of the claim is 5130 feet east and 3478 feet north from the surveyed northeast corner of Section 1 T13N R11W Gila Salt River Base and Meridian, Arizona.

The above information is shown on the attached map.	Ĕ	=	ES.
DATED AND POSTED on the ground this day of January 2018.		JAN	
	><		1
[] LOCATOR(s) [X] AGENT	$\triangleright$		
Printed Name(s): Stephen McKay	<del>2</del> 2	U	
11/1/20	9	Š	
Signature: Date: 5 January 2018	<b> </b>	29	<u> </u>



- 1. The above map depicts the **GK 134** mining claim, which is located in Section(s) **31**, Township(s), **14N** Range(s) **10W**, Gila and Salt River Base and Meridian, **Mohave** County, Arizona. Total Acreage is **20.66**.
- 2. The type of corner and location monuments used are as follows: 2" X 2" X 60" wooden post
- 3. The distances in feet between claim corners and to the public land survey monument are as depicted on the map.

ed on the map. 4 4 8 5 8 0

D

PHOENIX, ARIZONA

The general course of this claim is North to South and it is situated in Mohave County, Arizona. This claim is 1500 20.66 Total Claim Acreage. This claim runs from the location monument on which this location notice is posted on the centerline of the claim approximately 20 feet in a North direction to the North end line and 1480 feet in a South direction to the South end line. This claim is marked by six monuments one at each corner and one at the center of The location monument on which this notice is posted is situated within Section 32, Township 14N, Range 10W, Gila Salt River Base and Meridian, Arizona and this claim encompasses portions of the following quarter section(s),

> D FQ.

 $\bigcirc$ 

= =

 $\infty$ 

 $\infty$ 

When Recorded return to: Golden Keys Exploration LLC P.O. Box 1243 Cottonwood, Arizona, 86326

Amendment

P.O. Box 1243

LOCATION NOTICE FOR LODE MINING CLAIM

BLM Serial #

whose current mailing address is

Cottonwood, Arizona, 86326

each end line of the claim.

feet in length and 600 feet in width.

section(s), Township(s) and Range(s):

NE1/4 Section 31 T14N R10W

NW1/4 Section 32 T14N R10W

SE1/4 Section 31 T14N R10W

EE# 2018000908

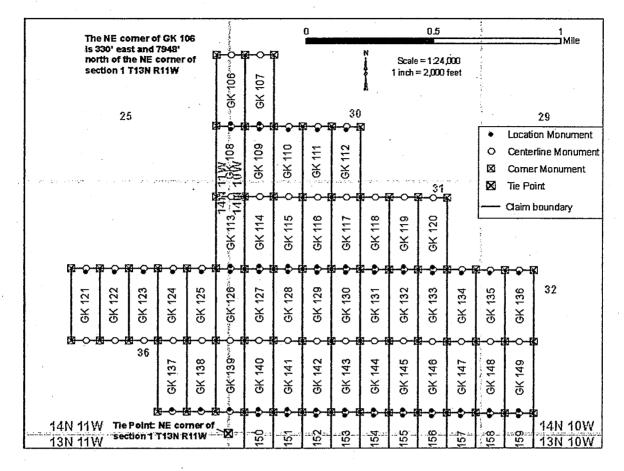
FICIAL RECORDS MOHAVE COUNTY

01/08/2018 11:08 AM Fee:

PAGE: 1 of 2

SW1/4 Section 32 T14N R10W		
Gila Salt River Base and Meridian, Arizona.		
The locality of this claim with reference to some natural object or permanent monument and	d additional information (if	
any) concerning its locality are as follows: The northeast corner of the claim is 5730 feet	t east and 3478 feet nort	ŀ
from the surveyed northeast corner of Section 1 T13N R11W Gila Salt River Base and	d Meridian, Arizona.	
The above information is shown on the attached map.	2018 2018	
DATED AND POSTED on the ground this 5 day of January 2018.	REC 2018 JAN 1 PHOENIX	
[] LOCATOR(s) [X] AGENT		
Printed Name(s): Stephen McKay		
Signature: Stack Modern Date: 8 January 2018	TYED TE PEFICE P 2: 29 ARIZONA	

NOTICE IS HEREBY GIVEN that the GK 135 lode mining claim has been located by Golden Keys Exploration LLC



- 1. The above map depicts the **GK 135** mining claim, which is located in Section(s) **31**, **32**, Township(s), **14N** Range(s) **10W**, Gila and Salt River Base and Meridian, **Mohave** County, Arizona. Total Acreage is **20.66**.
- 2. The type of corner and location monuments used are as follows: 2" X 2" X 60" wooden post
- 3. The distances in feet between claim corners and to the public land survey monument are as depicted on the map.

2018 JAN II P 2: 50 PHOENIX, ARIZONA AMC448681

AMC448682

 $\mathbb{Z}_{2}$ 

When Recorded return to:
Golden Keys Exploration LLC
P.O. Box 1243
Cottonwood, Arizona, 86326



OFFICIAL RECORDS OF MOHAVE COUNTY KRISTI BLAIR, COUNTY RECORDER

01/08/2018 11:08 AM Fee: \$10.00

PAGE: 1 of 2

		 	<del></del>	
LOCATION NOT	TICE FOR LODE MINING CLAIM			
□ Amendment	BLM Serial #			

NOTICE IS HEREBY GIVEN that the **GK 136** lode mining claim has been located by **Golden Keys Exploration LLC** whose current mailing address is

P.O. Box 1243

## Cottonwood, Arizona, 86326

The general course of this claim is **North to South** and it is situated in **Mohave** County, Arizona. This claim is **1500** feet in length and **600** feet in width.

20.66 Total Claim Acreage. This claim runs from the location monument on which this location notice is posted on the centerline of the claim approximately 20 feet in a North direction to the North end line and 1480 feet in a South direction to the South end line. This claim is marked by six monuments one at each corner and one at the center of each end line of the claim.

The location monument on which this notice is posted is situated within Section 32, Township 14N, Range 10W, Gila Salt River Base and Meridian, Arizona and this claim encompasses portions of the following quarter section(s), section(s), Township(s) and Range(s):

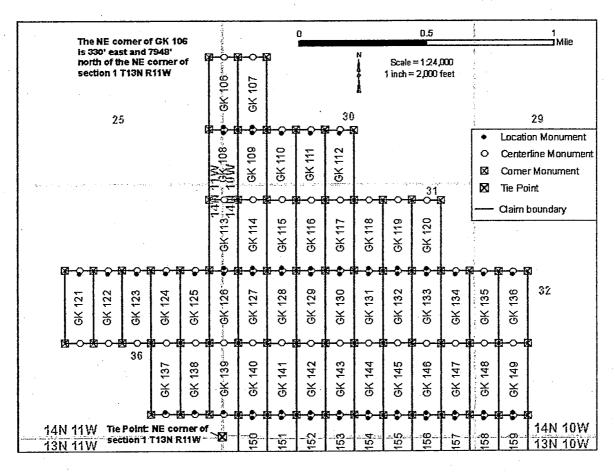
NW1/4 Section 32 T14N R10W

**SW1/4 Section 32 T14N R10W** 

Gila Salt River Base and Meridian, Arizona.

The locality of this claim with reference to some natural object or permanent monument and additional information (if any) concerning its locality are as follows: The northeast corner of the claim is 6330 feet east and 3478 feet north from the surveyed northeast corner of Section 1 T13N R11W Gila Salt River Base and Meridian, Arizona.

The above information is shown on the attached map.	<u>二</u>	=	
The above information is shown on the attached map.	Ī	<u></u>	15 17
<b>.</b>	==	A	
DATED AND POSTED on the ground this day of January 2018.	<b>&gt;</b> ≺		
[]LOCATOR(s) [X] AGENT	ΑR		
Printed Name(s): Stephen McKay	17	U	
	202	Ÿ	'n
Signature: Stadu M Date: 8 January 2018	<b>}</b> >	30	<u></u>



- 1. The above map depicts the **GK 136** mining claim, which is located in Section(s) **32**, Township(s), **14N** Range(s) **10W**, Gila and Salt River Base and Meridian, **Mohave** County, Arizona. Total Acreage is **20.66**.
- 2. The type of corner and location monuments used are as follows: 2" X 2" X 60" wooden post
- 3. The distances in feet between claim corners and to the public land survey monument are as depicted on the map.

2018 JAN 11 P 2: 30
PHOENIX, ARIZONA

1

8981118PW

When Recorded return to:
Golden Keys Exploration LLC
P.O. Box 1243
Cottonwood, Arizona, 86326

FEE# 2018000910

OFFICIAL RECORDS OF MOHAVE COUNTY KRISTI BLAIR, COUNTY RECORDER

01/08/2018 11:08 AM Fee: \$10.00

PAGE: 1 of 2

. ,		<u> </u>	 
LOCATION NOT	TICE FOR LODE MINING CLAIM		
□ Amendment	BLM Serial #		

NOTICE IS HEREBY GIVEN that the **GK 137** lode mining claim has been located by **Golden Keys Exploration LLC** whose current mailing address is

P.O. Box 1243

## Cottonwood, Arizona, 86326

The general course of this claim is **North to South** and it is situated in **Mohave** County, Arizona. This claim is **1500** feet in length and **600** feet in width.

20.66 Total Claim Acreage. This claim runs from the location monument on which this location notice is posted on the centerline of the claim approximately 20 feet in a South direction to the South end line and 1480 feet in a North direction to the North end line. This claim is marked by six monuments one at each corner and one at the center of each end line of the claim.

The location monument on which this notice is posted is situated within Section 36, Township 14N, Range 11W, Gila Salt River Base and Meridian, Arizona and this claim encompasses portions of the following quarter section(s), section(s), Township(s) and Range(s):

SE1/4 Section 36 T14N R11W

Gila Salt River Base and Meridian, Arizona.

The locality of this claim with reference to some natural object or permanent monument and additional information (if any) concerning its locality are as follows: The northeast corner of the claim is 870 feet west and 1978 feet north from the surveyed northeast corner of Section 1 T13N R11W Gila Salt River Base and Meridian, Arizona.

The above information is shown on the attached map.

DATED AND POSTED on the ground this 3 day of January 2018.

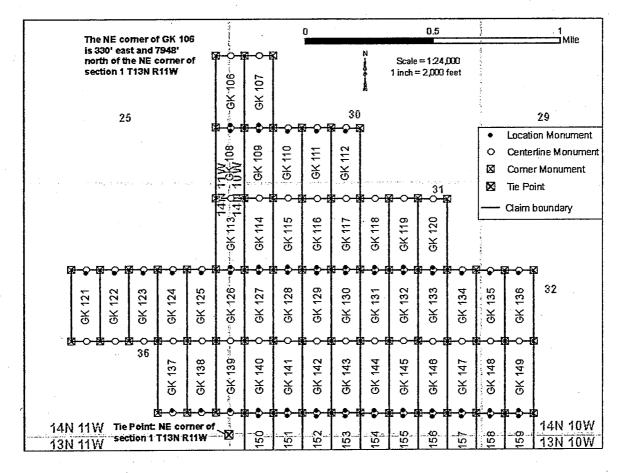
[] LOCATOR(s) [X] AGENT

Printed Name(s): Stephen McKay

ignature: Stylen M Date: 8 January 20

PHOENIX, ARIZONA

BEM AT STATE OFFICE



- 1. The above map depicts the **GK 137** mining claim, which is located in Section(s) **36**, Township(s), **14N** Range(s) **11W**, Gila and Salt River Base and Meridian, **Mohave** County, Arizona. Total Acreage is **20.66**.
- 2. The type of corner and location monuments used are as follows: 2" X 2" X 60" wooden post
- 3. The distances in feet between claim corners and to the public land survey monument are as depicted on the map.

ZH AZ STÄTE DEFICE
ZNO JAN I I P 2: 30
PHOENIX, ARIZONA

1

AMC448684

When Recorded return to: Golden Keys Exploration LLC P.O. Box 1243 Cottonwood, Arizona, 86326 FEE# 2018000911

OFFICIAL RECORDS OF MOHAVE COUNTY KRISTI BLAIR, COUNTY RECORDER

01/08/2018 11:08 AM Fee: \$10.00

PAGE: 1 of 2

	OTICE FOR LODE MINING CLAIM
□ Amendment	BLM Serial #
NOTICE IS HE	REBY GIVEN that the GK 138 lode mining claim has been located by Golden Keys Exploration LLC
whose current r	mailing address is
P.O. Box 1243	
Cottonwood, A	Arizona, 86326
_	curse of this claim is <b>North to South</b> and it is situated in <b>Mohave</b> County, Arizona. This claim is <b>1500</b> and <b>600</b> feet in width.
	im Acreage. This claim runs from the location monument on which this location notice is posted on the claim approximately 20 feet in a South direction to the South end line and 1480 feet in a North
direction to the each end line o	<b>North</b> end line. This claim is marked by six monuments one at each corner and one at the center of of the claim.
The location mo	onument on which this notice is posted is situated within Section 36, Township 14N, Range 11W, Gila
Salt River Base	e and Meridian, Arizona and this claim encompasses portions of the following quarter section(s),
section(s), Tow	rnship(s) and Range(s):
SE1/4 Section	36 T14N R11W
•	Done and Maridian Arizona
Cile Cell Divers	Base and Meridian, Arizona.
	the state of the s
The locality of the	his claim with reference to some natural object or permanent monument and additional information (if gits locality are as follows: The northeast corner of the claim is 270 feet west and 1978 feet north

The above information is shown on the attached map.

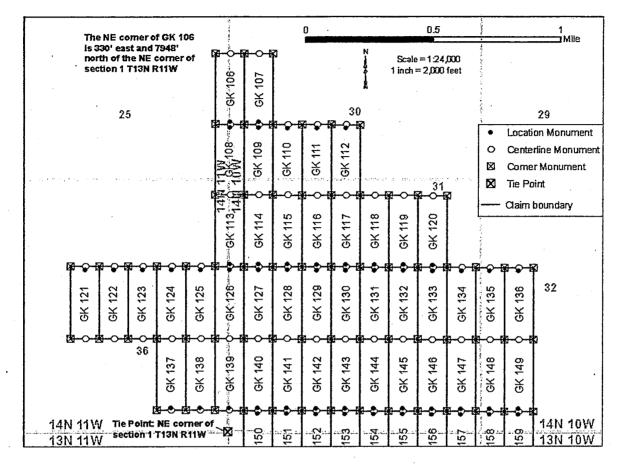
DATED AND POSTED on the ground this 3 day of January 2018.

[] LOCATOR(s) [X] AGENT

Printed Name(s): Stephen McKay

Signature: Date: 8 January 2018

2018 JAN 11 P 2: 30
PHOENIX. ARIZONA



- 1. The above map depicts the **GK 138** mining claim, which is located in Section(s) **36**, Township(s), **14N** Range(s) **11W**, Gila and Salt River Base and Meridian, **Mohave** County, Arizona. Total Acreage is **20.66**.
- 2. The type of corner and location monuments used are as follows: 2" X 2" X 60" wooden post
- 3. The distances in feet between claim corners and to the public land survey monument are as depicted on the map.

2018 JAN | 1 P 2: 30

**A M C U U 8 b 8 U** 

AMC448685

When Recorded return to:
Golden Keys Exploration LLC
P.O. Box 1243
Cottonwood, Arizona, 86326



OFFICIAL RECORDS OF MOHAVE COUNTY KRISTI BLAIR, COUNTY RECORDER

01/08/2018 11:08 AM Fee: \$10.00

PAGE: 1 of 2

LOCATION NOT	ICE FOR LODE MINING CLAIM	
□ Amendment	BLM Serial #	
•		
NOTICE IS HERE	EBY GIVEN that the <b>GK 139</b> lode mining claim has been located by <b>Golden Keys Expl</b>	oration LLC
whose current ma	ailing address is	*
P.O. Box 1243		

The general course of this claim is **North to South** and it is situated in **Mohave** County, Arizona. This claim is **1500** feet in length and **600** feet in width.

20.66 Total Claim Acreage. This claim runs from the location monument on which this location notice is posted on the centerline of the claim approximately 20 feet in a South direction to the South end line and 1480 feet in a North direction to the North end line. This claim is marked by six monuments one at each corner and one at the center of each end line of the claim.

The location monument on which this notice is posted is situated within Section 31, Township 14N, Range 10W, Gila Salt River Base and Meridian, Arizona and this claim encompasses portions of the following quarter section(s), section(s), Township(s) and Range(s):

SE1/4 Section 36 T14N R11W SW1/4 Section 31 T14N R10W

Cottonwood, Arizona, 86326

Gila Salt River Base and Meridian, Arizona.

The locality of this claim with reference to some natural object or permanent monument and additional information (if any) concerning its locality are as follows: The northeast corner of the claim is 330 feet east and 1978 feet north from the surveyed northeast corner of Section 1 T13N R11W Gila Salt River Base and Meridian, Arizona.

The above information is shown on the attached map.

DATED AND POSTED on the ground this _____ day of January 2018

[] LOCATOR(s) [X] AGENT

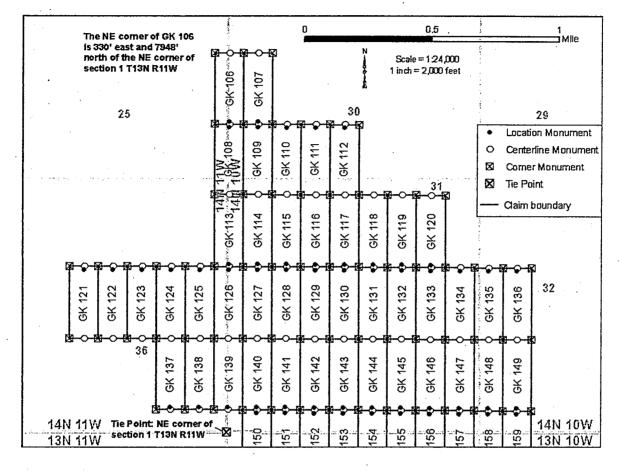
Printed Name(s): Stephen McKay

Signature: Signature:

_Date: <u>8</u>___January 2018

PHOENIX, ARIZONA

SOLISO SINIS AV MIQ



- 1. The above map depicts the **GK 139** mining claim, which is located in Section(s) **36, 31,** Township(s), **14N** Range(s) **10W, 11W**, Gila and Salt River Base and Meridian, **Mohave** County, Arizona. Total Acreage is **20.66**.
- 2. The type of corner and location monuments used are as follows: 2" X 2" X 60" wooden post
- 3. The distances in feet between claim corners and to the public land survey monument are as depicted on the map.

2018 JAN 1 1 P 2: 30
PHOENIX, ARIZONA

**>** 

တ တ

When Recorded return to: Golden Keys Exploration LLC P.O. Box 1243 Cottonwood, Arizona, 86326 FEE# 2018000913

OFFICIAL RECORDS
OF MOHAVE COUNTY
KRISTI BLAIR,
COUNTY RECORDER

01/08/2018 11:08 AM Fee: \$10.00

PAGE: 1 of 2

Amendment BLM Serial #

NOTICE IS HEREBY GIVEN that the **GK 140** lode mining claim has been located by **Golden Keys Exploration LLC** whose current mailing address is

P.O. Box 1243

Cottonwood, Arizona, 86326

The general course of this claim is **North to South** and it is situated in **Mohave** County, Arizona. This claim is **1500** feet in length and **600** feet in width.

20.66 Total Claim Acreage. This claim runs from the location monument on which this location notice is posted on the centerline of the claim approximately 20 feet in a South direction to the South end line and 1480 feet in a North direction to the North end line. This claim is marked by six monuments one at each corner and one at the center of each end line of the claim.

The location monument on which this notice is posted is situated within Section 31, Township 14N, Range 10W, Gila Salt River Base and Meridian, Arizona and this claim encompasses portions of the following quarter section(s), section(s), Township(s) and Range(s):

**SW1/4 Section 31 T14N R10W** 

Gila Salt River Base and Meridian, Arizona.

The locality of this claim with reference to some natural object or permanent monument and additional information (if any) concerning its locality are as follows: The northeast corner of the claim is 930 feet east and 1978 feet north from the surveyed northeast corner of Section 1 T13N R11W Gila Salt River Base and Meridian, Arizona.

The above information is shown on the attached map.

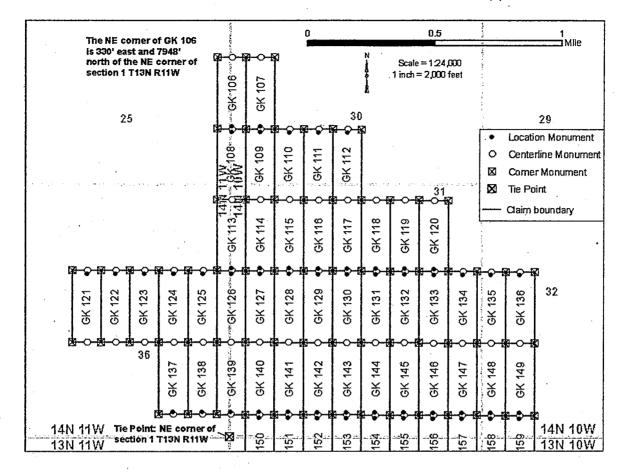
DATED AND POSTED on the ground this 3 day of January 2018.

[] LOCATOR(s) [X] AGENT

Printed Name(s): Stephen McKay

Signature: Date: 8 January 201

2018 JAN II P 2: 31



- 1. The above map depicts the **GK 140** mining claim, which is located in Section(s) **31**, Township(s), **14N** Range(s) **10W**, Gila and Salt River Base and Meridian, **Mohave** County, Arizona. Total Acreage is **20.66**.
- 2. The type of corner and location monuments used are as follows: 2" X 2" X 60" wooden post
- 3. The distances in feet between claim corners and to the public land survey monument are as depicted on the map.

2018 JAN II P 2: 3

111

9898

AMC44868

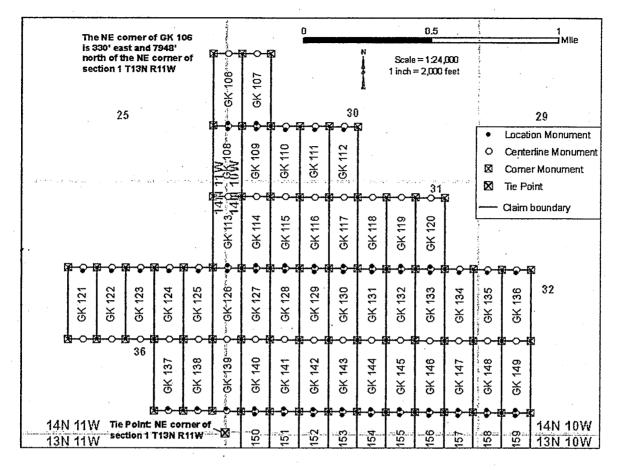
When Recorded return to: Golden Keys Exploration LLC P.O. Box 1243 Cottonwood, Arizona, 86326 FEE# 2018000914

OFFICIAL RECORDS OF MOHAVE COUNTY KRISTI BLAIR, COUNTY RECORDER

01/08/2018 11:08 AM Fee: \$10.00

PAGE: 1 of 2

LOCATION NOT	ICE FOR LODE MINING	CLAIM				
□ Amendment	BLM Serial #			•		
NOTICE IS HERI	EBY GIVEN that the <b>GK 1</b>	41 lode mining claim	has been located	by Golden Key	s Explor	ation LLC
whose current ma	ailing address is					
P.O. Box 1243						
Cottonwood, Ar	izona, 86326	•				
	se of this claim is <b>North t</b> o	South and it is situa	ted in <b>Mohave</b> Co	ounty, Arizona.	This clain	n is <b>1500</b>
<del>-</del>	600 feet in width.					
centerline of the of direction to the <b>N</b> each end line of t The location mon Salt River Base a	n Acreage. This claim runs claim approximately 20 fee orth end line. This claim is the claim. The claim on which this notice and Meridian, Arizona and ship(s) and Range(s):	et in a <b>South</b> direction s marked by six monu e is posted is situated	to the South end ments one at each within Section 31,	line and 1480 for corner and on	feet in a line at the conditions.	North center of 10W, Gila
SW1/4 Section 3						
		,	•			
•						
Gila Salt River Ba	ase and Meridian, Arizona.					
The locality of this	s claim with reference to se	ome natural object or	permanent monur	ment and addition	onal infor	mation (if
	ts locality are as follows: T		•			=
from the surveye	ed northeast corner of So	ection 1 T13N R11W	Gila Salt River B	ase and Merid	ian, Ariz	ona.
•	•			Ţ	20	∰.
The above inform	ation is shown on the atta	ched map.		PHOENIX, ARIZOHA	18 JA	
DATED AND POS	STED on the ground this <u>.</u>	3 day of January	2018.	, <del>,</del> ,	=	SEC
[]LOCATOR(s)	[X] AGENT			<i>∆</i>	-	
Printed Name(s):	Stephen McKay			170	U N	<u> </u>
Signature:	1-1-M2	Date: 8	January 2018	<b>5</b>	ω	



- 1. The above map depicts the **GK 141** mining claim, which is located in Section(s) **31**, Township(s), **14N** Range(s) **10W**, Gila and Salt River Base and Meridian, **Mohave** County, Arizona. Total Acreage is **20.66**.
- 2. The type of corner and location monuments used are as follows: 2" X 2" X 60" wooden post
- 3. The distances in feet between claim corners and to the public land survey monument are as depicted on the map.

2018 JAN 1 1 P 2:31
PHOENIX, ARIZONA

A M C 4 4 8 6 8 7:

A 阿 C 4 4 8 b 8 8

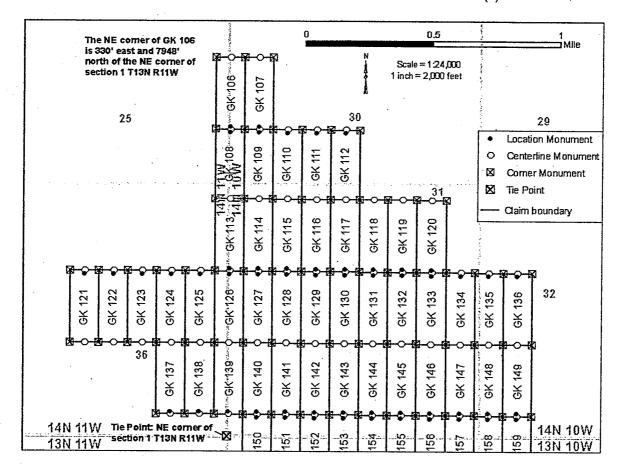
When Recorded return to: Golden Keys Exploration LLC P.O. Box 1243 Cottonwood, Arizona, 86326 FEE# 2018000915

OFFICIAL RECORDS OF MOHAVE COUNTY KRISTI BLAIR, COUNTY RECORDER

01/08/2018 11:08 AM Fee: \$10.00

PAGE: 1 of 2

LOCATION NOTICE FOR LODE MINING CLAIM	
□ Amendment BLM Serial #	
NOTICE IS HEREBY GIVEN that the GK 142 lode mining claim has been located by Gold	en Keys Exploration LLC
whose current mailing address is	
P.O. Box 1243	
Cottonwood, Arizona, 86326	
The general course of this claim is <b>North to South</b> and it is situated in <b>Mohave</b> County, Ar feet in length and <b>600</b> feet in width.	izona. This claim is 1500
20.66 Total Claim Acreage. This claim runs from the location monument on which this local	tion notice is posted on the
centerline of the claim approximately 20 feet in a South direction to the South end line and	1 1480 feet in a North
direction to the North end line. This claim is marked by six monuments one at each corner	and one at the center of
each end line of the claim.	
The location monument on which this notice is posted is situated within Section 31, Townsl	hip 14N, Range 10W, Gila
Salt River Base and Meridian, Arizona and this claim encompasses portions of the following	g quarter section(s),
section(s), Township(s) and Range(s):	
SW1/4 Section 31 T14N R10W	
Gila Salt River Base and Meridian, Arizona.	
The locality of this claim with reference to some natural object or permanent monument and	d additional information (if
any) concerning its locality are as follows: The northeast corner of the claim is 2130 feet	east and 1978 feet-porth
from the surveyed northeast corner of Section 1 T13N R11W Gila Salt River Base and	Meridian, Affzona
The above information is shown on the attached map.	RECEIVED AT STATE DEFIC
DATED AND POSTED on the ground this 3 day of January 2018.	e e e e
[]LOCATOR(s) [X] AGENT	701 701
Printed Name(s): Stephen McKay	I P 2: 31
Signatural A Take Man Potal B Lauran 2040	•



- 1. The above map depicts the **GK 142** mining claim, which is located in Section(s) 31, Township(s), 14N Range(s) 10W, Gila and Salt River Base and Meridian, Mohave County, Arizona. Total Acreage is 20.66.
- 2. The type of corner and location monuments used are as follows: 2" X 2" X 60" wooden post
- 3. The distances in feet between claim corners and to the public land survey monument are as depicted on the map.

2018 JAN I I P 2:31
PHOENIX, ARIZONA

S C

889811

A M C 4 4 8 b 8

When Recorded return to:
Golden Keys Exploration LLC
P.O. Box 1243
Cottonwood, Arizona, 86326

FEE# 2018000916

OFFICIAL RECORDS OF MOHAVE COUNTY KRISTI BLAIR, COUNTY RECORDER

01/08/2018 11:08 AM Fee: \$10.00

PAGE: 1 of 2

LOCATION NOTI	CE FOR LODE	MINING CLAIM
---------------	-------------	--------------

□ Amendment BLM Serial #

NOTICE IS HEREBY GIVEN that the **GK 143** lode mining claim has been located by **Golden Keys Exploration LLC** whose current mailing address is

P.O. Box 1243

Cottonwood, Arizona, 86326

The general course of this claim is **North to South** and it is situated in **Mohave** County, Arizona. This claim is **1500** feet in length and **600** feet in width.

20.66 Total Claim Acreage. This claim runs from the location monument on which this location notice is posted on the centerline of the claim approximately 20 feet in a South direction to the South end line and 1480 feet in a North direction to the North end line. This claim is marked by six monuments one at each corner and one at the center of each end line of the claim.

The location monument on which this notice is posted is situated within Section 31, Township 14N, Range 10W, Gila Salt River Base and Meridian, Arizona and this claim encompasses portions of the following quarter section(s), section(s), Township(s) and Range(s):

SE1/4 Section 31 T14N R10W

SW1/4 Section 31 T14N R10W

Gila Salt River Base and Meridian, Arizona.

The locality of this claim with reference to some natural object or permanent monument and additional information (if any) concerning its locality are as follows: The northeast corner of the claim is 2730 feet east and 1978 feet north from the surveyed northeast corner of Section 1 T13N R11W Gila Salt River Base and Meridian, Arizona.

The above information is shown on the attached map.

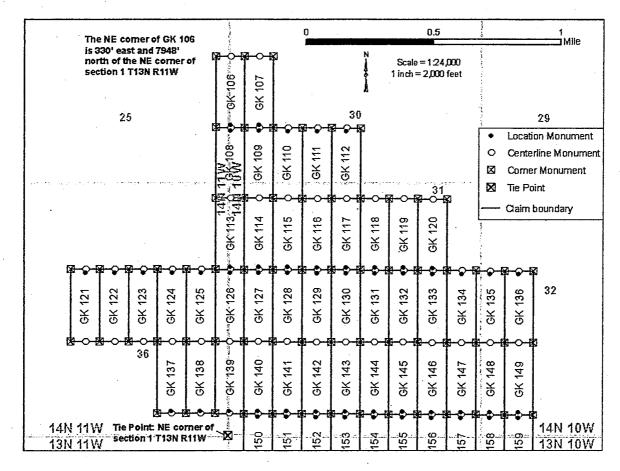
DATED AND POSTED on the ground this <u>3</u> day of **January 2018** 

[] LOCATOR(s) [X] AGENT

Printed Name(s): Stephen McKay

PHOENIX, ARIZONA

BUM A 7.8 MIS BEFICE



- 1. The above map depicts the **GK 143** mining claim, which is located in Section(s) **31**, Township(s), **14N** Range(s) **10W**, Gila and Salt River Base and Meridian, **Mohave** County, Arizona. Total Acreage is **20.66**.
- 2. The type of comer and location monuments used are as follows: 2" X 2" X 60" wooden post
- 3. The distances in feet between claim corners and to the public land survey monument are as depicted on the map.

PHOENIX, ARIZONA

140448689

AMC448b

9

When Recorded return to:
Golden Keys Exploration LLC
P.O. Box 1243
Cottonwood, Arizona, 86326



OFFICIAL RECORDS OF MOHAVE COUNTY KRISTI BLAIR, COUNTY RECORDER

01/08/2018 11:08 AM Fee: \$10.00

PAGE: 1 of 2

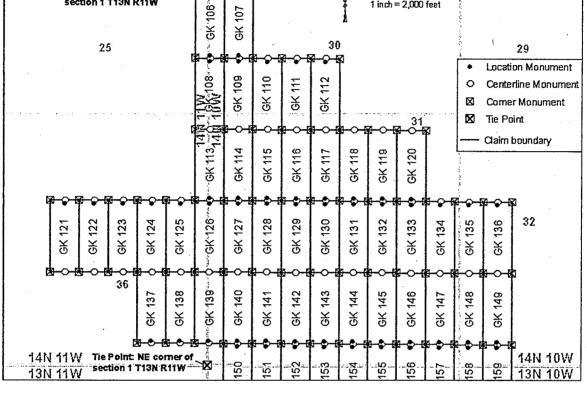
	•
LOCATION NOTICE FOR LODE MINING CLAIM	
□ Amendment BLM Serial #	
	•
NOTICE IS HEREBY GIVEN that the GK 144 lode mining claim has been located by Go	olden Keys Exploration LLC
whose current mailing address is	
P.O. Box 1243	
Cottonwood, Arizona, 86326	
The general course of this claim is North to South and it is situated in Mohave County,	Arizona. This claim is 1500
feet in length and 600 feet in width.	
20.66 Total Claim Acreage. This claim runs from the location monument on which this lo	cation notice is posted on the
centerline of the claim approximately 20 feet in a South direction to the South end line a	and 1480 feet in a North
direction to the North end line. This claim is marked by six monuments one at each corn	er and one at the center of
each end line of the claim.	
The location monument on which this notice is posted is situated within Section 31, Town	nship 14N, Range 10W, Gila
Salt River Base and Meridian, Arizona and this claim encompasses portions of the follow	ving quarter section(s),
section(s), Township(s) and Range(s):	
SE1/4 Section 31 T14N R10W	
Gila Salt River Base and Meridian, Arizona.	· •
The locality of this claim with reference to some natural object or permanent monument a	and additional information (if
any) concerning its locality are as follows: The northeast corner of the claim is 3330 fe	eet east and 1978 feet north
from the surveyed northeast corner of Section 1 T13N R11W Gila Salt River Base a	and Meridian, Arizona.
The above information is shown on the attached map.	20 20 E
	<b>5 5</b> 3
DATED AND POSTED on the ground this <u>3</u> day of <b>January 2018</b> .	RECEIVE DIA JAN I I F
[] LOCATOR(s) [X] AGENT	× - 26
Printed Name(s): Stephen McKay	AR I
	<u> </u>

The NE comer of GK 106 is 330' east and 7948' north of the NE corner of section 1 T13N R11W

1 ⊐Mile

0.5

Scale = 1.24,000 1 inch = 2,000 feet



- 1. The above map depicts the **GK 144** mining claim, which is located in Section(s) **31**, Township(s), **14N** Range(s) **10W**, Gila and Salt River Base and Meridian, **Mohave** County, Arizona. Total Acreage is **20.66**.
- 2. The type of comer and location monuments used are as follows: 2" X 2" X 60" wooden post
- 3. The distances in feet between claim corners and to the public land survey monument are as depicted on the map.

BLH AT STATE OFFICE

FEE# 2018000918

OFFICIAL RECORDS
OF MOHAVE COUNTY
KRISTI BLAIR,
COUNTY RECORDER

01/08/2018 11:08 AM Fee: \$10.00

PAGE: 1 of 2

When Recorded return to:
Golden Keys Exploration LLC
P.O. Box 1243
Cottonwood, Arizona, 86326

LOCATION	NOTICE			BAINING	CI AIRA
LUCATION	NOTICE	FUR:	レンレニ	MILLANIA	

□ Amendment BLM Serial #

NOTICE IS HEREBY GIVEN that the **GK 145** lode mining claim has been located by **Golden Keys Exploration LLC** whose current mailing address is

P.O. Box 1243

Cottonwood, Arizona, 86326

The general course of this claim is **North to South** and it is situated in **Mohave** County, Arizona. This claim is **1500** feet in length and **600** feet in width.

20.66 Total Claim Acreage. This claim runs from the location monument on which this location notice is posted on the centerline of the claim approximately 20 feet in a South direction to the South end line and 1480 feet in a North direction to the North end line. This claim is marked by six monuments one at each corner and one at the center of each end line of the claim.

The location monument on which this notice is posted is situated within Section 31, Township 14N, Range 10W, Gila Salt River Base and Meridian, Arizona and this claim encompasses portions of the following quarter section(s), section(s), Township(s) and Range(s):

SE1/4 Section 31 T14N R10W

Gila Salt River Base and Meridian, Arizona.

The locality of this claim with reference to some natural object or permanent monument and additional information (if any) concerning its locality are as follows: The northeast corner of the claim is 3930 feet east and 1978 feet north from the surveyed northeast corner of Section 1 T13N R11W Gila Salt River Base and Meridian, Arizona.

The above information is shown on the attached map.

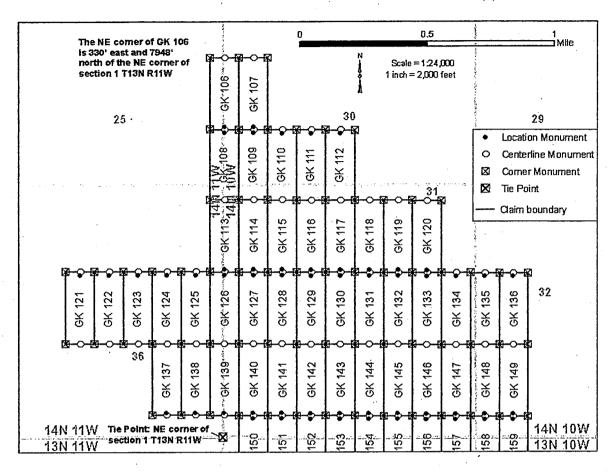
DATED AND POSTED on the ground this <u>3</u> day of January 2018.

[] LOCATOR(s) [X] AGENT

Printed Name(s): Stephen McKay

signature: Date: 8 January 20

2018 JAN 11 P 2: 31



- 1. The above map depicts the **GK 145** mining claim, which is located in Section(s) **31**, Township(s), **14N** Range(s) **10W**, Gila and Salt River Base and Meridian, **Mohave** County, Arizona. Total Acreage is **20.66**.
- 2. The type of corner and location monuments used are as follows: 2" X 2" X 60" wooden post
- 3. The distances in feet between claim corners and to the public land survey monument are as depicted on the map.

PHOENIX ADIZONA

AMC448691

When Recorded return to:
Golden Keys Exploration LLC
P.O. Box 1243
Cottonwood, Arizona, 86326



OFFICIAL RECORDS
OF MOHAVE COUNTY
KRISTI BLAIR,
COUNTY RECORDER

01/08/2018 11:08 AM Fee: \$10.00

PAGE: 1 of 2

LOCATION NOT	TICE FOR LODE MINING CLAIM
□ Amendment	BLM Serial #

NOTICE IS HEREBY GIVEN that the **GK 146** lode mining claim has been located by **Golden Keys Exploration LLC** whose current mailing address is

P.O. Box 1243

Cottonwood, Arizona, 86326

The general course of this claim is **North to South** and it is situated in **Mohave** County, Arizona. This claim is **1500** feet in length and **600** feet in width.

20.66 Total Claim Acreage. This claim runs from the location monument on which this location notice is posted on the centerline of the claim approximately 20 feet in a South direction to the South end line and 1480 feet in a North direction to the North end line. This claim is marked by six monuments one at each corner and one at the center of each end line of the claim.

The location monument on which this notice is posted is situated within Section 31, Township 14N, Range 10W, Gila Salt River Base and Meridian, Arizona and this claim encompasses portions of the following quarter section(s), section(s), Township(s) and Range(s):

SE1/4 Section 31 T14N R10W

Gila Salt River Base and Meridian, Arizona.

The locality of this claim with reference to some natural object or permanent monument and additional information (if any) concerning its locality are as follows: The northeast corner of the claim is 4530 feet east and 1978 feet north from the surveyed northeast corner of Section 1 T13N R11W Gila Salt River Base and Meridian, Arizona.

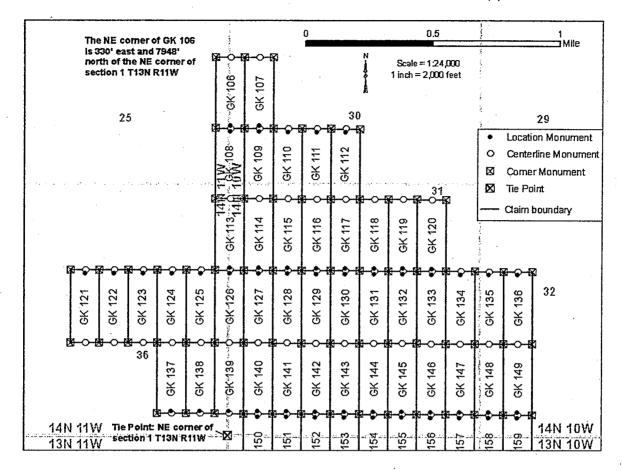
The above information is shown on the attached map.

DATED AND POSTED on the ground this 3 day of January 2018.

[] LOCATOR(s) [X] AGENT

Printed Name(s): Stephen McKay

Date: 8 January 2018



- 1. The above map depicts the **GK 146** mining claim, which is located in Section(s) **31**, Township(s), **14N** Range(s) **10W**, Gila and Salt River Base and Meridian, **Mohave** County, Arizona. Total Acreage is **20.66**.
- 2. The type of corner and location monuments used are as follows: 2" X 2" X 60" wooden post
- 3. The distances in feet between claim corners and to the public land survey monument are as depicted on the map.

PHOENIX, ARIZONA

BLIM AZ STATE OFFICE

AMC448693

regio

When Recorded return to:
Golden Keys Exploration LLC
P.O. Box 1243
Cottonwood, Arizona, 86326

FEE# 2018000920

OFFICIAL RECORDS OF MOHAVE COUNTY KRISTI BLAIR, COUNTY RECORDER

01/08/2018 11:08 AM Fee: \$10.00

PAGE: 1 of 2

LOCATION NO	TICE FOR LODE MINING CLAIM			
□ Amendment	BLM Serial #		*** ****	

NOTICE IS HEREBY GIVEN that the **GK 147** lode mining claim has been located by **Golden Keys Exploration LLC** whose current mailing address is

P.O. Box 1243

## Cottonwood, Arizona, 86326

The general course of this claim is **North to South** and it is situated in **Mohave** County, Arizona. This claim is **1500** feet in length and **600** feet in width.

20.66 Total Claim Acreage. This claim runs from the location monument on which this location notice is posted on the centerline of the claim approximately 20 feet in a South direction to the South end line and 1480 feet in a North direction to the North end line. This claim is marked by six monuments one at each corner and one at the center of each end line of the claim.

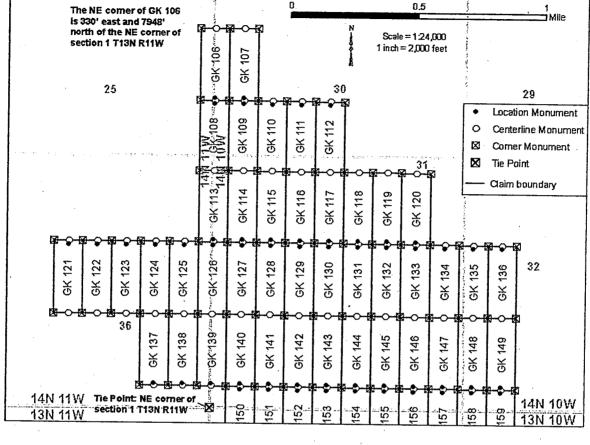
The location monument on which this notice is posted is situated within Section 31, Township 14N, Range 10W, Gila Salt River Base and Meridian, Arizona and this claim encompasses portions of the following quarter section(s), section(s), Township(s) and Range(s):

SE1/4 Section 31 T14N R10W

Gila Salt River Base and Meridian, Arizona.

The locality of this claim with reference to some natural object or permanent monument and additional information (if any) concerning its locality are as follows: The northeast corner of the claim is 5130 feet east and 1978 feet north from the surveyed northeast corner of Section 1 T13N R11W Gila Salt River Base and Meridian, Arizona.

The above information is shown on the attached map.	3	8	I
	m	¥	27
DATED AND POSTED on the ground this 3 day of January 2018.	$\overline{\times}$		20
[] LOCATOR(s) [X] AGENT	≥		
Printed Name(s): Stephen McKay	21%	Ū	17 D
	NO.	Ö	77
Signature: Date: Date: January 2018	A	W	<u></u>



- 1. The above map depicts the **GK 147** mining claim, which is located in Section(s) 31, Township(s), 14N Range(s) 10W, Gila and Salt River Base and Meridian, Mohave County, Arizona. Total Acreage is 20.66.
- 2. The type of corner and location monuments used are as follows: 2" X 2" X 60" wooden post
- 3. The distances in feet between claim corners and to the public land survey monument are as depicted on the map.

PHOENIX, ARIZONA

AMC448694

When Recorded return to: Golden Keys Exploration LLC P.O. Box 1243 Cottonwood, Arizona, 86326 FEE# 2018000921

OFFICIAL RECORDS
OF MOHAVE COUNTY

01/08/2018 11:08 AM Fee: \$10.00

PAGE: 1 of 2

KRISTI BLAIR, COUNTY RECORDER

LOCATION NOT	ICE FOR LODE MINING CLAIM	•	•
□ Amendment	BLM Serial #		

NOTICE IS HEREBY GIVEN that the **GK 148** lode mining claim has been located by **Golden Keys Exploration LLC** whose current mailing address is

P.O. Box 1243

Cottonwood, Arizona, 86326

The general course of this claim is **North to South** and it is situated in **Mohave** County, Arizona. This claim is **1500** feet in length and **600** feet in width.

20.66 Total Claim Acreage. This claim runs from the location monument on which this location notice is posted on the centerline of the claim approximately 20 feet in a South direction to the South end line and 1480 feet in a North direction to the North end line. This claim is marked by six monuments one at each corner and one at the center of each end line of the claim.

The location monument on which this notice is posted is situated within Section 32, Township 14N, Range 10W, Gila Salt River Base and Meridian, Arizona and this claim encompasses portions of the following quarter section(s), section(s), Township(s) and Range(s):

SE1/4 Section 31 T14N R10W

**SW1/4 Section 32 T14N R10W** 

Gila Salt River Base and Meridian, Arizona.

The locality of this claim with reference to some natural object or permanent monument and additional information (if any) concerning its locality are as follows: The northeast corner of the claim is 5730 feet east and 1978 feet north from the surveyed northeast corner of Section 1 T13N R11W Gila Salt River Base and Meridian, Arizona.

The above information is shown on the attached map.

DATED AND POSTED on the ground this 3 day of January 2018

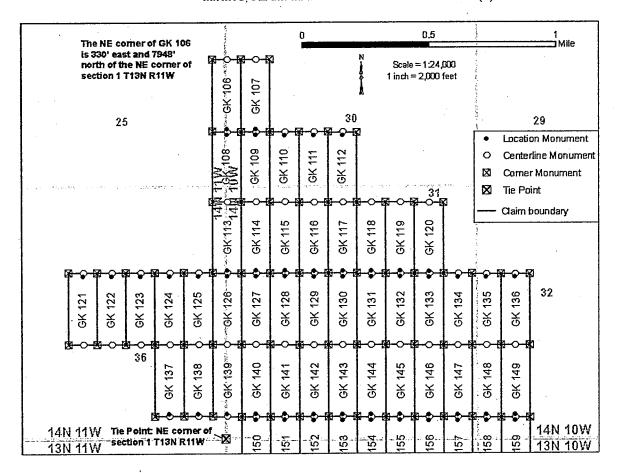
[] LOCATOR(s) [X] AGENT

Printed Name(s): Stephen McKay

Signature: Steph M Date: 8 January 2018

PHOENIX, ARIZONA

BUM AT STATE OFFICE



- 1. The above map depicts the **GK 148** mining claim, which is located in Section(s) **31, 32**, Township(s), **14N** Range(s) **10W**, Gila and Salt River Base and Meridian, **Mohave** County, Arizona. Total Acreage is **20.66**.
- 2. The type of corner and location monuments used are as follows: 2" X 2" X 60" wooden post
- 3. The distances in feet between claim corners and to the public land survey monument are as depicted on the map.

RECEIVED
BLM AZ STATE OFFICE
2018 JAN 1 1 P 2: 32

A # C 4 4 8 b 9 5

When Recorded return to: Golden Keys Exploration LLC P.O. Box 1243 Cottonwood, Arizona, 86326



OF MOHAVE COUNTY KRISTI BLAIR, COUNTY RECORDER

01/08/2018 11:08 AM Fee: \$10.00

PAGE: 1 of 2

		·			
LOCATION NO	FICE FOR LODE MINING CLAIM				
□ Amendment	BLM Serial #				^

NOTICE IS HEREBY GIVEN that the **GK 149** lode mining claim has been located by **Golden Keys Exploration LLC** whose current mailing address is

P.O. Box 1243

## Cottonwood, Arizona, 86326

The general course of this claim is **North to South** and it is situated in **Mohave** County, Arizona. This claim is **1500** feet in length and **600** feet in width.

20.66 Total Claim Acreage. This claim runs from the location monument on which this location notice is posted on the centerline of the claim approximately 20 feet in a South direction to the South end line and 1480 feet in a North direction to the North end line. This claim is marked by six monuments one at each corner and one at the center of each end line of the claim.

The location monument on which this notice is posted is situated within Section 32, Township 14N, Range 10W, Gila Salt River Base and Meridian, Arizona and this claim encompasses portions of the following quarter section(s), section(s), Township(s) and Range(s):

**SW1/4 Section 32 T14N R10W** 

Gila Salt River Base and Meridian, Arizona.

The locality of this claim with reference to some natural object or permanent monument and additional information (if any) concerning its locality are as follows: The northeast corner of the claim is 6330 feet east and 1978 feet north from the surveyed northeast corner of Section 1 T13N R11W Gila Salt River Base and Meridian, Arizona.

The above information is shown on the attached map.

DATED AND POSTED on the ground this 3 day of January 2018.

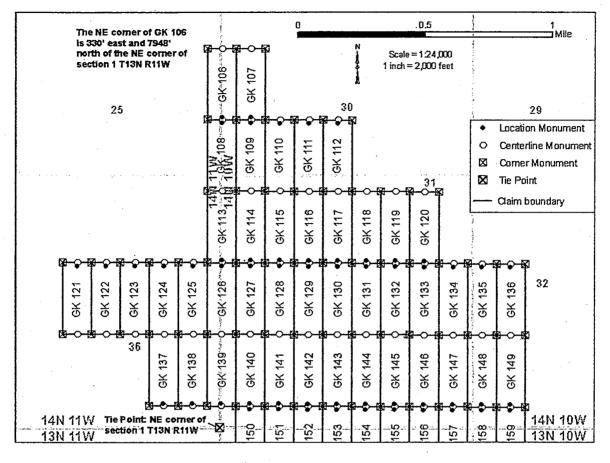
[] LOCATOR(s) [X] AGENT

Printed Name(s): Stephen McKay

Signature: Style M

Date: <u></u> January 2018

2018 JAN | | 1 2: 3:



- 1. The above map depicts the **GK 149** mining claim, which is located in Section(s) **32**, Township(s), **14N** Range(s) **10W**, Gila and Salt River Base and Meridian, **Mohave** County, Arizona. Total Acreage is **20.66**.
- 2. The type of corner and location monuments used are as follows: 2" X 2" X 60" wooden post
- 3. The distances in feet between claim corners and to the public land survey monument are as depicted on the map.

ELM AN STATE OFFICE

2018 JAN 11 P 2: 32

PHOENIX, ARIZONA

AMC448695

AMC44869

When Recorded return to:
Golden Keys Exploration LLC
P.O. Box 1243
Cottonwood, Arizona, 86326



OFFICIAL RECORDS OF MOHAVE COUNTY KRISTI BLAIR COUNTY RECORDER

01/08/2018 11:08 AM Fee: \$10.00

PAGE: 1 of 2

			·	
LOCATION NOT	TICE FOR LODE MINING CLAIM	•		
□ Amendment	BLM Serial #			

NOTICE IS HEREBY GIVEN that the **GK 150** lode mining claim has been located by **Golden Keys Exploration LLC**, whose current mailing address is

P.O. Box 1243

## Cottonwood, Arizona, 86326

The general course of this claim is **North to South** and it is situated in **Mohave** County, Arizona. This claim is **1500** feet in length and **600** feet in width.

20.66 Total Claim Acreage. This claim runs from the location monument on which this location notice is posted on the centerline of the claim approximately 20 feet in a North direction to the North end line and 1480 feet in a South direction to the South end line. This claim is marked by six monuments one at each corner and one at the center of each end line of the claim.

The location monument on which this notice is posted is situated within Section 31, Township 14N, Range 10W, Gila Salt River Base and Meridian, Arizona and this claim encompasses portions of the following quarter section(s), section(s), Township(s) and Range(s):

NW1/4 Section 06 T13N R10W

SW1/4 Section 31 T14N R10W

Gila Salt River Base and Meridian, Arizona.

The locality of this claim with reference to some natural object or permanent monument and additional information (if any) concerning its locality are as follows: The northeast corner of the claim is 930 feet east and 478 feet north from the surveyed northeast corner of Section 1 T13N R11W Gila Salt River Base and Meridian, Arizona.

The above information is shown on the attached map.

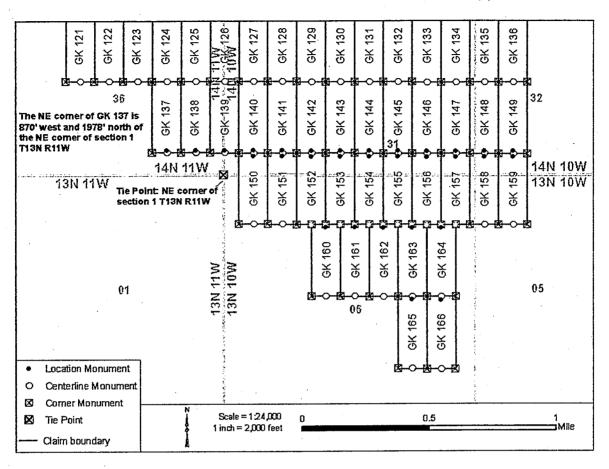
DATED AND POSTED on the ground this 3 day of January 2018.

[] LOCATOR(s) [X] AGENT

Printed Name(s): Stephen McKay

Date: 8 January 2018

PHOENIX, ARIZONA



- 1. The above map depicts the **GK 150** mining claim, which is located in Section(s) **06, 31,** Township(s), **14N, 13N** Range(s) **10W**, Gila and Salt River Base and Meridian, **Mohave** County, Arizona. Total Acreage is **20.66**.
- 2. The type of corner and location monuments used are as follows: 2" X 2" X 60" wooden post
- 3. The distances in feet between claim corners and to the public land survey monument are as depicted on the map.

THE AN A PATENT OF FICE

When Recorded return to: Golden Keys Exploration LLC P.O. Box 1243 Cottonwood, Arizona, 86326



OFFICIAL RECORDS OF MOHAVE COUNTY KRISTI BLAIR, COUNTY RECORDER

01/08/2018 11:08 AM Fee: \$10.00

PAGE: 1 of 2

LOCATION NOT	FICE FOR LODE MINING CLAIM		
□ Amendment	BLM Serial #		

NOTICE IS HEREBY GIVEN that the **GK 151** lode mining claim has been located by **Golden Keys Exploration LLC** whose current mailing address is

P.O. Box 1243

Cottonwood, Arizona, 86326

The general course of this claim is **North to South** and it is situated in **Mohave** County, Arizona. This claim is **1500** feet in length and **600** feet in width.

20.66 Total Claim Acreage. This claim runs from the location monument on which this location notice is posted on the centerline of the claim approximately 20 feet in a North direction to the North end line and 1480 feet in a South direction to the South end line. This claim is marked by six monuments one at each corner and one at the center of each end line of the claim.

The location monument on which this notice is posted is situated within Section 31, Township 14N, Range 10W, Gila Salt River Base and Meridian, Arizona and this claim encompasses portions of the following quarter section(s), section(s), Township(s) and Range(s):

NW1/4 Section 06 T13N R10W SW1/4 Section 31 T14N R10W

Gila Salt River Base and Meridian, Arizona.

The locality of this claim with reference to some natural object or permanent monument and additional information (if any) concerning its locality are as follows: The northeast corner of the claim is 1530 feet east and 478 feet north from the surveyed northeast corner of Section 1 T13N R11W Gila Salt River Base and Meridian, Arizona.

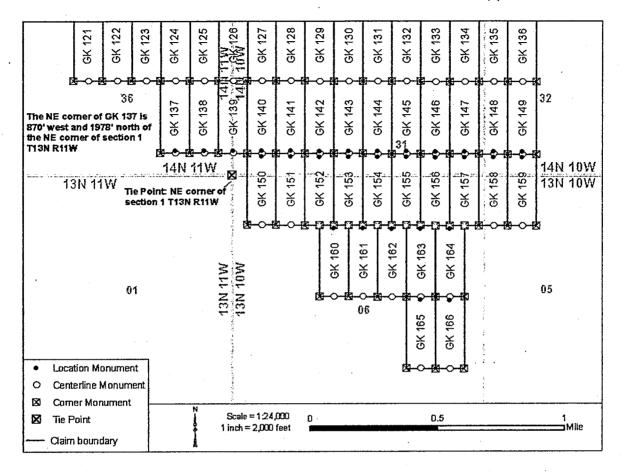
The above information is shown on the attached map.

DATED AND POSTED on the ground this 3 day of January 2018.

[] LOCATOR(s) [X] AGENT

Printed Name(s): Stephen McKay

Date: 8 January 2018



- 1. The above map depicts the **GK 151** mining claim, which is located in Section(s) **06, 31,** Township(s), **14N, 13N** Range(s) **10W,** Gila and Salt River Base and Meridian, **Mohave** County, Arizona. Total Acreage is **20.66**.
- 2. The type of corner and location monuments used are as follows: 2" X 2" X 60" wooden post
- 3. The distances in feet between claim corners and to the public land survey monument are as depicted on the map.

2018 JAN II P 2: 32 PHOENIX, ARIZONA AMC448b97

EE# 2018000925 OFFICIAL RECORDS OF MOHAVE COUNTY KRISTI BLAIR, COUNTY RECORDER 01/08/2018 11:08 AM Fee: \$10.00

PAGE: 1 of 2

When Recorded return to:
Golden Keys Exploration LLC
P.O. Box 1243
Cottonwood, Arizona, 86326

LOCATION	NOTICE	FOR LODE	MINING C	IΔIM
LOCATION	MOHOE	LOV FORE	IAIIIAIIAG C	T-W11A1

□ Amendment BLM Serial #

NOTICE IS HEREBY GIVEN that the GK 152 lode mining claim has been located by Golden Keys Exploration LLC whose current mailing address is

P.O. Box 1243

Cottonwood, Arizona, 86326

The general course of this claim is North to South and it is situated in Mohave County, Arizona. This claim is 1500 feet in length and 600 feet in width.

20.66 Total Claim Acreage. This claim runs from the location monument on which this location notice is posted on the centerline of the claim approximately 20 feet in a North direction to the North end line and 1480 feet in a South direction to the South end line. This claim is marked by six monuments one at each corner and one at the center of each end line of the claim.

The location monument on which this notice is posted is situated within Section 31, Township 14N, Range 10W, Gila Salt River Base and Meridian, Arizona and this claim encompasses portions of the following quarter section(s),. section(s), Township(s) and Range(s):

NW1/4 Section 06 T13N R10W

SW1/4 Section 31 T14N R10W

Gila Salt River Base and Meridian, Arizona.

The locality of this claim with reference to some natural object or permanent monument and additional information (if any) concerning its locality are as follows: The northeast corner of the claim is 2130 feet east and 478 feet north from the surveyed northeast corner of Section 1 T13N R11W Gila Salt River Base and Meridian, Arizona.

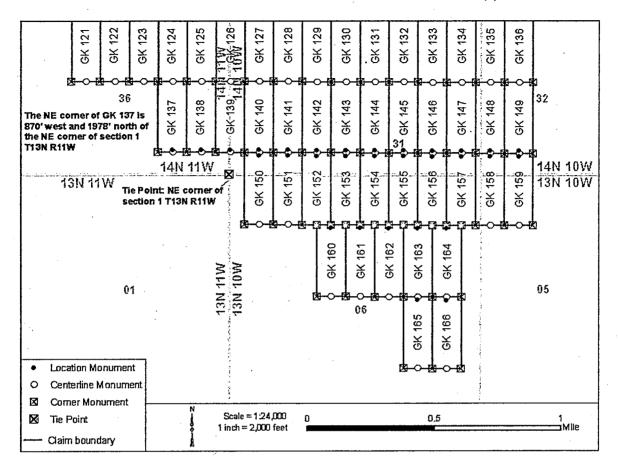
The above information is shown on the attached map.

DATED AND POSTED on the ground this 3 day of January 2018.

[] LOCATOR(s) [X] AGENT

Printed Name(s): Stephen McKay

മ



- 1. The above map depicts the **GK 152** mining claim, which is located in Section(s) **06, 31,** Township(s), **14N, 13N** Range(s) **10W,** Gila and Salt River Base and Meridian, **Mohave** County, Arizona. Total Acreage is **20.66**.
- 2. The type of corner and location monuments used are as follows: 2" X 2" X 60" wooden post
- 3. The distances in feet between claim corners and to the public land survey monument are as depicted on the map.

PHOFNIX ARIZAHA

When Recorded return to:

Golden Keys Exploration LLC

P.O. Box 1243



OFFICIAL RECORDS
OF MOHAVE COUNTY
KRISTI BLAIR,
COUNTY RECORDER

01/08/2018 11:08 AM Fee: \$10.00

PAGE: 1 of 2

LOCATION I	NOTICE	EOP	IODE	MINING	CI	AIRA
LUCATION	NUTICE	FUR	LUDE	MINING	ᄔ	AIM

□ Amendment BLM Serial #_____

NOTICE IS HEREBY GIVEN that the **GK 153** lode mining claim has been located by **Golden Keys Exploration LLC** whose current mailing address is

P.O. Box 1243

Cottonwood, Arizona, 86326

Cottonwood, Arizona, 86326

The general course of this claim is **North to South** and it is situated in **Mohave** County, Arizona. This claim is **1500** feet in length and **600** feet in width.

20.66 Total Claim Acreage. This claim runs from the location monument on which this location notice is posted on the centerline of the claim approximately 20 feet in a North direction to the North end line and 1480 feet in a South direction to the South end line. This claim is marked by six monuments one at each corner and one at the center of each end line of the claim.

The location monument on which this notice is posted is situated within Section 31, Township 14N, Range 10W, Gila Salt River Base and Meridian, Arizona and this claim encompasses portions of the following quarter section(s), section(s), Township(s) and Range(s):

NE1/4 Section 06 T13N R10W

NW1/4 Section 06 T13N R10W

SE1/4 Section 31 T14N R10W

SW1/4 Section 31 T14N R10W

Gila Salt River Base and Meridian, Arizona.

The locality of this claim with reference to some natural object or permanent monument and additional information (if any) concerning its locality are as follows: The northeast corner of the claim is 2730 feet east and 478 feet north from the surveyed northeast corner of Section 1 T13N R11W Gila Salt River Base and Meridian, Arizona.

The above information is shown on the attached map.

DATED AND POSTED on the ground this 3 day of January 2018.

[] LOCATOR(s) [X] AGENT

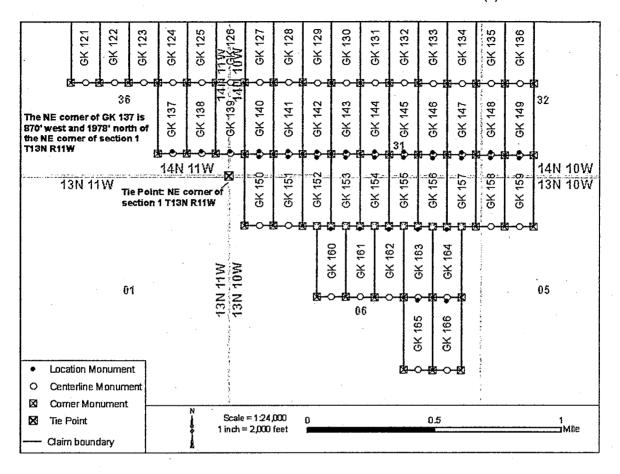
Printed Name(s): Stephen McKay

Signature: Date: 8 January 201

PHOENIX, ARIZONA

BUM AN STATE OFFICE

AMC448645



- 1. The above map depicts the GK 153 mining claim, which is located in Section(s) 06, 31, Township(s), 14N, 13N Range(s) 10W, Gila and Salt River Base and Meridian, Mohave County, Arizona. Total Acreage is 20.66.
- 2. The type of corner and location monuments used are as follows: 2" X 2" X 60" wooden post
- 3. The distances in feet between claim corners and to the public land survey monument are as depicted on the map.

PHOENIX, ARIZONA

18 h h O H V

σ

_0 ک

A M C 4 4 8 7 C

When Recorded return to: Golden Keys Exploration LLC P.O. Box 1243 Cottonwood, Arizona, 86326



OFFICIAL RECORDS OF MOHAVE COUNTY KRISTI BLAIR, COUNTY RECORDER

01/08/2018 11:08 AM Fee: \$10.00

PAGE: 1 of 2

	·	 	
LOCATION NOT	TICE FOR LODE MINING CLAIM		
□ Amendment	BLM Serial #		

NOTICE IS HEREBY GIVEN that the **GK 154** lode mining claim has been located by **Golden Keys Exploration LLC** whose current mailing address is

P.O. Box 1243

Cottonwood, Arizona, 86326

The general course of this claim is **North to South** and it is situated in **Mohave** County, Arizona. This claim is **1500** feet in length and **600** feet in width.

20.66 Total Claim Acreage. This claim runs from the location monument on which this location notice is posted on the centerline of the claim approximately 20 feet in a North direction to the North end line and 1480 feet in a South direction to the South end line. This claim is marked by six monuments one at each corner and one at the center of each end line of the claim.

The location monument on which this notice is posted is situated within Section 31, Township 14N, Range 10W, Gila Salt River Base and Meridian, Arizona and this claim encompasses portions of the following quarter section(s), section(s), Township(s) and Range(s):

NE1/4 Section 06 T13N R10W

SE1/4 Section 31 T14N R10W

Gila Salt River Base and Meridian, Arizona.

The locality of this claim with reference to some natural object or permanent monument and additional information (if any) concerning its locality are as follows: The northeast corner of the claim is 3330 feet east and 478 feet north from the surveyed northeast corner of Section 1 T13N R11W Gila Salt River Base and Meridian, Arizona.

The above information is shown on the attached map.

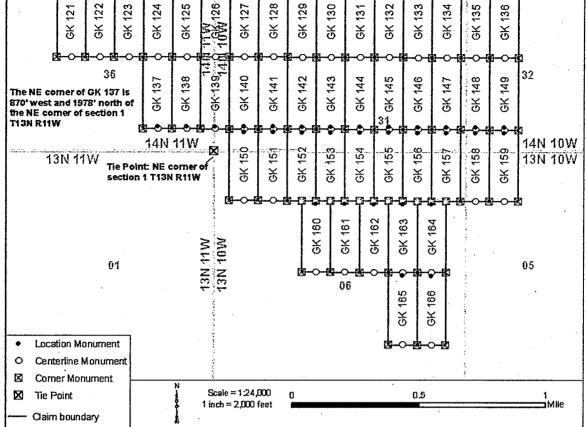
DATED AND POSTED on the ground this 3 day of January 2018.

[] LOCATOR(s) [X] AGENT

Printed Name(s): Stephen McKay

Date: 8 January 2018

Lode (X)



- 1. The above map depicts the GK 154 mining claim, which is located in Section(s) 06, 31, Township(s), 14N, 13N Range(s) 10W, Gila and Salt River Base and Meridian, Mohave County, Arizona. Total Acreage is 20.66.
- 2. The type of corner and location monuments used are as follows: 2" X 2" X 60" wooden post
- 3. The distances in feet between claim corners and to the public land survey monument are as depicted on the map.

PHOENIX, ARIZONA

7.7

 $\bigcirc$ = =

 $\odot$ 

AMC44870

When Recorded return to: Golden Keys Exploration LLC P.O. Box 1243 Cottonwood, Arizona, 86326



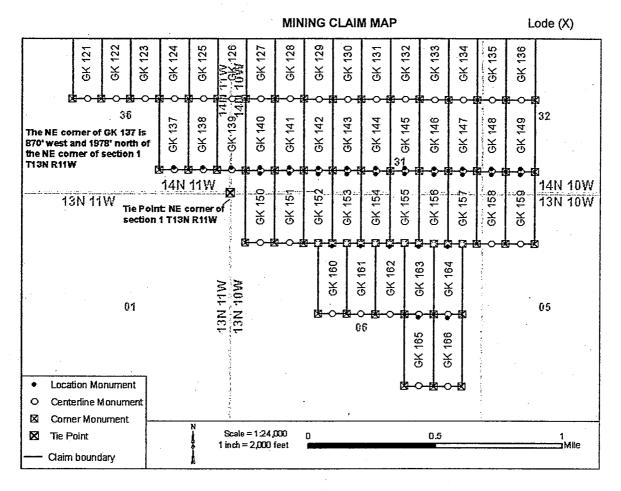
OFFICIAL RECORDS OF MOHAVE COUNTY KRISTI BLAIR, COUNTY RECORDER



01/08/2018 11:08 AM Fee: \$10.00

PAGE: 1 of 2

	WINING CLAIM					
Amendment BLM Serial #						
NOTICE IS HEREBY GIVEN that t	he <b>GK 155</b> lode mir	ning claim has be	en located by	Golden Key	s Explo	ration LL
whose current mailing address is						
P.O. Box 1243					•	
Cottonwood, Arizona, 86326				•		
The general course of this claim is	North to South an	d it is situated in I	Mohave Cour	nty, Arizona.	This clair	m is <b>1500</b>
eet in length and 600 feet in width	•					
20.66 Total Claim Acreage. This cl	aim runs from the ic	cation monumen	t on which this	s location not	tice is po	sted on th
centerline of the claim approximate	ely 20 feet in a Nort	h direction to the	North end line	e and <b>1480</b> fe	eet in a S	South
direction to the South end line. Thi	is claim is marked b	y six monuments	one at each	corner and or	ne at the	center of
each end line of the claim.						
The location monument on which t	his notice is posted	is situated within	Section 31, T	ownship 14N	l, Range	10W, Gila
Salt River Base and Meridian, Arizo	ona and this claim e	ncompasses por	tions of the fo	llowing quarte	er sectio	n(s),
ection(s), Township(s) and Range	e(s):					
NE1/4 Section 06 T13N R10W						
SE1/4 Section 31 T14N R10W						
		•				
	•				*	
Gila Salt River Base and Meridian,	Arizona.					
The locality of this claim with refere	ence to some natura	ıl object or perma	nent monume	ent and additi	onal info	rmation (if
any) concerning its locality are as f	ollows: The northe	ast corner of the	claim is 393	0 feet east a	nd 478 f	leet north
rom the surveyed northeast cor	ner of Section 1 T	I3N R11W Gila S	alt River Bas	se and Merid	lian, Ariz	zona.
				H	<b>3</b>	
The above information is shown or	the attached map.	•		Ħ	Ç.	
		,		<del>=</del>	- ==	∞ <u>M</u>
DATED AND POSTED on the grou	ınd this <u>3</u> day o	of January 2018.		HOENIX, ARIZONA	, —	
				الثقات		· ri ===
] LOCATOR(s) [X] AGENT				$\approx$	ש	·· [ ]



- 1. The above map depicts the **GK 155** mining claim, which is located in Section(s) **06, 31,** Township(s), **14N, 13N** Range(s) **10W**, Gila and Salt River Base and Meridian, **Mohave** County, Arizona. Total Acreage is **20.66**.
- 2. The type of corner and location monuments used are as follows: 2" X 2" X 60" wooden post
- 3. The distances in feet between claim corners and to the public land survey monument are as depicted on the map.

2018 JAN II P 2: 33 PHOENIX, ARIZONA RECEIVED STATE STRICE

FEE# 2018000929

OFFICIAL RECORDS
OF MOHAVE COUNTY
KRISTI BLAIR,
COUNTY RECORDER

01/08/2018 11:08 AM Fee: \$10.00

PAGE: 1 of 2

Golden Keys Exploration LLC
P.O. Box 1243
Cottonwood, Arizona, 86326

When Recorded return to:

□ Amendment	BLM Serial #

LOCATION NOTICE FOR LODE MINING CLAIM

NOTICE IS HEREBY GIVEN that the **GK 156** lode mining claim has been located by **Golden Keys Exploration LLC** whose current mailing address is

P.O. Box 1243

Cottonwood, Arizona, 86326

The general course of this claim is **North to South** and it is situated in **Mohave** County, Arizona. This claim is **1500** feet in length and **600** feet in width.

20.66 Total Claim Acreage. This claim runs from the location monument on which this location notice is posted on the centerline of the claim approximately 20 feet in a North direction to the North end line and 1480 feet in a South direction to the South end line. This claim is marked by six monuments one at each corner and one at the center of each end line of the claim.

The location monument on which this notice is posted is situated within Section 31, Township 14N, Range 10W, Gila Salt River Base and Meridian, Arizona and this claim encompasses portions of the following quarter section(s), section(s), Township(s) and Range(s):

NE1/4 Section 06 T13N R10W

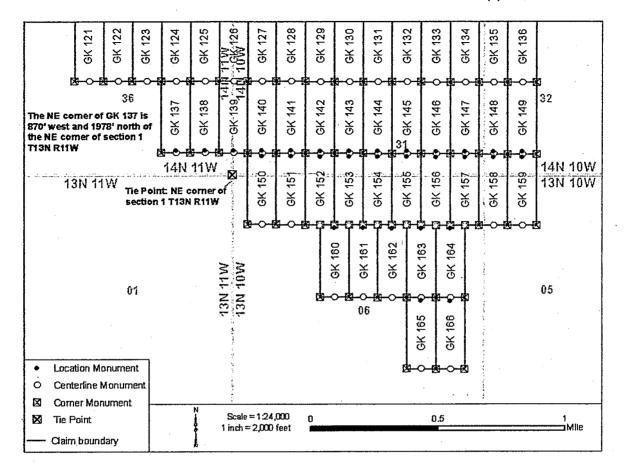
SE1/4 Section 31 T14N R10W

Gila Salt River Base and Meridian, Arizona.

The locality of this claim with reference to some natural object or permanent monument and additional information (if any) concerning its locality are as follows: The northeast corner of the claim is 4530 feet east and 478 feet north from the surveyed northeast corner of Section 1 T13N R11W Gila Salt River Base and Meridian, Arizona.

The above information is shown on the attached map.	2018	
		ŽZ
DATED AND POSTED on the ground this 3 day of January 2018.		(A)
[] LOCATOR(s) [X] AGENT		
Printed Name(s): Stephen McKay	U	- 10 C
	13	
Signature: Date: 8 January 2018	· ·	<u> </u>

5.7



- 1. The above map depicts the **GK 156** mining claim, which is located in Section(s) **06, 31,** Township(s), **14N, 13N** Range(s) **10W**, Gila and Salt River Base and Meridian, **Mohave** County, Arizona. Total Acreage is **20.66**.
- 2. The type of corner and location monuments used are as follows: 2" X 2" X 60" wooden post
- 3. The distances in feet between claim corners and to the public land survey monument are as depicted on the map.

AMC448702

2018 JAN 11 P 2:33

When Recorded return to: Golden Keys Exploration LLC Cottonwood, Arizona, 86326



OFFICIAL RECORDS MOHAVE COUNTY STI BLATE COUNTY RECORDER

01/08/2018 11:08 AM Fee: \$10.00

PAGE: 1 of 2

LOCATION NOTICE FOR LODE MINING CLAIM
---------------------------------------

□ Amendment BLM Serial #

NOTICE IS HEREBY GIVEN that the GK 157 lode mining claim has been located by Golden Keys Exploration LLC whose current mailing address is

P.O. Box 1243

P.O. Box 1243

Cottonwood, Arizona, 86326

The general course of this claim is North to South and it is situated in Mohave County, Arizona. This claim is 1500 feet in length and 600 feet in width.

20.66 Total Claim Acreage. This claim runs from the location monument on which this location notice is posted on the centerline of the claim approximately 20 feet in a North direction to the North end line and 1480 feet in a South direction to the South end line. This claim is marked by six monuments one at each corner and one at the center of each end line of the claim.

The location monument on which this notice is posted is situated within Section 31, Township 14N, Range 10W, Gila Salt River Base and Meridian, Arizona and this claim encompasses portions of the following quarter section(s), section(s), Township(s) and Range(s):

NE1/4 Section 06 T13N R10W

SE1/4 Section 31 T14N R10W

Gila Salt River Base and Meridian, Arizona.

The locality of this claim with reference to some natural object or permanent monument and additional information (if any) concerning its locality are as follows: The northeast corner of the claim is 5130 feet east and 478 feet north from the surveyed northeast corner of Section 1 T13N R11W Gila Salt River Base and Meridian, Arizona.

The above information is shown on the attached map.

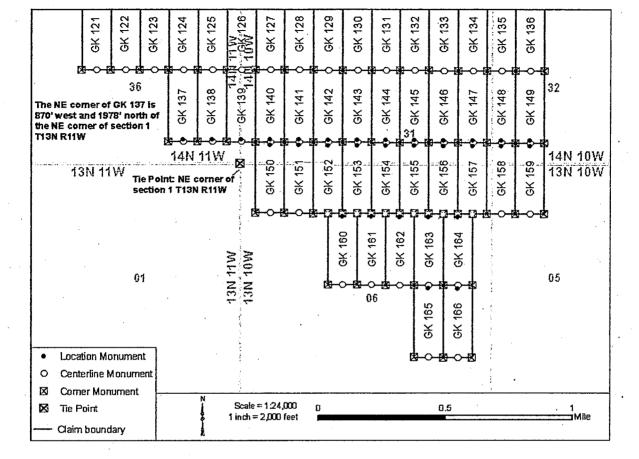
DATED AND POSTED on the ground this day of January 2018.

[] LOCATOR(s) [X] AGENT

Printed Name(s): Stephen McKav

January 2018

12  $\bigcirc$ ထ



- 1. The above map depicts the **GK 157** mining claim, which is located in Section(s) **06, 31,** Township(s), **14N, 13N** Range(s) **10W,** Gila and Salt River Base and Meridian, **Mohave** County, Arizona. Total Acreage is **20.66**.
- 2. The type of corner and location monuments used are as follows: 2" X 2" X 60" wooden post
- 3. The distances in feet between claim corners and to the public land survey monument are as depicted on the map.

PHOENIX, ARIZONA

AMCUU8 10

When Recorded return to: Golden Keys Exploration LLC P.O. Box 1243 Cottonwood, Arizona, 86326



OFFICIAL RECORDS OF MOHAVE COUNTY KRISTI BLAIR, COUNTY RECORDER

12.1

01/08/2018 11:08 AM Fee: \$10.00

PAGE: 1 of 2

LOCATION NOTICE FOR LODE MINING CLAIM
□ Amendment BLM Serial #
NOTICE IS HEREBY GIVEN that the GK 158 lode mining claim has been located by Golden Keys Exploration LLC
whose current mailing address is
P.O. Box 1243
Cottonwood, Arizona, 86326
The general course of this claim is North to South and it is situated in Mohave County, Arizona. This claim is 1500
feet in length and 600 feet in width.

20.66 Total Claim Acreage. This claim runs from the location monument on which this location notice is posted on the centerline of the claim approximately 20 feet in a North direction to the North end line and 1480 feet in a South direction to the South end line. This claim is marked by six monuments one at each corner and one at the center of each end line of the claim.

The location monument on which this notice is posted is situated within Section 32, Township 14N, Range 10W, Gila Salt River Base and Meridian, Arizona and this claim encompasses portions of the following quarter section(s), section(s), Township(s) and Range(s):

NE1/4 Section 06 T13N R10W

NW1/4 Section 05 T13N R10W

SE1/4 Section 31 T14N R10W

SW1/4 Section 32 T14N R10W

Gila Salt River Base and Meridian, Arizona.

The locality of this claim with reference to some natural object or permanent monument and additional information (if any) concerning its locality are as follows: The northeast corner of the claim is 5730 feet east and 478 feet north from the surveyed northeast corner of Section 1 T13N R11W Gila Salt River Base and Meridian Arizona.

The above information is shown on the attached map.

DATED AND POSTED on the ground this 3 day of January 20

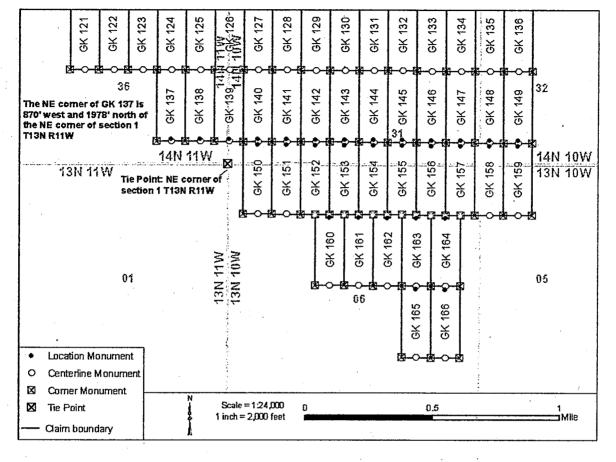
[]LOCATOR(s) [X] AGENT

Printed Name(s): Stephen McKay

Signature: Stylin M Date: 8 January 2018

OENIX, ARIZONA

WAZ STYPE GEVENEDER



- 1. The above map depicts the **GK 158** mining claim, which is located in Section(s) **06**, **05**, **31**, **32**, Township(s), **14N**, **13N** Range(s) **10W**, Gila and Salt River Base and Meridian, **Mohave** County, Arizona. Total Acreage is **20.66**.
- 2. The type of corner and location monuments used are as follows: 2" X 2" X 60" wooden post
- 3. The distances in feet between claim corners and to the public land survey monument are as depicted on the map.

BLM AZ STATE DEFICE

2018 JAN 11 P 2: 34

PHOENIX, ARIZONA

AMC448704

When Recorded return to:
Golden Keys Exploration LLC
P.O. Box 1243
Cottonwood, Arizona, 86326



OFFICIAL RECORDS OF MOHAVE COUNTY KRISTI BLAIR, COUNTY RECORDER

01/08/2018 11:08 AM Fee: \$10.00

PAGE: 1 of 2

LOCATION NOT	TICE FOR LODE MINING CLAIM	. *	
□ Amendment	BLM Serial #		

NOTICE IS HEREBY GIVEN that the **GK 159** lode mining claim has been located by **Golden Keys Exploration LLC** whose current mailing address is

P.O. Box 1243

Cottonwood, Arizona, 86326

The general course of this claim is **North to South** and it is situated in **Mohave** County, Arizona. This claim is **1500** feet in length and **600** feet in width.

20.66 Total Claim Acreage. This claim runs from the location monument on which this location notice is posted on the centerline of the claim approximately 20 feet in a North direction to the North end line and 1480 feet in a South direction to the South end line. This claim is marked by six monuments one at each corner and one at the center of each end line of the claim.

The location monument on which this notice is posted is situated within Section 32, Township 14N, Range 10W, Gila Salt River Base and Meridian, Arizona and this claim encompasses portions of the following quarter section(s), section(s), Township(s) and Range(s):

NW1/4 Section 05 T13N R10W SW1/4 Section 32 T14N R10W

Gila Salt River Base and Meridian, Arizona.

The locality of this claim with reference to some natural object or permanent monument and additional information (if any) concerning its locality are as follows: The northeast corner of the claim is 6330 feet east and 478 feet north from the surveyed northeast corner of Section 1 T13N R11W Gila Salt River Base and Meridian, Arizona.

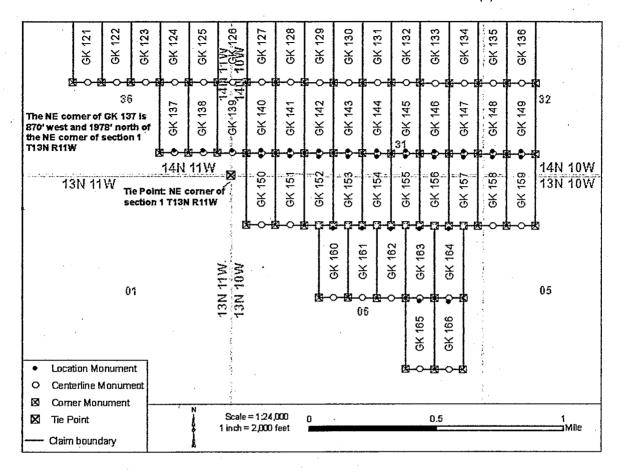
The above information is shown on the attached map.

DATED AND POSTED on the ground this 3 day of January 2018.

[] LOCATOR(s) [X] AGENT

Printed Name(s): Stephen McKay

Date: 8 January 2018



- 1. The above map depicts the **GK 159** mining claim, which is located in Section(s) **05, 32,** Township(s), **14N, 13N** Range(s) **10W,** Gila and Salt River Base and Meridian, **Mohave** County, Arizona. Total Acreage is **20.66**.
- 2. The type of corner and location monuments used are as follows: 2" X 2" X 60" wooden post
- 3. The distances in feet between claim corners and to the public land survey monument are as depicted on the map.

PHOENIX, ARIZONA

AMC448705

2

AMC448706

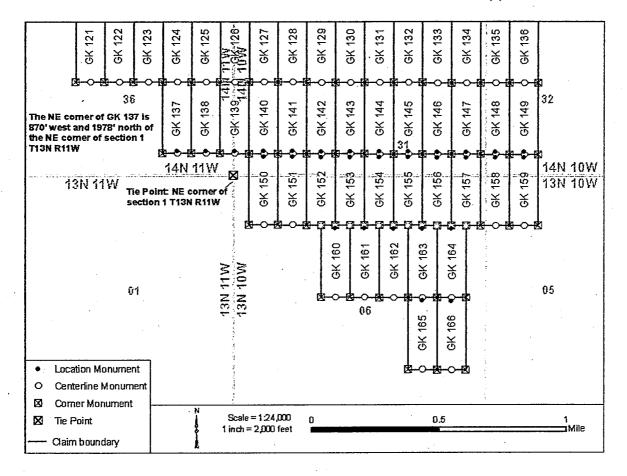
When Recorded return to: Golden Keys Exploration LLC P.O. Box 1243 Cottonwood, Arizona, 86326 FEE# 2018000933

OFFICIAL RECORDS OF MOHAVE COUNTY KRISTI BLAIR, COUNTY RECORDER

01/08/2018 11:08 AM Fee: \$10.00

PAGE: 1 of 2

LOCATION NOTICE FOR LODE MINING CLAIM			
□ Amendment BLM Serial #			•
NOTICE IS HEREBY GIVEN that the <b>GK 160</b> lode mining claim has been located by <b>G</b>	olden Kev	e Evole	oration I I C
whose current mailing address is	olucii itey	3 Expid	Mation LLO
P.O. Box 1243			
Cottonwood, Arizona, 86326			,
The general course of this claim is North to South and it is situated in Mohave County	Arizona	This cla	im is 1500
feet in length and 600 feet in width.	, , , , , , , , , , , , , , , , , , , ,	TTIIO OIG	
20.66 Total Claim Acreage. This claim runs from the location monument on which this le	ocation not	lice is n	osted on the
centerline of the claim approximately 20 feet in a North direction to the North end line a		•	
direction to the South end line. This claim is marked by six monuments one at each col			
each end line of the claim.		io at tire	, 0011101 01
The location monument on which this notice is posted is situated within Section 6, Town	nship 13N.	Range	10W. Gila
Salt River Base and Meridian, Arizona and this claim encompasses portions of the follow	•	_	
section(s), Township(s) and Range(s):	g daar		
NW1/4 Section 06 T13N R10W			÷
Gila Salt River Base and Meridian, Arizona.			
The locality of this claim with reference to some natural object or permanent monument	and additi	onal info	ormation (if
any) concerning its locality are as follows: The northeast corner of the claim is 2430 f	ieet east a	nd 102	2 feet
south from the surveyed northeast corner of Section 1 T13N R11W Gila Salt River	Base and	l Meridi	an,
Arizona.			
	٠ ـ ت	20	
The above information is shown on the attached map.	90	<u> </u>	Tra-
	Ξ	M	
DATED AND POSTED on the ground this <u>3</u> day of <b>January 2018</b> .	. <u>×</u>		- <u>48</u>
[]LOCATOR(s) [X] AGENT	A	773	37.
Printed Name(s): Stephen McKay	HOENIX, ARIZON	\ \ \ \ \ \ \ \ \ \ \ \ \ \ \ \ \ \ \	go
Il I suil	Ĭ.	. (*)	<u> </u>
Signature: Attack M K Date: 8 January 2018		$\simeq$	5.2



- The above map depicts the GK 160 mining claim, which is located in Section(s) 06, Township(s), 13N Range(s)
   Gila and Salt River Base and Meridian, Mohave County, Arizona. Total Acreage is 20.66.
- 2. The type of corner and location monuments used are as follows: 2" X 2" X 60" wooden post
- 3. The distances in feet between claim corners and to the public land survey monument are as depicted on the map.

2010 JAN 11 P 2: 34
PHOENIX, ARIZONA

2

AMC4487

When Recorded return to:
Golden Keys Exploration LLC
P.O. Box 1243
Cottonwood, Arizona, 86326



OFFICIAL RECORDS OF MOHAVE COUNTY KRISTI BLAIR, COUNTY RECORDER

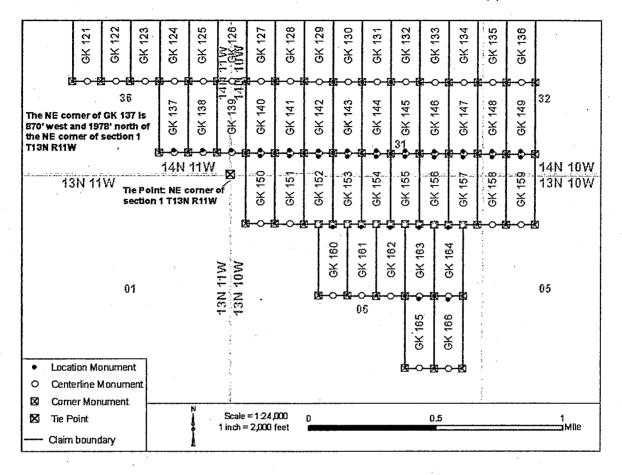
ST NU TO

01/08/2018 11:08 AM Fee: \$10.00

PAGE: 1 of 2

LOCATION NOTICE FOR LODE MINING CLAIM	· · · · · · · · · · · · · · · · · · ·
□ Amendment BLM Serial #	
NOTICE IS HEREBY GIVEN that the GK 161 lode mining claim has been located by	v Golden Kevs Exploration LL
whose current mailing address is	· · · · · · · · · · · · · · · · · · ·
P.O. Box 1243	· · · · · · · · · · · · · · · · · · ·
Cottonwood, Arizona, 86326	•
The general course of this claim is North to South and it is situated in Mohave Cou	nty, Arizona. This claim is <b>1500</b>
feet in length and 600 feet in width.	•
20.66 Total Claim Acreage. This claim runs from the location monument on which the	
centerline of the claim approximately 20 feet in a North direction to the North end lin	
direction to the <b>South</b> end line. This claim is marked by six monuments one at each each end line of the claim.	corner and one at the center of
The location monument on which this notice is posted is situated within Section 6, To	washin 13N Pango 10M Cilo
Salt River Base and Meridian, Arizona and this claim encompasses portions of the fo	
section(s), Township(s) and Range(s):	nowing quarter section(s),
NE1/4 Section 06 T13N R10W	
NW1/4 Section 06 T13N R10W	
Gila Salt River Base and Meridian, Arizona.	$\cdot$
The locality of this claim with reference to some natural object or permanent monume	ent and additional information (if
any) concerning its locality are as follows: The northeast corner of the claim is 303	· · · · · · · · · · · · · · · · · · ·
south from the surveyed northeast corner of Section 1 T13N R11W Gila Salt Riv	·
Arizona.	
	표 <b>표</b> 중
The above information is shown on the attached map.	RECEIVED MAZ STATE DEFIC III JAN I I P 2: 3 HOENIX. ARIZONA
4	
DATED AND POSTED on the ground this day of January 2018.	ARI U
[] LOCATOR(s) [X] AGENT	D OF
Printed Name(s): Stephen McKay	FFIC 2: 3 0NA
	<b>三</b> 二

__ Date: <u>\$____</u> January 2018



- 1. The above map depicts the **GK 161** mining claim, which is located in Section(s) **06**, Township(s), **13N** Range(s) **10W**, Gila and Salt River Base and Meridian, **Mohave** County, Arizona. Total Acreage is **20.66**.
- 2. The type of comer and location monuments used are as follows: 2" X 2" X 60" wooden post
- 3. The distances in feet between claim corners and to the public land survey monument are as depicted on the map.

AMCUU8707

P 150  $\bigcirc$ ___  $\infty$  $\infty$ 

When Recorded return to: Golden Keys Exploration LLC P.O. Box 1243 Cottonwood, Arizona, 86326

whose current mailing address is

□ Amendment

P.O. Box 1243

LOCATION NOTICE FOR LODE MINING CLAIM BLM Serial #_



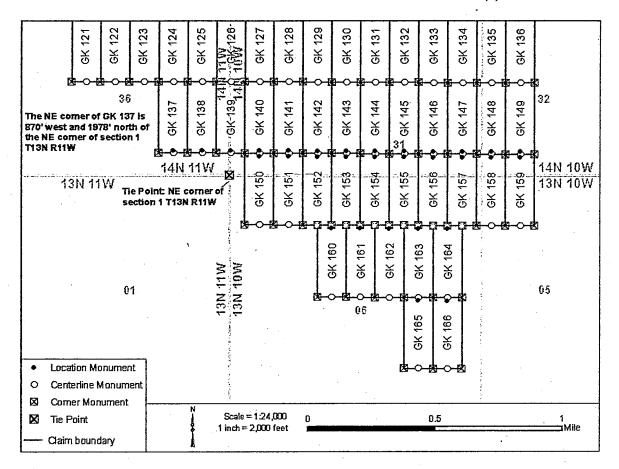
OFFICIAL RECORDS OF MOHAVE COUNTY KRISTI BLAIR, COUNTY RECORDER

\$10.00 01/08/2018 11:08 AM Fee:

PAGE: 1 of 2

Cottonwood, Arizona, 86326			
The general course of this claim is North to South and it is situated in Mohave County,	Arizona. Th	is claim	is <b>1500</b>
feet in length and 600 feet in width.			
20.66 Total Claim Acreage. This claim runs from the location monument on which this location	cation notice	e is pos	ted on the
centerline of the claim approximately 20 feet in a North direction to the North end line ar	nd 1480 feet	in a Sc	outh
direction to the South end line. This claim is marked by six monuments one at each corr	er and one	at the c	enter of
each end line of the claim.			
The location monument on which this notice is posted is situated within Section 6, Towns	ship <b>13N</b> , Ra	ange 10	W, Gila
Salt River Base and Meridian, Arizona and this claim encompasses portions of the follow	ing quarter	section	(s),
section(s), Township(s) and Range(s):			
NE1/4 Section 06 T13N R10W			
Gila Salt River Base and Meridian, Arizona.			
The locality of this claim with reference to some natural object or permanent monument a	and addition	al inforr	nation (if
any) concerning its locality are as follows: The northeast corner of the claim is 3630 fe	et east and	i 1022 f	eet
south from the surveyed northeast corner of Section 1 T13N R11W Gila Salt River	Base and M	leridiar	١,
Arizona.			F-4-4
	70	201	For
The above information is shown on the attached map.	PHOENIX, ARIZONA	ھ	Tipe
		JAN	場置
DATED AND POSTED on the ground this 3 day of <b>January 2018</b> .			
[] LOCATOR(s) [X] AGENT	<del>2</del>	<b>י</b>	HA
Printed Name(s): Stephen McKay	Z0		<u> </u>
		E (2)	THE COLUMN
Signature: Style M la Date: 8 January 2018		34	ोर्न

NOTICE IS HEREBY GIVEN that the GK 162 lode mining claim has been located by Golden Keys Exploration LLC



- The above map depicts the GK 162 mining claim, which is located in Section(s) 06, Township(s), 13N Range(s)
   Gila and Salt River Base and Meridian, Mohave County, Arizona. Total Acreage is 20.66.
- 2. The type of comer and location monuments used are as follows: 2" X 2" X 60" wooden post
- 3. The distances in feet between claim corners and to the public land survey monument are as depicted on the map.

2010 JAN 11 P 2: 34

AHC448709

When Recorded return to: Golden Keys Exploration LLC P.O. Box 1243 Cottonwood, Arizona, 86326



OFFICIAL RECORDS OF MOHAVE COUNTY KRISTI BLAIR, COUNTY RECORDER

01/08/2018 11:08 AM Fee: \$10.00

PAGE: 1 of 2

LOCATION NOT	CE FOR LODE MINING CLAIM		
□ Amendment	BLM Serial #		

NOTICE IS HEREBY GIVEN that the **GK 163** lode mining claim has been located by **Golden Keys Exploration LLC** whose current mailing address is

P.O. Box 1243

#### Cottonwood, Arizona, 86326

The general course of this claim is **North to South** and it is situated in **Mohave** County, Arizona. This claim is **1500** feet in length and **600** feet in width.

20.66 Total Claim Acreage. This claim runs from the location monument on which this location notice is posted on the centerline of the claim approximately 20 feet in a North direction to the North end line and 1480 feet in a South direction to the South end line. This claim is marked by six monuments one at each corner and one at the center of each end line of the claim.

The location monument on which this notice is posted is situated within Section 6, Township 13N, Range 10W, Gila Salt River Base and Meridian, Arizona and this claim encompasses portions of the following quarter section(s), section(s), Township(s) and Range(s):

NE1/4 Section 06 T13N R10W

Gila Salt River Base and Meridian, Arizona.

The locality of this claim with reference to some natural object or permanent monument and additional information (if any) concerning its locality are as follows: The northeast corner of the claim is 4230 feet east and 1022 feet south from the surveyed northeast corner of Section 1 T13N R11W Gila Salt River Base and Meridian, Arizona.

The above information is shown on the attached map.

DATED AND POSTED on the ground this 3 day of January 2018.

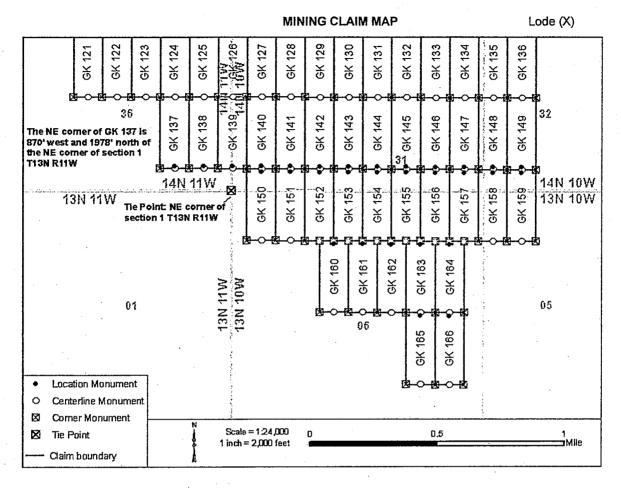
[] LOCATOR(s) [X] AGENT

Printed Name(s): Stephen McKay

Signature: Stalin MK Date: 8 January 201

HOENIX, ARIZONA

BON ALS LY WIR



- 1. The above map depicts the GK 163 mining claim, which is located in Section(s) 06, Township(s), 13N Range(s) 10W, Gila and Salt River Base and Meridian, Mohave County, Arizona. Total Acreage is 20.66.
- 2. The type of corner and location monuments used are as follows: 2" X 2" X 60" wooden post
- 3. The distances in feet between claim corners and to the public land survey monument are as depicted on the map.

BLM AZ STATE OFFICE

2018 JAN | | P 2: 34

2

FEE# 2018000937

OFFICIAL RECORDS OF MOHAVE COUNTY KRISTI BLAIR, COUNTY RECORDER

01/08/2018 11:08 AM Fee: \$10.00

PAGE: 1 of 2

When Recorded return to: Golden Keys Exploration LLC P.O. Box 1243 Cottonwood, Arizona, 86326

□ Amendment BLM Serial #_____

NOTICE IS HEREBY GIVEN that the **GK 164** lode mining claim has been located by **Golden Keys Exploration LLC** whose current mailing address is

P.O. Box 1243

Cottonwood, Arizona, 86326

The general course of this claim is **North to South** and it is situated in **Mohave** County, Arizona. This claim is **1500** feet in length and **600** feet in width.

20.66 Total Claim Acreage. This claim runs from the location monument on which this location notice is posted on the centerline of the claim approximately 20 feet in a North direction to the North end line and 1480 feet in a South direction to the South end line. This claim is marked by six monuments one at each corner and one at the center of each end line of the claim.

The location monument on which this notice is posted is situated within Section 6, Township 13N, Range 10W, Gila Salt River Base and Meridian, Arizona and this claim encompasses portions of the following quarter section(s), section(s), Township(s) and Range(s):

NE1/4 Section 06 T13N R10W

Gila Salt River Base and Meridian, Arizona.

The locality of this claim with reference to some natural object or permanent monument and additional information (if any) concerning its locality are as follows: The northeast corner of the claim is 4830 feet east and 1022 feet south from the surveyed northeast corner of Section 1 T13N R11W Gila Salt River Base and Meridian,

Arizona.

The above information is shown on the attached map.

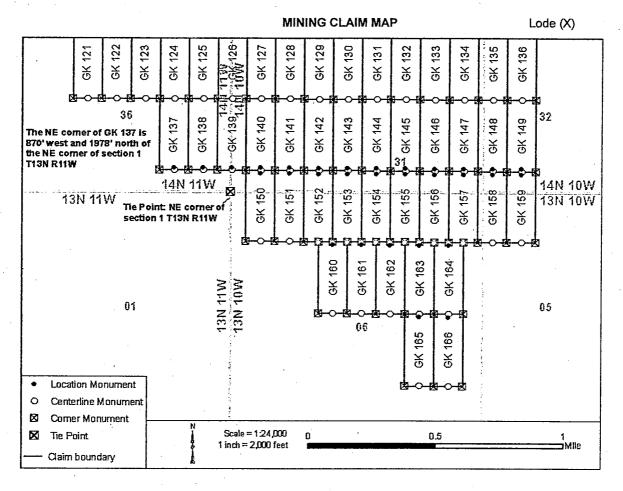
DATED AND POSTED on the ground this 3 day of January 2018.

[] LOCATOR(s) [X] AGENT

Printed Name(s): Stephen McKay

Signature: Date: 8 January 2018

8710



- 1. The above map depicts the **GK 164** mining claim, which is located in Section(s) **06**, Township(s), **13N** Range(s) **10W**, Gila and Salt River Base and Meridian, **Mohave** County, Arizona. Total Acreage is **20.66**.
- 2. The type of corner and location monuments used are as follows: 2" X 2" X 60" wooden post
- 3. The distances in feet between claim corners and to the public land survey monument are as depicted on the map.

BEM AT STATE OFFICE  2018 JAN     P 2: 34		2018 JAN	EM AR
NE OFFICE  A PLZ: 34	~		
P 2: 31	`>		12
2: 34	\ \ \ \ \ \ \ \ \ \ \ \ \ \ \ \ \ \ \		E OF
¥ 2	ريـ	Ü	777
	÷	Ē	南

)

AMC448711

When Recorded return to:
Golden Keys Exploration LLC
P.O. Box 1243
Cottonwood, Arizona, 86326

LOCATION NOTICE FOR LODE MINING CLAIM

FEE# 2018000938

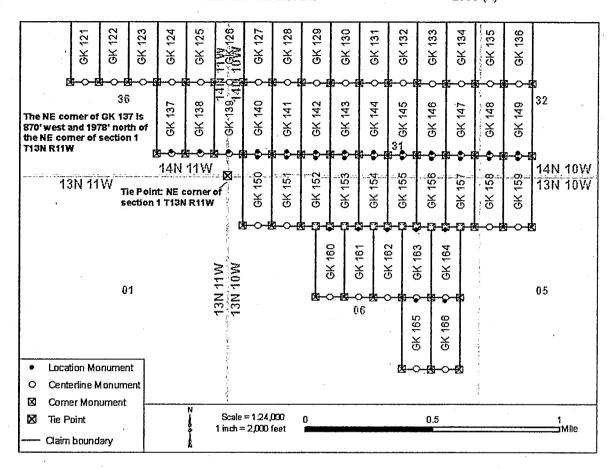
OFFICIAL RECORDS OF MOHAVE COUNTY KRISTI BLAIR, COUNTY RECORDER



01/08/2018 11:08 AM Fee: \$10.00

PAGE: 1 of 2

□ Amendment BLM Serial #			
NOTICE IS HEREBY GIVEN that the GK 165 lode mining claim has been located by Golden	Keys F	Explor	ation LLO
whose current mailing address is	•	•	
P.O. Box 1243		•	
Cottonwood, Arizona, 86326			
The general course of this claim is North to South and it is situated in Mohave County, Arizo	ona. Thi	s claim	is <b>1500</b>
feet in length and 600 feet in width.			
20.66 Total Claim Acreage. This claim runs from the location monument on which this location	n notice	is pos	ted on th
centerline of the claim approximately 20 feet in a North direction to the North end line and 14	<b>180</b> feet	in a S	outh
direction to the South end line. This claim is marked by six monuments one at each corner a	nd one	at the c	enter of
each end line of the claim.			
The location monument on which this notice is posted is situated within Section 6, Township	<b>13N</b> , Ra	inge 10	<b>)W</b> , Gila
Salt River Base and Meridian, Arizona and this claim encompasses portions of the following of	quarter s	section	(s),
section(s), Township(s) and Range(s):			
NE1/4 Section 06 T13N R10W			
SE1/4 Section 06 T13N R10W	•		
Gila Salt River Base and Meridian, Arizona.			•
The locality of this claim with reference to some natural object or permanent monument and a			
any) concerning its locality are as follows: The northeast corner of the claim is 4230 feet e			
south from the surveyed northeast corner of Section 1 T13N R11W Gila Salt River Base	and M	eridia	n,
Arizona.	•		
	ŢΟ	72	<u> </u>
The above information is shown on the attached map.	HOH	8	Z
2 devet become 2010	<b>Z</b>	JAN I	ैं।
DATED AND POSTED on the ground this day of January 2018.	><		33
[] LOCATOR(s) [X] AGENT	<u> </u>		
Printed Name(s): Stephen McKay	17	U	© <b>©</b>
Signature: Date: 8 January 2018	PHOENIX, ARIZONA	Ņ	OFFIC
Signature: Date: 8 January 2018	حشق	3	$\mathbb{G}$



- 1. The above map depicts the **GK 165** mining claim, which is located in Section(s) **06**, Township(s), **13N** Range(s) **10W**, Gila and Salt River Base and Meridian, **Mohave** County, Arizona. Total Acreage is **20.66**.
- 2. The type of corner and location monuments used are as follows: 2" X 2" X 60" wooden post
- 3. The distances in feet between claim corners and to the public land survey monument are as depicted on the map.

2018 JAN 11 P 2: 35

AMC448711

When Recorded return to: Golden Keys Exploration LLC P.O. Box 1243 Cottonwood, Arizona, 86326

□ Amendment

LOCATION NOTICE FOR LODE MINING CLAIM BLM Serial #_

whose current mailing address is



OFFICIAL RECORDS OF MOHAVE COUNTY KRISTI BLAIR, COUNTY RECORDER

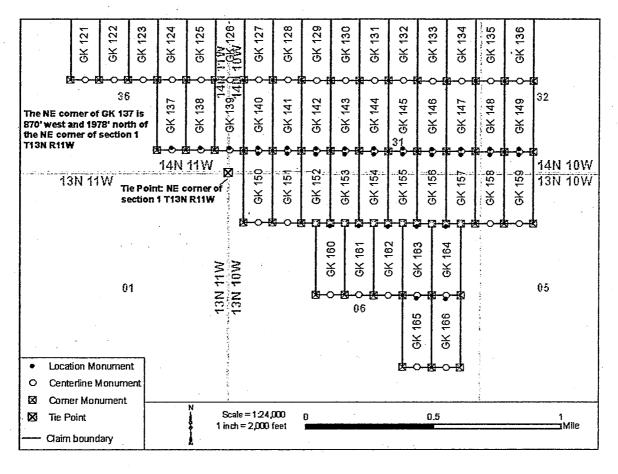


01/08/2018 11:08 AM Fee:

PAGE: 1 of 2

P.O. Box 1243	
Cottonwood, Arizona, 86326	
The general course of this claim is North to South and it is situated in Mohave Count	y, Arizona. This claim is 1500
feet in length and 600 feet in width.	
20.66 Total Claim Acreage. This claim runs from the location monument on which this	location notice is posted on the
centerline of the claim approximately 20 feet in a North direction to the North end line	and 1480 feet in a South
direction to the South end line. This claim is marked by six monuments one at each co	orner and one at the center of
each end line of the claim.	
The location monument on which this notice is posted is situated within Section 6, Tow	vnship 13N, Range 10W, Gila
Salt River Base and Meridian, Arizona and this claim encompasses portions of the followers	owing quarter section(s),
section(s), Township(s) and Range(s):	4
NE1/4 Section 06 T13N R10W	
SE1/4 Section 06 T13N R10W	
Gila Salt River Base and Meridian, Arizona.	
The locality of this claim with reference to some natural object or permanent monumer	•
any) concerning its locality are as follows: The northeast corner of the claim is 4830	
south from the surveyed northeast corner of Section 1 T13N R11W Gila Salt Rive	er Base and Meridian,
Arizona.	F==
The above to force the track of the attacked many	
The above information is shown on the attached map.	
DATED AND POSTED on the ground this 3 day of January 2018.	ALM ARECE
[] LOCATOR(s) [X] AGENT	France
Printed Name(s): Stephen McKay	
Of f	ARIZONA
Signature: Start M. Date: 8 January 2018	- <del> </del>

NOTICE IS HEREBY GIVEN that the GK 166 lode mining claim has been located by Golden Keys Exploration LLC



- 1. The above map depicts the **GK 166** mining claim, which is located in Section(s) **06**, Township(s), **13N** Range(s) **10W**, Gila and Salt River Base and Meridian, **Mohave** County, Arizona. Total Acreage is **20.66**.
- 2. The type of corner and location monuments used are as follows: 2" X 2" X 60" wooden post
- 3. The distances in feet between claim corners and to the public land survey monument are as depicted on the map.

PHOENIX, ARIZONA

# DEPARTMENT OF INTERIOR BUREAU OF LAND MANAGEMENT

RUN DATE: 01/19/2018 Page 1 of 1

Input Parameters for Geographic Report with Land

System Id = CR

Admin State = AZ

Geo State =

**Casetype Begins With** 

Case Disp Txt = AUTHORIZED, CANCELLED, EXPIRED, PENDING, REJECTED, VOID, WITHDRAWN

Mer Twp Rng =

Section =

Mtrs = 14 0130N 0100W 005, 14 0130N 0100W 006, 14 0130N 0100W 999, 14 0140N 0100W 030, 14 0140N 0100W 031, 14 0140N 0100W 032, 14 0140N 0100W 035, 14 0140N 0110W 026, 14 0140N 0110W 027, 14 0140N 0110W 034, 14 0140N 0110W 035, 14 0140N 0110W 036, 14 0140N 0110W 999

Commodity =

Commodity Txt =

Pending Org =

Pend Org Decode = .

**Total Rows Returned:** 

15

RUN TIME: 08:32 AM

Adm State: AZ

UNITED STATES DEPARTMENT OF INTERIOR **BUREAU OF LAND MANAGEMENT** GEOGRAPHIC REPORT WITH LAND Sorted by Serial Number

**RUN DATE:** 

01/19/2018

Page 1 of 2

Act Pend

Serial Number:

AZA 012037

**Total Case Acres:** 

2.231.010

Casetype Case Disp

0100W 14 0130N

Sect

Sur Typ Sur Num Suff

**Subdivision** 

285007

**AUTHORIZED** 

006 **ALIQ** LOTS

SESW.SWSE:

6.7:

Serial Number:

AZA 012037

**Total Case Acres:** 

2.231.010

Casetype

**Case Disp** 

14

14

14

0140N 0110W Sect

Sur Typ Sur Num Suff

Subdivision

**Act Pend** 

285007

**AUTHORIZED** 

027 **ALIQ** 034 035

**ALIQ ALIQ**  SWSW: N2.N2SE:

S2;

Serial Number:

AZA 022796PT

**Total Case Acres:** 

22.131.000

Casetype 221006

**Case Disp** 

**AUTHORIZED** 

0100W 0140N

Sect 031

Sur Typ Sur Num Suff

Subdivision

E2.E2W2: 1-4:

LOTS

ALIQ

032 ALIQ ALL;

Serial Number:

AZA 026411AA

**Total Case Acres:** 

48.710

Casetype

Case Disp

14 0140N 0110W

0100W

Sect

Sur Typ Sur Num Suff

**Subdivision** 

**Act Pend** 

**Act Pend** 

282103

Casetype

**AUTHORIZED** 

034

**ALIQ** 

SWSW;

Serial Number:

AZAR 0035584

**Total Case Acres:** 

0.100

**Case Disp** 

**0130N** 

Sect

Sur Typ Sur Num Suff

Subdivision

**Act Pend** 

285004

**AUTHORIZED** 

**ALIQ** 006 LOTS SESW: 6,7;

RUN TIME: 08:32 AM

Adm State: AZ

UNITED STATES DEPARTMENT OF INTERIOR
BUREAU OF LAND MANAGEMENT
GEOGRAPHIC REPORT WITH LAND
Sorted by Serial Number

RUN DATE:

01/19/2018 Page 2 of 2

Serial Number:

AZAR 0035584

**Total Case Acres:** 

0.100

						-				
<u>Casetype</u>	Case Disp	14	0140N	0110W	<u>Sect</u>	Sur Typ Sur Num	<u>Suff</u>	<b>Subdivision</b>	•	Act Pend

285004

**AUTHORIZED** 

027 ALIQ SWSW;

ACT CHA

034 - ALIQ 035 ALIQ N2NW,SENW,NWNE,S2NE,NESE;

N2SW,SESW,S2SE;

Serial Number:

AZPHX 0086275

**Total Case Acres:** 

431.750

<u>Casetype</u>	Case Disp	14	0140N	0110W	<u>Sect</u>	Sur Typ Sur Num	<u>Suff</u>	<u>Subdivision</u>	Act Pend

SWSW;

282105

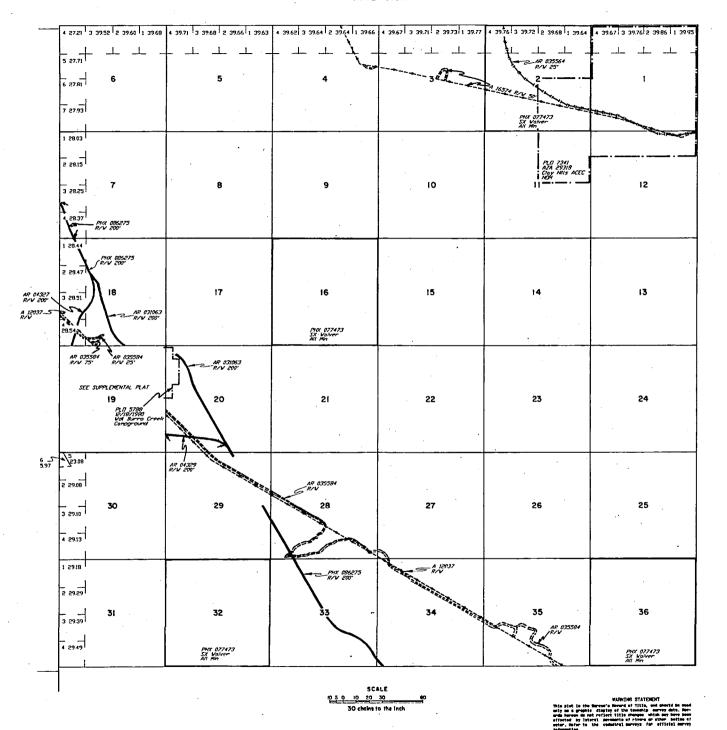
**AUTHORIZED** 

034 ALIQ

## TOWNSHIP 14 NORTH RANGE 11 WEST OF THE GILA AND SALT RIVER MERIDIAN, ARIZONA

MOHAVE COUNTY

STATUS OF PUBLIC DOMAIN LAND AND MINERAL TITLES



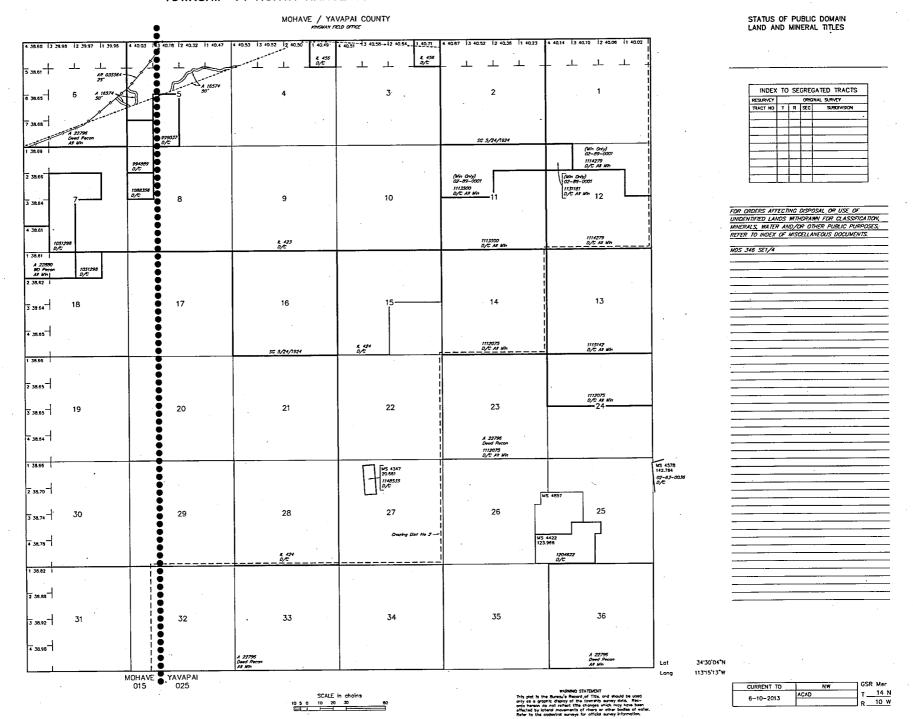
EBURNEY	ORTOTIVAL SURVEY						
RACT NO	Ξ	R	SEC	SUBDIVIDBUS			
	L	⊢	$\vdash$				
	-	<del> </del> -	<del> </del> ⊢⊹				
	_	$\vdash$	$\vdash$				
	H	-	$\vdash$				
	$\vdash$	-	T				
	$\overline{}$	_					

	DRAIN FOR CLASSIFICATION		
MERALS, MATER AND/OR OTHER PUBLIC PURPOSES.			
ER TO INDEX OF MISCEL	LANEOUS DOCUMENTS.		
T MD 2			
AZING DIST NO 2			
-			
· · · · · · · · · · · · · · · · · · ·			
	<del>.</del>		
<u>.</u>			
·····			
<del></del>			

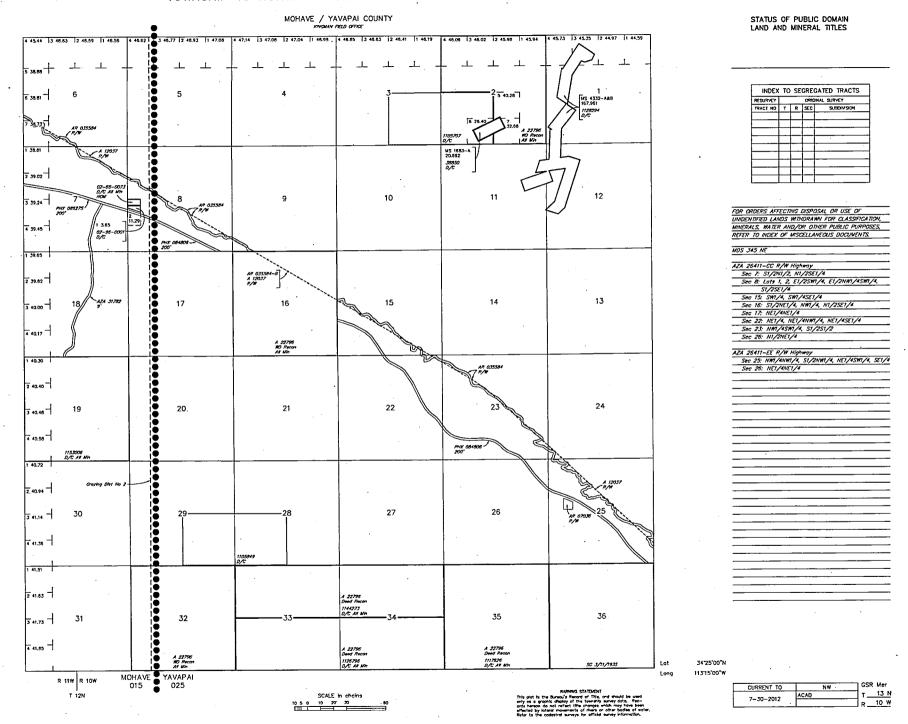
CURRENT TO	BY
9/2/1998	RE
11/2/1998	JB
I	

7. 14 M

### TOWNSHIP 14 NORTH RANGE 10 WEST OF THE GILA AND SALT RIVER MERIDIAN, ARIZONA



#### TOWNSHIP 13 NORTH RANGE 10 WEST OF THE GILA AND SALT RIVER MERIDIAN, ARIZONA



TOWNSHIP 13 & 14 NORTH RANGE 10 & 11 WEST OF THE GILA AND SALT RIVER MERIDIAN, ARIZONA MOHAVE / YAVAPAI COUNTY KINGMAN FIELD OFFICE AMC 448626 - 448712 Remarks column from T 14 N, R 11 W MTP Mineral claims GK 80 thru GK 166 Grazing Dist No 2 CURRENT TO NW 12-21-2018 ACAD 11 10 12 10 11 12 T 14 N R 11 W IL 423 1113500 D/C All Min 15 14 13 17 16 13 Remarks column from T 14 N, R 10 W MTP 4 38.65 MDS 346 SE1/4 1112075 D/C All Min 1115142 D/C All Min CURRENT TO T ____14_N T 14 N R 11 W T 14 N R 10 W 6-10-2013 2 38.65 1112075 D/C All Min 22 23 24 3 38.65 19 20 21 22 23 4 38.54 A 22796 Deed Recon 1112075 D/C All Min Remarks column from T 13 N, R 10 W MTP 1 38.66 MS 4347 20.661 1148535 D/C MDS 345 NE 02-63-0036 AZA 26411-CC R/W Highwoy

Sec 7: S1/ZN1/2, N1/ZSE1/4

Sec 8: Lots 1, 2, E1/25W1/4, E1/2NW1/45W1/4,

S1/ZSE1/4

Sec 15: SW1/4, SW1/45E1/4

Sec 16: S1/ZNE1/4, NW1/4, N1/ZSE1/4

Sec 17: NE1/4NE1/4

Sec 23: NW1/45W1/4, NE1/4SE1/4

Sec 23: NW1/45W1/4, S1/ZS1/2

Sec 26: N1/ZNE1/4 2 38.70 Public Land 27 26 25 29 27 25 30 28 26 Grazing Dist No 2 -- 
 A
 A
 A
 A
 A
 A
 A
 A
 A
 A
 A
 A
 A
 A
 A
 A
 A
 A
 A
 A
 A
 A
 A
 A
 A
 A
 A
 A
 A
 A
 A
 A
 A
 A
 A
 A
 A
 A
 A
 A
 A
 A
 A
 A
 A
 A
 A
 A
 A
 A
 A
 A
 A
 A
 A
 A
 A
 A
 A
 A
 A
 A
 A
 A
 A
 A
 A
 A
 A
 A
 A
 A
 A
 A
 A
 A
 A
 A
 A
 A
 A
 A
 A
 A
 A
 A
 A
 A
 A
 A
 A
 A
 A
 A
 A
 A
 A
 A
 A
 A
 A
 A
 A
 A
 A
 A
 A
 A
 A
 A
 A
 A
 A
 A
 A
 A
 A
 A
 A
 A
 A
 A
 A
 A
 A
 A
 A
 A
 A
 A
 A
 A
 A
 A
 A
 A</t OK 103 OK 103 OK 103 OK 103 OK 103 OK 103 AZA 26411-EE R/W Highway Sec 25: NMT/4NMT/4, S1/2NMT/4, NE1/4SW1/4, SE1/4 Sec 26: NE1/4NE1/4 26.8% OK 13.2 OK 13.2 OK 13.2 OK 13.3 OK 13.3 OK 13.3 OK 13.3 OK 13.3 OK 13.4 OK 13.5 NW GSR me, T 13 N R 10 W CURRENT TO NW 7-30-2012 ACAD 33 34 35 36 Public Land 8 8 8 8 8 8 8 8 4 45.44 3 46.63 12 46.59 11 46.56 4 46.62 5 38.88 8 8 8 8 5 6 6 26.40 MOHAVE YAVAPAI Public Land MS 1683-A 20.662 38850 D/C T 13 N R 10 W 2 39.02 12 11 10 3 39.24



0530 0001 0739 6452

national Use

New Management PHOENIX, ARIZONA 2018 JAN | | | | 2: | 5

1338 E 5875 S So. Ogden. Ut. 84405 From: /Expéditeur:

the usps.gov or

To: /Destinataire:

BLM.
Division of Land, Minerals & Energy
One N. Central Ave, Ste 800
Phoenix, AZ 85004 - 4427

Phoenix, Pavs de destination:

Country of Destination: /Pays de destination:



**EP-14**